CAMBRIDGESHIRE AND PETERBOROUGH STRATEGIC SPATIAL FRAMEWORK (NON STATUTORY)

TOWARDS A SUSTAINABLE GROWTH STRATEGY TO 2050





CAMBRIDGESHIRE AND PETERBOROUGH STRATEGIC SPATIAL FRAMEWORK (NON STATUTORY)

FOREWORD

We are so fortunate to live and work somewhere that is home to successful and distinctive cities, market towns and rural communities. We are surrounded by beautiful natural assets and some of the best agricultural land in the country. Our growth is amongst the fastest in the country, reflecting our economic strengths, the impressive diversity of our jobs and skills base, and the quality of life that attract people here.

But several parts of our area are not thriving, economic opportunities and quality of life there are not what they should be, and it is vital that strategic planning focuses on ensuring that all parts gain a share of our prosperity, with inclusive growth that is spread and rebalanced across our geography. There is clear evidence here on disadvantage that must be addressed both in strategic planning and in better targeted education and skills spend and "soft infrastructure" investment, so all areas enjoy the same opportunities.

The Devolution Deal for Cambridgeshire and Peterborough, which we signed with the Government in March 2017, provides the base for greater sub-regional and local decision making and leadership in how we influence and shape our area's future growth and prosperity, and meet the expectations of our residents.

The publication of Phase One of our Strategic Spatial Framework for Cambridgeshire and Peterborough is an important first milestone in achieving that ambition, meshing with our infrastructure investments. robust Local Plans and the pace of investment and development already well underway. We would like to thank the wide range of partners and stakeholders that have helped to develop this with us over recent months.

It is central to the Combined Authority to work with and through our constituent councils and partner organisations, to address the opportunities and challenges for our area, to build on our strengths, but to use investment and influence to improve the lives of everyone. It is also key in being clear to Government and national agencies what the gaps are that we need their help to fill and how utilities need to make their contribution too.

This Strategic Spatial Framework Phase One defines our immediate priorities for sustainable growth and includes wider actions we are taking and will take to support the sustainable delivery of over 100,000 quality new homes and more than 90,000 additional jobs in Combined Authority plans and Local Plans.

It signposts how our area might grow in the longer term, including how we can take a more inclusive approach by using strategic planning to rebalance and share growth, create housing that people or all income levels and needs can afford, and promote future development in historically disadvantaged areas. It does many other things too, including planning a comprehensively high bar on the quality of future growth and the recognition that the character of our environment and communities are strengths we cherish as part of our ever-changing area.

The Combined Authority will engage with its partners and other stakeholders over coming months to develop the second half of our Strategic Spatial Framework, Phase Two by December 2018. This will set out a longer-term growth strategy to 2050, beyond current Local Plans and be the opportunity for teamwork taking account of the latest evidence on the future, and engage the contributions key partners will make to meet our area's future needs and ambitions, as well as make full use of Government policy and support and future changes to strategic planning and national investment.

We commend this document to you and look forward to working with our partners and stakeholders to make a real difference to the lives of people living and working in every part of Cambridgeshire and Peterborough.

If you have any comments on the document, please email contactus@cambridgeshirepeterborough-ca.gov.uk

J. Tal

James Palmer

Mayor of Cambridgeshire & Peterborough

+ zuignen

Cllr Lewis Herbert

Portfolio Holder for Strategic Planning

CONTENTS:

- 04 Introduction
- Section 1
 About Cambridgeshire and Peterborough
- Section 2
 Strategic Spatial Issues
- Section 3
 Supporting Delivery of the Development Strategy in Local Plans to 2036
- Section 4
 Inclusive Growth
- Section 5
 Wider Spatial Context and Working with Neighbouring Areas
- Section 6
 Next Steps: Opportunities for Developing the Strategic Spatial Framework to 2050

INTRODUCTION

Devolution has brought major new opportunities for the future of Cambridgeshire and Peterborough. More responsibility and funding now rests with local leaders and the Mayor - through the Cambridgeshire and Peterborough Combined Authority - to shape and deliver future growth for the benefit of all our communities.

Collectively that means delivering







more thar

90,000 new jobs



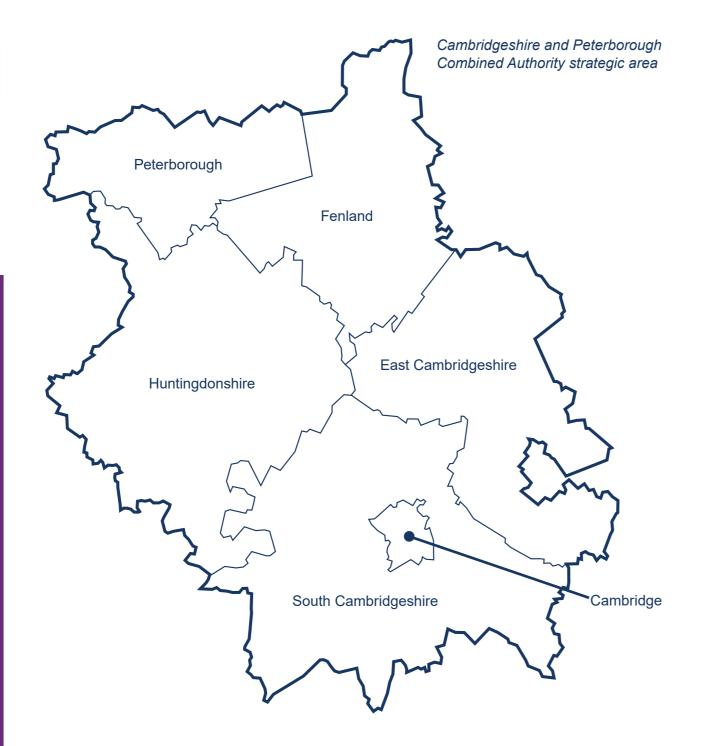




and over

100,000 new homes

by 2036, and helping establish the area's future growth needs and ambitions beyond that to 2050.



THE CAMBRIDGESHIRE AND PETERBOROUGH AUTHORITIES HAVE AGREED WITH GOVERNMENT TO CREATE A NON-STATUTORY SPATIAL FRAMEWORK TO SUPPORT DELIVERY OF THIS GROWTH.

This is the first phase of the strategic spatial framework. This document has three main functions:

Setting out how the Combined
Authority will support the
implementation of development
strategies in Local Plans to 2036
- so that the jobs and homes
targets are met.

Defining the Combined
Authority's ambitions and indicating opportunities for the development of the spatial framework, which will look beyond the current Local Plans to help establish the next phase of growth of Cambridgeshire and Peterborough to 2050.

Signalling how Cambridgeshire and Peterborough authorities are working collaboratively and strategically to achieve growthin line with the direction of Government's planning reforms to fix our broken housing market.

THIS IS NOT A TRADITIONAL PLANNING DOCUMENT BUT IS AN OPPORTUNITY TO INNOVATE, TO DEVELOP A NEW APPROACH THAT ENHANCES THE PLANNING SYSTEM TO BETTER DELIVER OUR FUTURE GROWTH AND PROSPERITY.

The framework will be developed during 2018 to set out a longer-term growth strategy to 2050. This will take account of the latest evidence to support the area's needs and ambitions, as well as relevant changes to Government policy. It will be aligned closely with other relevant strategies for Cambridgeshire and Peterborough and will provide strategic guidance for the development of future local plans.

SECTION 1 ABOUT CAMBRIDGESHIRE AND PETERBOROUGH

BACKGROUND

Cambridgeshire and Peterborough has a national and international profile and influence, focused on the knowledge-based economy and a world class university in Greater Cambridge, complemented by research and manufacturing strengths in Peterborough and the market towns.

Its cities and towns include some of the finest historic buildings in the world, while there is ready access to the countryside and high quality landscapes, with strategic transport connections including to London.

Its attractiveness as a place to live and work is reflected by its continued population growth: Cambridge and Peterborough have consistently been in the top five fastest growing cities in the UK in recent years¹.

INEQUALITY

But it is also an area of great diversity and, like many places that are outwardly successful, there are downsides too. There is a clear geographical pattern to deprivation in Cambridgeshire and Peterborough, which reflects different local economies.

More deprived areas cluster to the north and within Cambridge and Peterborough themselves (indeed, Cambridge is ranked as the least equal city in the UK based on income and wealth¹). Peterborough and Fenland each contain areas that are among the 10% most deprived nationally².

BUSINESS

There are 41,650 businesses across Cambridgeshire and Peterborough with just under 35,000 of these, or over 80%, being micro businesses with nine or fewer employees. Some 195 businesses qualify as 'large', with 250 or more employees¹. At the time of the 2011 census, Cambridgeshire and Peterborough had just over 400,000 employed residents².

Some 70,000 people commute into the area for work while nearly 60,000 Cambridgeshire and Peterborough residents commute outside the area³. The majority of jobs are in education; health; professional, scientific and technical; retail; and business administration and support services.

However, local economies exist across the area and different sectors have more or less significance within particular places.

Most recently reported by the Centre for Cities in Cities Outlook 2017, Table 1.

¹ Centre for Cities in Cities Outlook 2018, Table 13: Gini coefficient.

² CLG, 2015. Indices of Multiple Deprivation

¹ ONS Business Counts 2017.

^{2 406,414} employed residents (Census 2011).

^{3 69,756} in-commuters and 57,108 out-commuters (Census 2011).

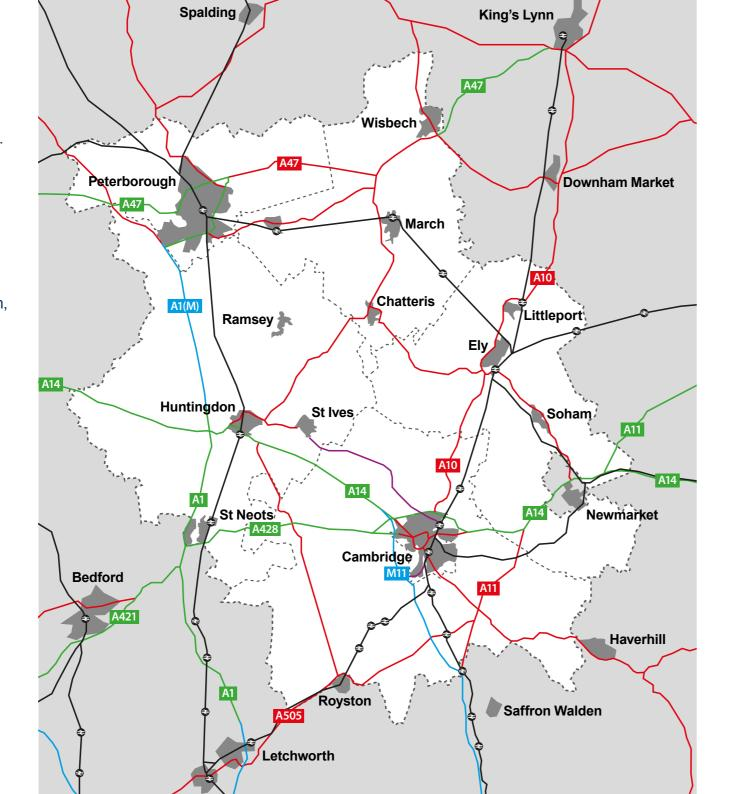
POPULATION

The population of Cambridgeshire and Peterborough in 2016 was just under 850,000, with 496,000 jobs across the area¹. With planned housing growth the population is expected to increase to over a million people by 2036².

The majority of the existing population live in the thirteen main settlements within the area: the cities of Peterborough, Cambridge and Ely; and the market towns of Whittlesey, Wisbech, March, Chatteris, Littleport, Soham, Ramsey, St Ives, St Neots and Huntingdon.

With an area of 338,960 hectares³, around 12% of Cambridgeshire and Peterborough is developed. The rural areas outside the main settlements include many villages and small communities, while agricultural production is significant for the area.

- 1 ONS 2016 mid-year estimates.
- 2 Forecast population at 2036 is 1,044,030 -Cambridgeshire County Council Research Group's 2015-based population forecasts.
- 3 Census 2011.



ECONOMY

Peterborough has a diverse economy, including engineering and manufacturing; agriculture, food and drink; digital and creative industries; the energy sector and financial services. The city has a high concentration of companies engaged in environment-related activities, while its locational advantage close to strategic transport routes attracts logistics companies.

Cambridge's economic success is accelerated by the "Cambridge Phenomenon", a cluster of knowledge-based industries with a global profile located in the city and its surrounds. There are now around 1,000 technology and biotechnology companies in the cluster, 1,400 when providers of services and support organizations are included¹.

The establishment of these industries and their development over time is inextricably linked with the education and research capabilities of the University of Cambridge. The strength of this relationship is particularly well illustrated by the fact that Cambridge is the leading UK city for publication of patent applications. Indeed, in 2016 Cambridge-based organisations and individuals published more patents than the total of the next three highest-performing cities².

Tourism is an important part of the local economy with an estimated 4.5 million people visiting Cambridge each year.

- 1 Cambridge Phenomenon website.
- 2 Centre for Cities in Cities Outlook 2018. Table 5.

MARKET TOWNS

A number of the market towns, including Huntingdon, St Neots and Ely, look to the Cambridge economy and services, although they continue to develop and strengthen their own local economies, retail and service offers.

To the north there is a stronger relationship between places such as Ramsey and Whittlesey with Peterborough, while Wisbech is closer to King's Lynn in Norfolk.

The market towns have traditionally acted as service centres for nearby smaller settlements, providing retail, health and education as well as employment opportunities.

AFFORDABLE HOUSING

There are significant differences in house prices and rent levels across the area. To the south focused on Cambridge, houses are amongst the least affordable in the UK.

Cambridge has an affordability ratio of 12.97, significantly higher than the national average of 7.72¹. Significant affordability challenges are also prevalent throughout Cambridgeshire and Peterborough.

Devolution has enabled £170m investment to fund extra affordable rent housing and shared ownership, including council housing in Cambridge.

ONS, Ratio of house price to workplace-based earnings (lower quartile and median) 2016.
 Released 17 March 2017.

TRANSPORT

The area is served to varying degrees by strategic and local transport routes. A number of key routes suffer severe congestion at peak times, particularly those connected to Cambridge, as well as parts of Peterborough and some of the market towns.

The long-term capacity challenges of the A14 are being addressed by the current improvements works, due to be completed in 2020. The strategic rail network includes the East Coast Main Line, West Anglia and other lines providing links to London, Birmingham, Ipswich, Liverpool and Norwich. Recent years have seen a significant increase in rail patronage.

LIVING STANDARDS

Parts of the area have amongst the best quality of life in the country based on employment, health and life expectancy, crime rates, and happiness and satisfaction¹.

But there are significant disparities. For example, both Peterborough and Fenland are amongst some of the worst areas nationally for the number of premature deaths².

- 1 Both East and South Cambridgeshire Districts have featured in the top ten areas with the best quality of life by a range of measures in recent annual surveys by the Halifax Building Society.
- 2 Peterborough is 249th and Fenland is 250th out of a total of 324 local authority areas. Longer Lives: 2017 Annual Update, Public Health England.

NATURAL ENVIRONMENT

The area contains a diverse range of natural environments, the potential constraints and limits of which upon growth will need to be properly addressed and managed. The Ouse and Nene Washes are of international importance for wildfowl and migratory birds, whilst low-lying fenland areas provide unique landscapes.

Significant new and expanded habitat and greenspace creation includes the award-winning Great Fen and Wicken Fen.

Flood risk is an important issue for parts of the strategic area, particularly low-lying land to the north. Strategic scale flood risk and water management infrastructure directly protect homes, infrastructure, land, businesses and jobs for people afforded protection by them.

Conversely, being located in the East of England, much of the area suffers from severe water stress with longer-term supply implications for homes and businesses.

CONNECTIONS

Many of the surrounding districts outside
Cambridgeshire and Peterborough have
strong functional links with it. Peterborough
has close ties with Lincolnshire and Rutland to
the north and Northamptonshire to the west.
West Suffolk is part of the Cambridge Housing
Market Area, with Newmarket and Haverhill
in particular having a strong relationship with
Cambridge. The same is true of Royston in
Hertfordshire and Saffron Walden in Essex.

There are a number of strategic transport corridors that are critical to the area's economic success and growth, notably the A14 providing strategic links to the east coast ports and the midlands; the M11 forming the spine of the London-Stansted-Cambridge corridor; the A11 and A47 to Norwich; and the A428 to the west of Cambridge, connecting with Bedford and Milton Keynes.

CAMBRIDGE - MK - OXFORD

In addition, the Government has announced its vision for the Cambridge, Milton Keynes and Oxford corridor to stimulate economic growth in the national interest. This includes investment in new and upgraded road and rail infrastructure and a corridor-wide ambition for one million new homes by 2050¹.

SECTION 2 OUR STRATEGIC SPATIAL ISSUES

Helping the Cambridge, Milton Keynes and Oxford corridor reach its potential. HM Government, November 2017.

STRATEGIC SPATIAL ISSUES

The Mayor and the Combined Authority have established a bold vision for the future of Cambridgeshire and Peterborough to be "the leading place in the world to learn, live and work". This will be achieved through five big ambitions:



STRATEGIC PRIORITIES

The Combined Authority has, therefore, a significant role in addressing issues that are critical for the future of not only Cambridgeshire and Peterborough, but the UK as a whole.

A number of the strategic priorities agreed with government through the Devolution Deal, and reflected in the ambitions above, have spatial implications. In particular, there is a need for a clear understanding of the levels and type of development to meet high-level ambitions for substantial economic growth and, critically, how this growth will be delivered.

Some priorities are predicated on the potential for growth beyond the current levels established through adopted and emerging statutory plans – specifically the target to deliver a doubling of economic outputs, which has been given further impetus by government's announcements on the strategic growth corridor from Cambridge to Oxford.

Other priorities focus on more effective delivery of existing plans, particularly planned housing and jobs growth, and supporting infrastructure.

A key purpose of this first version of the Combined Authority's Strategic Spatial Framework is to focus on actions and interventions to address the effective implementation of existing plans to 2036.

The Combined Authority has built on the priorities agreed with government to ensure that a comprehensive approach is taken to delivering truly sustainable development.

In particular, it is essential that the benefits of growth are inclusive and integrated across the whole of Cambridgeshire and Peterborough, particularly benefitting the most deprived parts. Accordingly, section 4 of this framework addresses 'Inclusive Growth'.

The Combined Authority recognises the importance of ensuring that environmental issues are considered fully alongside economic and social priorities, in accordance with the principle of net environmental gain.

This includes addressing strategic water issues (flood risk and supply), green infrastructure¹, open spaces and biodiversity, pollution, clean energy and climate resilience in line with the climate risks outlined in the UK's Climate Change Risk Assessment².

Finally, quality must be built into all growth outcomes, in terms of the built environment and provision of services and infrastructure to serve existing and new communities.

For example, this will include reference to Government's A Green Future: Our 25 year plan to improve the environment highlighting the economic, social and health benefits of investing in natural capital.

- 1 Green infrastructure is the sub-regional network of protected sites, nature reserves, green spaces and greenway linkages, providing multi-functional uses such as wildlife habitat, recreation, and flood protection.
- 2 HM Government (2017). UK Climate Change Risk Assessment 2017.

Against this background, the strategic spatial issues that have a direct bearing on Cambridgeshire and Peterborough's prosperity and growth are set out in the table below.

2030 AMBITIONS

Becoming the UK's capital of innovation and productivity



Healthy, thriving and prosperous communities



Access to a good job within easy reach



A workforce for the modern world founded on investment in skills and education



Environmentally sustainable.

RELATED ISSUES TO BE ADDRESSED

Housing – achieving accelerated rates of house building, including working with developers and the construction industry to restore the skills base and supply chains which were affected by the economic downturn; and to ensure an appropriate mix of housing, particularly affordable housing to meet the area's social and economic needs.

Transport - ensuring that planning for and investment in strategic transport infrastructure is prioritised appropriately so that growth and regeneration is properly serviced and the effects of congestion on productivity are addressed.

Broadband – bringing superfast broadband access to 99% of premises across Cambridgeshire and Peterborough by the end of 2020¹.

Inclusive growth – recognising the need to build on and enhance the competitiveness and success of existing sectors and places, whilst ensuring all residents can benefit from growth.

Quality – maintaining and enhancing the quality of life and natural and built heritage of the area, including the historic environment.

Environment – addressing environmental issues that have a key influence on achieving sustainable development and outcomes, including water, biodiversity and green space, and climate resilience.

1 The target established through the Connecting Cambridgeshire initiative.

SECTION 3 SUPPORTING DELIVERY OF THE DEVELOPMENT STRATEGY IN LOCAL PLANS TO 2036

DEVOLUTION DEAL

The Devolution Deal between the Combined Authority and government provides for the transfer of significant resources and powers for infrastructure, housing, economic development, employment and skills, that will impact positively on the lives of residents by helping create more jobs, improving the skills and employment prospects of residents and boosting the productivity of Cambridgeshire and Peterborough. These resources and powers include:

£170 million

to deliver new
homes over a fiveyear period, focused
on affordable rented
and shared
ownership housing.

£20 million

a year funding over 30 years for investment to boost growth.

Strategic highways powers,

including preparation of a Local Transport Plan.

Responsibility for a strategic review

of 16+ skills provision in the area.

CURRENT LOCAL PLANS

All the Cambridgeshire and Peterborough local authorities have adopted Local Plans, with reviews to keep them up to date currently underway in Cambridge, South Cambridgeshire, Peterborough, East Cambridgeshire and Huntingdonshire. - all of which should be adopted in 2018 or early 2019.

Collectively, the plans include targets for more than 90,000 additional jobs and over 100,000 new homes by 2036¹.

A brief summary of the current Local Plan for each city and district council is included below.

This provides the context for the actions and objectives that follow, setting out how the Combined Authority will support the implementation of the local plans to help meet Cambridgeshire and Peterborough's 2030 Ambitions.

CAMBRIDGE AND SOUTH CAMBRIDGESHIRE

The development strategy set out in the emerging Cambridge and South Cambridgeshire Local Plans to 2031 follows a sequential approach to development.

This sequence maximises use of land within and on the edge of Cambridge compatible with protecting the Green Belt setting of the historic city and then in new settlements linked to Cambridge by sustainable transport corridors and finally a limited amount of development in the larger and more sustainable villages.

Together the plans provide for 33,500 new homes and 44,000 additional jobs.

EAST CAMBRIDGESHIRE

The East Cambridgeshire Local Plan (adopted 2015) seeks to provide 11,500 homes and 9,200 jobs during the plan period 2011- 2031.

Through sustainable growth it seeks to take advantage of the economic vitality of the Cambridge sub-region, whilst retaining its distinct identity as a predominantly rural area Growth is focussed at its three market towns of Ely, Soham and Littleport.

The plan aims to respond to local needs as much as possible, including firm support for 'community led development', especially in the form of Community Land Trust schemes

Other notable policies include its support for the horse racing industry, with East Cambridgeshire being home to the famous Newmarket July Racecourse, as well as policies protecting what's special about the area, such as the many national and international biodiversity sites. A Review of the plan is well underway, broadly following the principles of the current plan, with adoption due later in 2018.

¹ Plans that are adopted or have been submitted for examination.

FENLAND

The Fenland Local Plan (adopted May 2014) is pro-growth and seeks to provide 11,000 homes and 7,200 jobs during the plan period to 2031.

Through sustainable growth it seeks to tackle and address current health inequalities, community deprivation, lack of affordable housing, infrastructure deficit and low skills and educational attainment.

The focus of development is on the four market towns with March (4,200) and Wisbech (3,550) being the major contributors.

Except for very large allocations in the form of urban extensions on the edge of market towns, the plan uses a criteria-based approach to assess new proposals in all settlements.

In moving away from traditional planning which allocates most sites it seeks to encourage development in a more flexible, case by case way to provide growth.

HUNTINGDONSHIRE

The Huntingdonshire Local Plan 2036 will deliver at least 20,100 homes and approximately 14,400 additional jobs between 2011 and 2036.

Huntingdonshire is part of the thriving Cambridge Sub-Region and the distribution of growth will be primarily to four spatial planning areas around the towns of Huntingdon, St. Neots, St. Ives and Ramsey.

The strategy also supports a thriving rural economy, providing opportunities for communities to achieve local development aspirations while protecting the character of existing settlements and intrinsic beauty of the open countryside.

The development strategy has been shaped by the fundamental principles of sustainability, aiming to achieve a balance between social, economic and environmental priorities.

Following the designation of the Strategic Expansion Location of Alconbury Weald which included a designated enterprise zone and up to 5,000 houses and associated infrastructure, two further expansion locations are proposed offering further opportunities to deliver new sustainable communities and inward investment in Huntingdonshire.

It is anticipated that the Huntingdonshire Local Plan 2036: Proposed Submission 2017 will be adopted in Autumn 2019.

PETERBOROUGH

The Peterborough Development Plan is comprised of a number of Local Plans adopted from 2011 onwards. Collectively, they seek a 'bigger and better Peterborough', with around 25,000 homes (2009-2026) and over 200 hectares of employment land provided for.

The spatial strategy heavily focusses growth in and around Peterborough itself, with a limited amount of growth identified for the small scale villages which surround the city.

Over the years, a key challenge has been protecting and enhancing the city's fine historic core (including its cathedral), whilst embracing rapid growth arising since the day the city was nominated as a New Town.

A Review of the development plan is well underway, with adoption of a single Local Plan due in late 2018.

THE UK'S CAPITAL OF INNOVATION AND PRODUCTIVITY

The Combined Authority's aim is that economic output will double over the next 25 years. Underpinned by a strong economic and productivity plan GVA will increase from £22bn to over £40bn¹.

Cambridgeshire and Peterborough has a range of economic strengths, which provide a solid foundation for further growth. It has the highest productivity and employment rate of the UK mayoral combined authorities², while Cambridge has the highest skilled workforce of any UK city³.

PRINCIPLES

The Combined Authority will support the local planning authorities in creating the right conditions for current jobs targets to be met. In doing so it will apply the following principles:

- Over the longer term, develop an overarching spatial planning response to the area's economic needs, with greater collaboration across the area to facilitate complementary and sustainable patterns of strategic employment locations.
- Ensure that investment in strategic infrastructure demonstrably supports economic growth, including for the most deprived communities within the area (see section 4, 'Inclusive Growth').
- Support development proposals for businesses in identified priority sectors in Local Plans and economic strategies, including building on the established innovative clusters of research and development, environmental goods and services, advanced manufacturing, and other knowledge-based industries.

- Support regeneration projects in priority areas, such as the most deprived parts of Cambridgeshire and Peterborough (as defined in section 4).
- Support the creation, expansion and enhancement of education establishments, including for further education and universities.
- Prioritise delivery of high quality housing, including affordable housing, to support jobs growth, reduce affordability pressures and tackle affordable housing need.
- Protect and enhance the quality of the natural and built environment to ensure the area remains attractive for its quality of life, and therefore as a location for business applying a natural capital and ecosystem services approach.

 \mid

¹ Cambridgeshire and Peterborough Devolution Deal. March 2017.

² ONS, Combined Authority Economic Indicators, March 2017.

³ Centre for Cities in Cities Outlook 2018, Table 10

STRATEGIC EMPLOYMENT LOCATIONS

Most of the strategic development locations identified in Local Plans provide for employment as part of a mix of uses. Of these, a number are designated as Enterprise Zones.

It is envisaged that the zone at Alconbury Weald will accommodate around 8,000 new jobs by 2036, with an emphasis on technology and innovation, advanced manufacturing and engineering, incubator space for start-up businesses and grow-on space for small and mediumsized businesses.

Alconbury's location between Cambridge and Peterborough will help to enhance the economic linkages between the complementary business clusters in and around the two cities.

The Cambridge Compass Enterprise Zone comprises a number of existing, new and expanding employment locations: Lancaster Way, Ely; Cambourne Business Park; Cambridge Research Park, Waterbeach; the new town of Northstowe; and Haverhill Research Park in Suffolk.

The Combined Authority supports the successful delivery of strategic employment locations, including the designated Enterprise Zones. The additional jobs provided at these and other locations will make an important contribution to the overall target in Local Plans and the Combined Authority's economic growth ambitions. The Authority will, therefore, use its investment decisions, influence and practical support to help achieve these outcomes.

Strategic Spatial Objective 1:

The Combined Authority will work with the local planning authorities and new Business Board to ensure the effective delivery of the strategic employment locations identified in Local Plans and economic strategies, including the designated Alconbury and Cambridge Compass Enterprise Zones.

MARKET TOWNS

The Market Towns Masterplan for Growth initiative, piloted in St Neots in 2017, is an integrated investment and regeneration programme for education and skills, commercial and industrial development and supporting infrastructure. Its aim is to stimulate economic growth and create employment opportunities in market towns. The initiative will be rolled out to other market towns in the area beginning in 2018.

Strategic Spatial Objective 2:

Beginning in 2018 the Combined Authority will roll out the Market Towns Masterplan for Growth initiative to other market towns with the support of local authorities. These will complement proposals set out in Local Plans.

HEALTHY, THRIVING AND PROSPEROUS COMMUNITIES

Cambridgeshire and Peterborough can only continue to succeed if our existing, growing and new communities are places that people really want to call home.

A significant percentage of Cambridgeshire and Peterborough's growth is projected to consist of in-migration, a sign of the area's economic strengths and attractiveness to those seeking work¹.

As a result, adopted, submitted, or about tobe submitted Local Plans include allocations and allowances for over 100,000 new homes to 2036.

Cambridge and Peterborough are both in the top ten cities nationally for housing growth². However, latest figures indicate planning permissions for 28,507 new homes in Cambridgeshire but only 3,236 (11%) under construction³; while for Peterborough there were over 8,188 permitted new homes where construction had not started⁴.

- 1 For example, around 84% of population growth in adopted and emerging plans in Cambridgeshire is derived from economic migration rather than natural change through births and deaths (Cambridgeshire and Peterborough Memorandum of Cooperation, 2013).
- 2 Centre for Cities in Cities Outlook 2018. Table 14.
- 3 Research and Monitoring figures, Business Intelligence, Cambridgeshire County Council.
- 4 Annual Monitoring Report 2017, Peterborough City Council.

A major challenge remains, therefore, how to ensure timely construction of these outstanding permissions and meet the overall local plan targets within the expected timescales. The reasons for this degree of challenge are varied and complex, and are not unique to Cambridgeshire and Peterborough.

The structure of the housebuilding industry, its delivery models and degree of competition are national issues that have been raised by government in planning reforms proposed under the White Paper, Fixing our Broken Housing Market.

However, through its Devolution Deal with government the Combined Authority has the opportunity to look at ways to accelerate housing delivery, whether it is through forward-funding of infrastructure, supporting skills in the construction sector or facilitating more effective ways of working between the local planning authorities and other partners.

In tandem with this, the Combined Authority will work with partners to ensure that important policy objectives are met. With regard to housing this includes building more affordable homes as a key element of achieving growth that is economically and socially inclusive.

Working with the local planning authorities the Combined Authority has identified a number of areas where intervention and support will help enable more effective housing delivery and achievement of policy objectives.

STRATEGIC SITES

The current development strategy in adopted and emerging Local Plans includes proposals for expansion of the area's cities and towns, as well as an unprecedented number of new settlements.

These strategic sites will provide over 74,000 new homes², making a significant contribution to the overall housing target. As such, their successful implementation is critical to meeting the area's growth needs.

Figure 4 below sets out, in broad terms, the strategic sites. However, it should be noted that the figures in the table are, to the best of the Combined Authority's knowledge, accurate and up to date, though if any discrepancy does arise, the figures below do not in any way override policy set out in Local Plans for the area.

In addition to these allocated sites, the Devolution Deal with government refers to a potential new settlement in Fenland based on garden town principles; and a new Community Land Trust Scheme at Kennett in East Cambridgeshire.

The Combined Authority will consider, where necessary, how best it can support the delivery of these and other development sites, including addressing systemic or infrastructure challenges and using investment, influencing opportunities and other practical support as necessary.

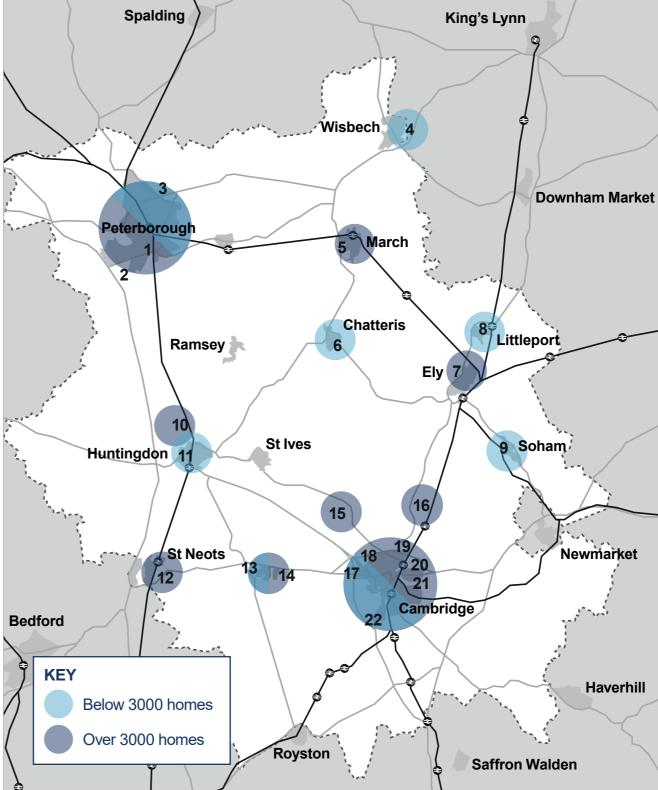


FIGURE 4: STRATEGIC DEVELOPMENT SITES IN EXISTING LOCAL PLANS

Site	Indicative number of homes	Timescale
1) Hampton urban extension	3,632	By 2036
2) Great Haddon urban extension	5,300	By 2036
3) Norwood	2,300	By 2036
4) Wisbech	2,300 (550 in King's Lynn & West Norfolk)	By 2031
5) March	3,100	By 2031
6) Chatteris	1,400	By 2031
7) Ely (north)	3,000	By 2031
8) Littleport	1,850	By 2036
9) Soham	2,100	By 2036
10) Alconbury Weald	5,000	By 2036
11) Ermine Street (south), Huntingdon	1,050	By 2036
12) St Neots East (Wintringham Park and Loves Farm 2)	WP: 2,800 LF2: 1,020	By 2036
13) Cambourne West	1,655 / 935	By 2031 Post 2031
14) Bourn Airfield New Village	1,360 / 2,140	By 2031 Post 2031
15) Northstowe	3,203 / 6,784	By 2031 Post 2031
16) Waterbeach New Town	2,300 / 6,700	By 2031 Post 2031
17) Cambridge North-West (University site)	2,927	By 2031
18) NIAB (Darwin Green)	2,377 / 250	By 2031 Post 2031
19) Cambridge Northern Fringe East (APP)	Potential for 7,600	Unknown
20) Cambridge East (north of Newmarket Road)	1,300	By 2031
21) Cambridge East (north of Cherry Hinton)	1,257	By 2031
22) Cambridge Southern Fringe		
Trumpington Meadows Glebe Farm, Clay Farm & Bell School	637 996	By 2031 By 2031

¹ For the purposes of this framework, sites or groups of sites in close proximity which will provide 1,000 or more homes included in adopted plans or draft plans which have been submitted for examination.

² This is the total indicative figure including, in some cases, anticipated housing completions before and after the end of the current local plan period.

LAND COMMISSION

A Land Commission has been established to bring forward land that will contribute to meeting the area's growth needs. One of its key aims will be to identify specific challenges that are holding back the supply of private and public land for key strategic development sites in local plans.

The Commission will work with partners to bring forward solutions to overcome these barriers, including for sites where complex multiple ownership issues exist and land assembly solutions are needed.

With regard to the potential development locations outlined in the Devolution Deal, the Combined Authority will work with partners on feasibility¹, assessing infrastructure needs and deliverability.

However, it will be for the local planning authorities to assess these and other sites that might come forward through the relevant statutory planning processes.

Strategic Spatial Objective 3:

The Combined Authority will work with the local planning authorities, developers, Homes England and other agencies to ensure the effective delivery of the strategic housing sites identified in Local Plans.

This will include through its investment decisions, affordable housing investment, the work of the Land Commission and other practical support where the Combined Authority can assist local authorities or facilitate other external inputs.

UTILITIES

Provision of gas, electricity, digital connectivity and communications, water supply, as well as managing waste water, is fundamental to the functioning of new buildings and places.

Legislation governs the provision of these essential utilities, while regulators oversee business planning and practices in the interests of consumers.

CHALLENGES

Despite national policy and the mutual interests involved in creating an effective environment for utilities planning and provision, significant challenges persist in achieving the desired outcomes.

These include:

- A lack of co-ordination in spatial and business planning cycles.
- Different time periods covered by the respective plans of local authorities and utilities providers.
- The fact that different utilities are governed by specific legislative provisions and regulation, with a lack of effective engagement between organisations.
- In certain areas market failure prevents services being available in a timely manner to meet business and consumer needs.

These challenges have led to delays in some development coming forward at strategic development locations, or uncertainty about the timing of the necessary investment in infrastructure.

These include the need for grid reinforcement to provide more capacity to the Cambridge southern cluster, which covers a number of development sites, including expansion of the Cambridge Biomedical Campus.

In that case the necessary infrastructure upgrades should have been understood and implemented much earlier in the development process.

Another example involves the need for a new water recycling facility to serve the new town at Waterbeach.

While scoping work has been undertaken and the need for infrastructure identified, the timing of investment is uncertain.

MORE EFFECTIVE

Against this background, the Combined Authority's aim, working with partners, is to establish more effective engagement and communication with the relevant utilities providers to identify, understand and act upon relevant planning and growth issues.

This includes:

- Building a greater understanding between organisations of aims, objectives, funding and regulatory requirements.
- Building a shared evidence base to better understand the scale, volume and nature of the infrastructure needed to support current and future growth strategies.
- Ensuring that the strategic spatial planning and delivery of utilities infrastructure is aligned and co-ordinated as far as possible with the utilities providers' business investment and infrastructure plans.

To address these issues the Combined Authority intends to develop a Memorandum of Understanding between the Combined Authority, the constituent local planning authorities and the key utilities providers.

The MoU will define more effective ways of partnership working between organisations, setting out a commitment to share knowledge and information and engage proactively in the infrastructure planning work undertaken by both local planning authorities and the utilities providers, to ensure the more timely delivery of the infrastructure required to support the development strategy.

Strategic Spatial Objective 4:

Working with the local authorities and energy, water and digital utilities providers, the Combined Authority will develop a Memorandum of Understanding that will set out new, agreed ways of working to achieve more timely and effective delivery of utilities infrastructure.

¹ For example, £6.5m funding has been provided for feasibility work on the Wisbech Garden Town project.

VIABILITY

The Combined Authority recognises that pursuing sustainable development requires careful attention to viability. Infrastructure planning and the delivery of mixed tenure housing is central to the plan-making process and creation of successful new communities.

The primary model to deliver affordable housing is through S106 agreements attached to planning permissions. More frequently authorities in the Combined Authority area are seeing viability assessments used to justify the reduction from the Local Authority policy position in the quantum of affordable housing and it is evident that while there are principles in common, the approach to viability can vary across the area.

This presents a real challenge to ensure the delivery of genuinely affordable housing, including affordable rented properties, in our region. In order to tackle the common challenge of delivering both infrastructure and affordable housing, and to ensure a consistent approach across the Combined Authority Area, it is proposed that a single viability approach is developed.

This will also give developers certainty of what is expected and can therefore be reflected in the consideration of land allocations and negotiations with willing landowners.

Strategic Spatial Objective 5:

Through the development of this Strategic Spatial Framework the Combined Authority will support Local Planning Authorities in their viability discussions with developers to ensure a consistent and fair approach is adopted.

AFFORDABLE HOUSING

The Government has provided £170 million additional funding for at least 2,500 new affordable homes, in recognition of the high levels of growth and exceptional housing market conditions across the area.

A programme for delivering this new housing is in development and will be reflected in the Combined Authority's first Housing Strategy.

The Authority will work closely with partners including planning authorities, housing authorities, developers and Community Land Trusts to ensure an integrated and effective approach to providing these new homes.

HEALTH AND CARE

The Combined Authority recognises the need for a more co-ordinated and proactive approach to providing health and care services.

The levels of planned growth to 2036 provide the opportunity to engage more effectively on public health issues and ensure that the necessary services and facilities are provided for new and growing communities.

Strategic Spatial Objective 6:

The Combined Authority will work with the local authorities, housing partners, and health and care organisations, and other partners to ensure the effective delivery of health-related infrastructure and services where the need for this arises from planned growth.

ACCESS TO A GOOD JOB WITHIN EASY REACH OF HOME

Better connecting the whole of Cambridgeshire and Peterborough has the potential to reduce congestion and journey times, provide greater travel choice, as well as providing access to new or expanding growth locations.

CURRENT CHALLENGES

Travel demand is expected to grow by 28% in Cambridge and 30% in Peterborough to 2031¹. Further growth will, therefore, need to be accompanied by investment in necessary infrastructure improvements.

Some of our main transport corridors are:

 The A14, which is strategically significant in connecting the east coast ports to the midlands and beyond, as well as for the delivery of strategic developments at Northstowe and Alconbury Weald.
 Major improvements to address capacity constraints are underway with completion expected in 2020.

- The A428, which has seen a 43% increase in traffic since 2001. The stretch between the A1 and A1198 is the only section of the strategic east-west route between Cambridge and Milton Keynes that is single carriageway. Highways England have consulted on dual carriageway options; if consented the scheme is expected to commence in 2020 and provide additional road capacity, reduce congestion and delays and facilitate more reliable journey times.
- The A47 is the most important east-west route in the north of the area, carrying up to 42,000 vehicles a day around Peterborough and 22,000 vehicles a day on the single carriageway stretch around Wisbech. Significant levels of growth on the route at Wisbech and King's Lynn require improvements to this strategic route.
- The A10 is a strategic north-south route with significant capacity constraints. It serves Cambridge, the proposed new town at Waterbeach and significant growth north of Ely and at King's Lynn.

There has been strong growth in rail travel in recent years. Consequently, enhanced frequency of trains and greater track and carrying capacity is needed, including enhanced frequency between Cambridge and Peterborough and London, increased track capacity at Ely and in the Cambridge area, and improved frequencies on cross-country routes.

Road and rail challenges facing our area are also compounded by issues around public transport infrastructure, with many communities suffering from poor accessibility to public transport. A strategic approach needs to be taken to address this across the Combined Authority area.

The lack of high speed fibre-optic broadband access has been a constraint in recent years on economic growth, particularly in rural areas.

Modelled forecasts informed by growth and Department for Transport TEMPRO data.

ADDRESSING THE CHALLENGES

In early recognition of these challenges, the Combined Authority has commissioned a number of possible strategic transport projects which it believes have the potential to deliver significant benefit to the area.

These typically cover a large geography and have been identified as:

- A10 upgrade
- Strategic rail study
- M11 extension
- A47 dualling
- A505 corridor study
- Oxford to Cambridge Expressway
- East-West rail
- Huntingdonshire third river crossing
- Wisbech Rail Connectivity and Wisbech Garden Town
- Ely North rail junction improvements
- Mass Rapid Transit

The outputs of these studies will be considered as part of the Authority's ongoing work to address strategic transport and infrastructure solutions. In tandem with this the Authority has developed a programme of transport studies and projects.

The intention is that this approach will develop into a long-term investment programme that will enable improved connectivity and as a key enabler for job creation, economic and housing growth.

In September 2017 the Combined Authority adopted the first version of the Cambridgeshire and Peterborough Local Transport Plan (LTP).

A more comprehensive, longer-term LTP will be produced during 2018 and 2019, alongside the development of the spatial framework.

At the core of this relationship will be the need for the LTP to guide the investment in transport infrastructure that is needed to meet the area's growth ambitions.

Strategic Spatial Objective 7:

The Combined Authority will develop and maintain a long-term investment programme of infrastructure projects, including projects it seeks national support to deliver.

It will work with the highway authorities and national agencies to ensure timely and effective interventions to deliver strategic transport solutions.

This includes investment in strategic infrastructure; facilitating grant bids; feasibility studies and business case development; and working with government for timely delivery of committed infrastructure projects.

GOVERNMENT INVESTMENT

The Government has announced investment in strategic transport infrastructure to support its ambitions for the Cambridge, Milton Keynes and Oxford corridor. In its vision for the corridor¹ the Government:

- Commits to developing an Expressway of high-quality east-west roads between Oxford and Cambridge, key elements of which will be built in the second Roads Investment Strategy period, from 2020 to 2025.
- Will establish an independent East West
 Rail Company, which will seek opportunities
 to accelerate delivery of the central section
 of East West rail between Bedford and
 Cambridge, with the aim for passenger
 services to begin by the mid-2020s.
- Announces match-funding of up to £5
 million of contributions for the development
 of plans for a Cambridge South station, with
 possible construction from the early 2020s.
- Is commissioning Network Rail to report by summer 2018 on rail growth in Cambridgeshire up to 2043.

This investment is welcomed by the Combined Authority and it will work proactively with government, local authorities,

business and other partners in the corridor to ensure these infrastructure projects and related growth are delivered.

LAND VALUE CAPTURE

The Mayor of Cambridgeshire and Peterborough is clear that addressing disparities in wealth and opportunities will only be achieved through bold and imaginative thinking.

This includes innovative approaches to funding in support of the infrastructure that existing and new communities need. Land Value Capture is a mechanism that has the potential, if designed in the right way, to unlock major infrastructure schemes of significant public benefit that otherwise would have had a prohibitive cost.

There are a wide range of options and tools under the banner of Land Value Capture and these will be carefully explored by the Combined Authority to understand the most appropriate application for our area.

Strategic Spatial Objective 8:

Through the development of this Strategic Spatial Framework, the Combined Authority will explore and put forward proposals for Land Value Capture mechanisms to unlock otherwise unachievable development with the aim of spreading wealth and opportunity more widely.

DIGITAL CONNECTIVITY

Connecting Cambridgeshire is an ambitious programme which is improving Cambridgeshire and Peterborough's broadband, mobile and Wi-Fi coverage, whilst supporting online skills, business growth and technological innovation to meet future digital challenges.

This is a coordinated approach to drive economic growth, help rural communities to thrive, improve health and well-being, and make it easier for people to get online and access public services.

The Connecting Cambridgeshire partnership is led by Cambridgeshire County Council, working with local councils in Cambridgeshire and Peterborough, BT, the Government's Broadband Delivery programme (BDUK) and partners in business, health and education to achieve its aim of becoming the best connected area in the country.

The programme has successfully completed the first phase of the superfast fibre broadband rollout and announced follow-on phases to reach as many homes and businesses as possible across Cambridgeshire and Peterborough by 2020.

The Combined Authority will support this important initiative as a major element of its aim of enhanced digital connectivity.

Helping the Cambridge, Milton Keynes and Oxford corridor reach its potential. HM Government, November 2017.

ENVIRONMENTALLY SUSTAINABLE

There is now strong evidence for the benefits that the natural environment creates for people and places. It provides many key services for sustainable growth, including water quality, improved air quality, flood management, pollination, climate change mitigation and adaptation.

The physical characteristics of Cambridgeshire and Peterborough make the area vulnerable to climate change impacts. Water resources are particularly scarce with rainfall only around a third of the UK average. If, as predicted, summers become progressively warmer and drier, the large agricultural sector in the area may see an overall decrease in crop yields¹.

Rivers and groundwater resources in much of the area are heavily utilised for public water supply, agriculture and other industry. Many of the rivers are over-licensed and this causes pressure on the natural environment.

This highlights the importance of ensuring future water supplies to business and

1 Climate Change & Environment Strategy.

domestic users are considered in advance of further planned growth.

The Environment Agency estimates that 34.5% of the area is at high risk of flooding in the absence of flood defences. Increased incidences of heavy rainfall will make flood risk more likely, while rising sea levels may also contribute to flood risk, particularly affecting low-lying parts to the north of Cambridgeshire and eastern Peterborough¹.

Although much of the area is below sea level, significant flood and drainage infrastructure that has evolved since the 1600s has enabled the area to grow and prosper. The Combined Authority will need to work with all organisations involved in flood risk management to identify the need and ensure the delivery of strategic flood and drainage infrastructure in the future.

Heat in the built environment is also a priority risk for action identified in the UK Climate Change Risk Assessment, with hotter

summers predicted to lead to an increase in heat related deaths¹.

New development should be designed in a way that minimises the impact of our changing climate through the integration of green and blue infrastructure and through ensuring that the risk of overheating is designed out of our buildings in ways that do not increase reliance on energy and carbon intensive means of cooling.

Strategic Spatial Objective 9:

Through the development of this Strategic Spatial Framework, the Combined Authority will work with the Environment Agency, water companies, local planning authorities and other delivery agencies to assess the need for and delivery of infrastructure to address future environmental sustainability. Including responding to our changing climate, both in terms of mitigation and adaptation.

There are significant parts of the area with poor access to high quality greenspace where people can exercise and enjoy the environment thereby improving physical and mental health, which in turn will reduce health expenditure and improve personal well-being and labour productivity.

Existing wildlife sites are also under considerable pressure as a result of greater use by the public for recreational purposes and by development. With additional population growth and people's needs to visit and enjoy the natural environment, these impacts are expected to worsen.

Investment in strategic green infrastructure¹ can address these issues, whilst helping to establish the county as a high quality environment in which to live and work.

The Greater Cambridgeshire Local Nature Partnership (LNP) is an important organisation for the Combined Authority to work with to address these issues.

It brings together the local authorities with a range of partner organisations which are key to the stewardship and enhancement of the natural environment

The LNP's vision is to work to achieve a high quality natural environment in Cambridgeshire and Peterborough that will benefit business, communities and individuals.

A high level review of the current green infrastructure strategies is being led by the LNP. It is also promoting the concept of net gain in natural capital and biodiversity, which offers a means for ensuring that all development contributes towards an enhanced natural environment that meets future strategic needs, and provides multiple benefits for our economy and local people.

Strategic Spatial Objective 10:

The Combined Authority will work with One Defra, the Local Nature Partnership, and local planning authorities to ensure that the updated green infrastructure strategies for the area and natural capital and biodiversity principles are reflected appropriately in the development of the Strategic Spatial Framework. This will include a particular focus on strategically important sites and sites with valued public access opportunities.

 $\mathbf{0}$

Cambridgeshire County Council, 2008; Climate
Change Strategy. Peterborough City Council, 2007.
Climate Change Strategy 2016-2021. Cambridge
City Council, 2016.

For further information see www.gov.uk/government/
organisations/environment-agency and search for
flood risk maps.

¹ Committee on Climate Change (2016). UK Climate Change Risk Assessment 2017. Synthesis Report: Priorities for the next five years.

¹ Green infrastructure is the sub-regional network of protected sites, nature reserves, green spaces and greenway linkages, providing multi-functional uses such as wildlife habitat, recreation, and flood protection.

SECTION 4 INCLUSIVE GROWTH

Doing more to ensure that all our communities are healthy, thriving and prosperous places is at the heart of the Combined Authority's ambitions.

The Combined Authority will, therefore, promote policies and approaches that positively support inclusion and fairness of opportunity.

'Inclusive Growth' seeks to address assumptions that the benefits of growth will 'trickle down' to the most deprived communities. The alternative is to take a more proactive approach to identifying opportunities through growth that will benefit lower income households.

This requires a holistic approach that ranges across access to labour markets, social mobility, learning and skills, health and wellbeing, and provision of infrastructure and services

Addressing these issues often requires long-term solutions that cannot be addressed by spatial planning alone. However, identifying those areas that are in greatest need of intervention and support enables a place-based focus to the issues, including how growth can be used as an effective tool to address some aspects of deprivation and inequality of opportunity.

Current modelGrow now, redistribute later

Economic Growth

Tackling place-based and social inequalities

Our current model assumes a 'grow now, redistribute later' approach to tackling inequalities.

This has created a divided society, with many people feeling left behind from our economy.

This compounds the UK's poor productivity problem, holding down real wages and living standards.



New model Inclusive growth



Where investment in social infrastucture is an integral driver of growth.

Where as many people as possible can contribute to and benefit from a new kind of growth.

We call this **Inclusive Growth.**

UNDERSTANDING DEPRIVATION IN CAMBRIDGESHIRE AND PETERBOROUGH

The factors that contribute to disadvantage for local communities are well-documented¹; these include:

- A narrow and relatively low economic base dominated by declining or slow growth sectors.
- Low economic participation and lower than average incomes.
- An uncompetitive skills base with too few people with entry level qualifications (NVQ2) and too few with higher level qualifications (NVQ4).
- Underperforming market towns or local centres and a lack of quality employment space.
- Relatively poor transport infrastructure.
- High housing costs.

Understanding and tackling deprivation relies upon an understanding of each and every place that makes up Cambridgeshire and Peterborough.

The characteristics of local communities which are significant in understanding deprivation are poverty thresholds, income and benefits levels, and the extent of multiple deprivation¹.

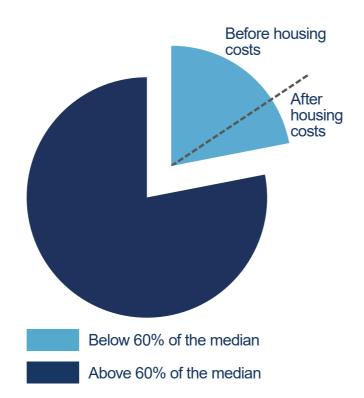
The spatial implications of different levels of household incomes across the area can be seen in the map below, with the darker green reflecting those on the lowest incomes.

Other characteristics can also highlight the nature of inclusivity or exclusion, for example the map to the right shows the differences in participation of young people in higher education across Cambridgeshire and Peterborough.

1 Indices of Multiple Deprivation or IMD 2015. The Indices are based on 37 separate indicators which are combined (using appropriate weighting) to form a general picture of the spread of multiple deprivation at a small area level.

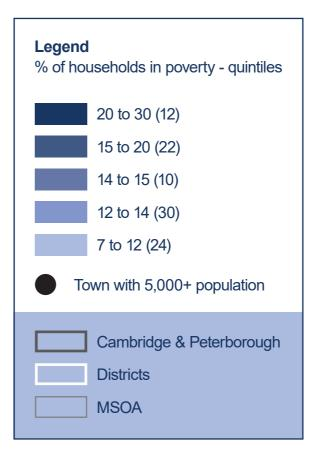
HOUSING COSTS

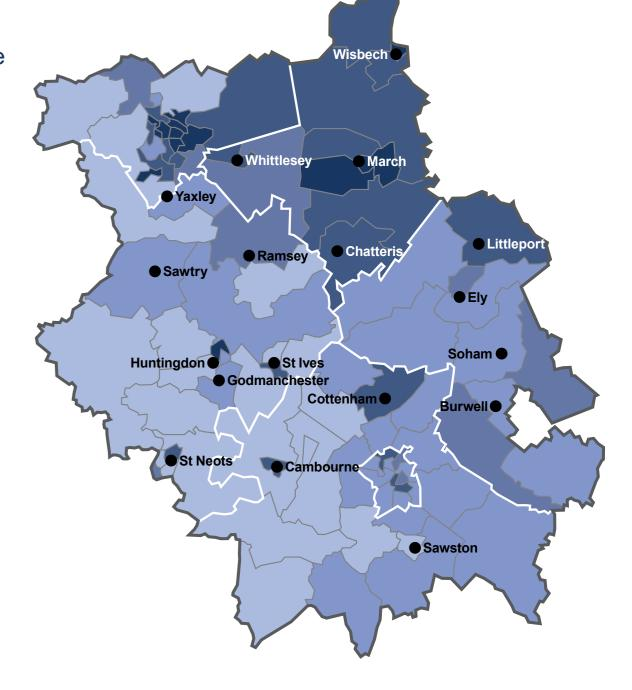
Of particular resonance for certain parts of Cambridgeshire and Peterborough is the impact that housing costs places on the levels of deprivation that are experienced. Nationally this impact is significant, which is played out in particular around Cambridge.



Source: ONS Households in poverty estimates for middle layer super output areas in England and Wales, FYE 2014.

Percentage of households in poverty (earning <60% of median income) before housing costs in Cambridgeshire and Peterborough MSOAs, in 2013/14.

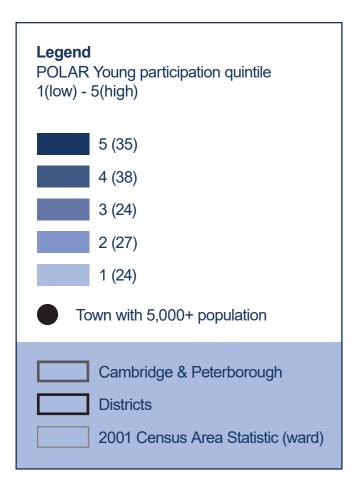




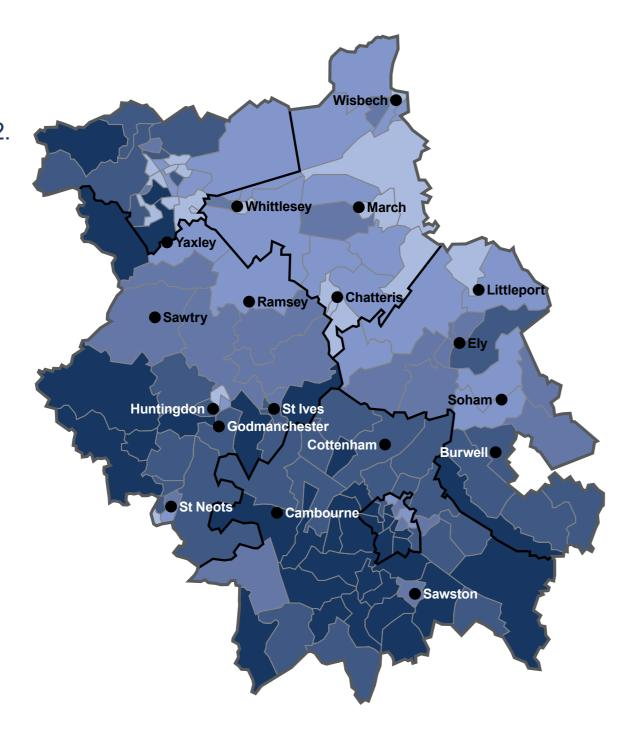
 \sim 35

For example, as set out in the Fenland Neighbourhood Planning Vision. AECOM. October 2010.

Participation of Local Areas (POLAR) quintile rating for the participation by young people in higher education, Cambridgeshire & Peterborough in 2012.



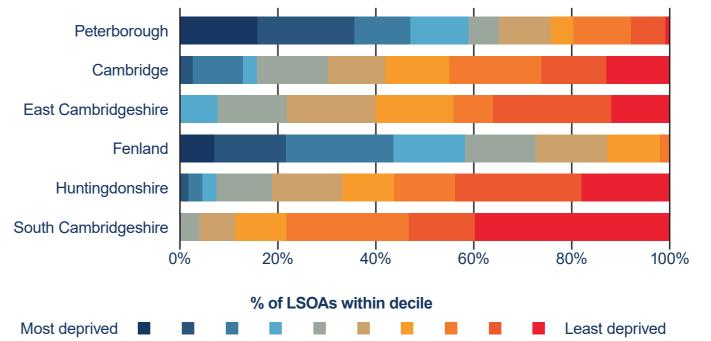
Source: Higher Education Funding Council for England: POLAR3 dataset 2012 (most recent)



MULTIPLE DEPRIVATION

The figure below visualises the district outcomes from the Indices of Multiple Deprivation (IMD) 2015. Fenland and Peterborough have a similar spread of deprived areas (coloured dark blue), followed by Cambridge and to a lesser extent, Huntingdonshire and East Cambridgeshire. South Cambridgeshire is the least deprived district.

DECILE FROM IMD 2015



Taking these measures collectively the main areas (by size of population¹) of deprivation and disadvantage in Cambridgeshire and Peterborough are:

- Central and north-east areas of Peterborough.
- North and eastern areas of Cambridge.
- Northern Fenland (centred on Wisbech).
- The Oxmoor area of Huntingdon.

A DNA chart depicting the percentage of LSOAs per district. This allows a comparison of the spread of multiple deprivation between districts.

¹ Based on the top 15 most deprived MSOA, populations are: 79,496 in Peterborough, 35,999 in Cambridge, 24,350 in Fenland and 8,877 in the Oxmoor area of Huntingdon.

ADDRESSING DEPRIVATION

For the purposes of this framework, it is important to understand where the Combined Authority's and its partners' actions can have a direct or indirect influence on addressing deprivation.

The most obvious issues in this regard relate to improvements in education, skills and training; provision of good quality, affordable housing; provision of employment space and opportunities through regeneration and growth; and connectivity through transport infrastructure, public transport services and high-speed broadband.

It is important to recognise the significance that 'soft infrastructure' also plays – the delivery of high quality schools at all age levels through to 16 to 19 year education, community infrastructure and facilities, and good public services also play a key role in tackling disadvantage and particularly in communities not sharing in overall properity levels. That is why the following strategic spatial objectives (11 & 12) reference the need to make investments that tackle deprivation, whatever form of infrastructure that be, and in ensuring that 'community' and 'cohesion' are integral in the design and delivery of new communities, and maximise the benefit from wider CA infrastucture delivery.

Furthermore, the quality of local environments and particularly provision of greenspace can have positive benefits for physical and mental health and wellbeing. Initiatives set out elsewhere in this framework will address a number of these issues, for example investment in affordable housing across the area and the work of the Connecting Cambridgeshire broadband programme.

The Combined Authority will, however, ensure that its investment decisions are informed by the need to address inequalities and tackle deprivation.

It has signalled this intent through recent strategic investment decisions, including:

- Developing the funding and business case for bringing forward a new university for Peterborough.
- Providing £6.5m funding for further feasibility work on the Wisbech Garden Town project.
- Funding studies to look into the feasibility of reopening the Wisbech to March rail line.
- Undertaking a strategic bus review across Cambridgeshire and Peterborough.
- Establishing a £7.2m "Health and Care Sector Progression Academy" in areas of deprivation.

The work of the Independent Economic Commission during 2017 and 2018 will provide a focal point for how economic growth can support greater equality.

Also, the Market Towns Masterplan initiative, piloted in St Neots, provides the opportunity for place-based initiatives to address economic and social disadvantage.

The market towns initiative will be rolled out to other towns in the area beginning in 2018.

Strategic Spatial Objective 11:

With regard to the spatial priorities identified in this plan, the Combined Authority will take a positive view of, and prioritise, investment that tackles deprivation and which increases sustainable, inclusive growth in disadvantaged areas of Cambridgeshire and Peterborough.

QUALITY CHARTER FOR GROWTH

The Cambridgeshire Quality Charter for Growth, developed by Cambridgeshire local authorities and partners, sets out the key principles that should form the basis of all new development¹.

It has proved a valuable tool for improving the quality of development outcomes throughout Cambridgeshire when its input has been sought. The Quality Charter is founded on the concept of four 'Cs':

- Community Places where people live out of choice and not necessity, creating healthy communities with a good quality of life.
- Climate Places that anticipate climate change in ways that enhance the desirability of the development and minimise environmental impact.
- Connectivity Places that are wellconnected enable easy access for all to jobs and services using sustainable modes.
- Character Places with distinctive neighbourhoods and where people create 'pride of place'.

The Combined Authority fully endorses these core principles of good development, not least because they reflect its own vision and spatial priorities for growth.

The Authority wishes, therefore, to ensure that the Quality Charter principles are embedded in new development across the area; and that there is a more explicit recognition of the need for growth to be inclusive.

Accordingly, the Authority is committed to reviewing the Charter to extend across Cambridgeshire and Peterborough.

The revised Charter will include a fifth 'C', Cohesion, to demonstrate how the existing principles will encompass inclusive growth.

Strategic Spatial Objective 12:

The Combined Authority will undertake a review of the Cambridgeshire Quality Charter for Growth so that it covers the whole of Cambridgeshire and Peterborough and addresses more fully the principles of cohesion and inclusive growth. It will seek the support of the local planning authorities to adopt the charter as guidance to inform current development and as an integral part of future local plans.

The issues and measures set out in this section will be reviewed as part of the development of this framework. In particular, further consideration will be given to how spatial planning can best address deprivation as part of a comprehensive strategy for inclusive growth.

¹ The Charter can be found here: http://urbed.coop/ projects/quality-charter-growth-cambridgeshire.

SECTION 5 WIDER SPATIAL CONTEXT AND WORKING WITH NEIGHBOURING AREAS

Cambridgeshire and Peterborough is bounded by county, district and unitary areas, each with its own unique characteristics. These include authorities in Lincolnshire, Norfolk, Suffolk, Essex, Hertfordshire, Bedfordshire and Northamptonshire.

More specifically, Peterborough has functional links with Lincolnshire and Rutland to the north, while a number of the market towns to the south and east, including Haverhill, Saffron Walden and Royston, have functional connections with Cambridge.

Strategic corridors are of particular importance in terms of connectivity and economic growth.

Many of these corridors are experiencing high growth and capacity constraints; but they also provide opportunities for establishing and growing economic connections between areas, including complementary approaches to growth sectors and clusters.

STRATEGIC CORRIDORS

Strategic corridors are of particular importance in terms of connectivity and economic growth. These include the A14, M11, A10, A11, A47 and A428; with other important connections provided by the A505 and A1307, and the West Anglia and East Coast rail lines.

Many of these corridors are experiencing high growth and capacity constraints; but they also provide opportunities for establishing and growing economic connections between areas, including complementary approaches to growth sectors and clusters.

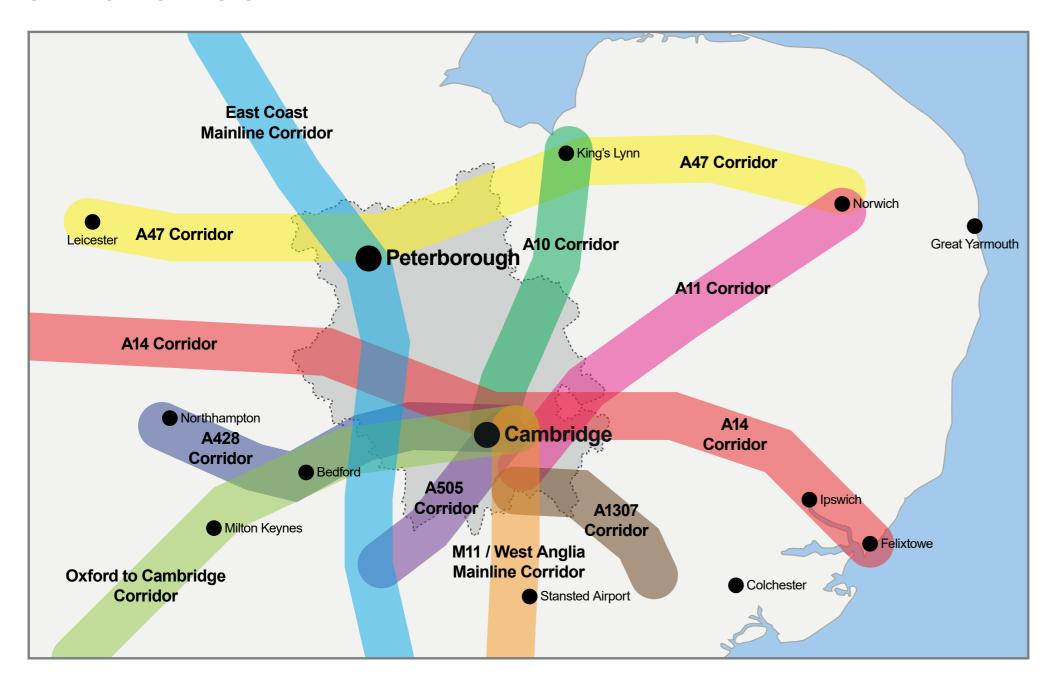
For example, the London Stansted
Cambridge corridor is a strategic economic
area with strong inter-connections through
clusters of industries, supply chains and
commuting patterns.

Industries range from high-tech digital and biomedical to logistical, resource recovery and food manufacturing. The area of over two million people is linked by the West Anglia rail line, the M11 and A10.

Other examples include the A11 corridor with opportunities for greater interaction between the agri-tech research at Norwich Research Park and the Cambridge biotech cluster.

Government support for the economic growth of the Cambridge, Milton Keynes and Oxford corridor through investment in strategic infrastructure and a collaborative approach provides significant opportunities for Cambridgeshire and Peterborough and its surrounding areas.

STRATEGIC CORRIDORS



HOUSING MARKET AREAS

The functional relationship between Cambridgeshire and Peterborough and its neighbouring areas is also recognised through Housing Market Areas (HMA).

Peterborough's HMA stretches north to encompass parts of Lincolnshire, whilst Cambridge's looks to the east and includes West Suffolk.

The Combined Authority, working with partners, will consider how these existing relationships can be developed, including better defining functional economic areas to inform the development of this framework.





 \downarrow

STRATEGIC PARTNERSHIPS

Strategic partnerships between local authorities and joint planning arrangements are being developed in neighbouring areas to Cambridgeshire and Peterborough in response to national objectives for additional homes, jobs and enhanced infrastructure.

The Norfolk local authorities have published a Strategic Planning Framework for the county. This includes recognition of the relationships with Cambridgeshire and Peterborough, particularly through strategic corridors.

As well as referring to the A11 corridor, the framework notes that the A47, directly or indirectly, affects all Norfolk's districts, parts of Suffolk, Cambridgeshire and Peterborough. The current limitations of the A47 act as a brake on economic growth, hindering investment, and adding to business and commuter costs.

Improvements to the road will unlock jobs, increase GVA and attract additional private investment along its full length. The Combined Authority will work actively with neighbouring authorities to achieve these objectives.

In 2013 the Suffolk authorities and partners published the Suffolk Growth Strategy, and this has been updated through the recent publication of the new Economic Strategy for Norfolk & Suffolk. These documents set out economic growth opportunities for the county and the need for supporting infrastructure.

The Suffolk authorities and partners are now considering their strategic approach to delivering these opportunities and securing the investment required to provide for their long-term growth and infrastructure needs."

To the south of Cambridgeshire, the North Essex authorities have prepared a joint strategic section of their Local Plans in order to plan comprehensively for the future of area.

This includes a commitment to meet the sub-region's housing, jobs and infrastructure requirements, including through the planning and delivery of three new Garden Communities at Colchester Braintree Borders, Tendring Colchester Borders and West of Braintree.

As part of its vision for the Cambridge, Milton Keynes and Oxford corridor the government has asked the local authorities in the corridor and the Combined Authority to propose how they will work together to ensure that planning for business and housing is coordinated with the delivery of strategic and local infrastructure.

These and other strategic initiatives provide an important opportunity for the Combined Authority and its constituent local authorities to work proactively with neighbouring areas.

Strategic Spatial Objective 13:

The Combined Authority will work with neighbouring authorities through their strategic partnerships and national initiatives to ensure a complementary, integrated approach to growth and to optimise investment opportunities to achieve mutually beneficial outcomes.

SECTION 6 NEXT STEPS: OPPORTUNITIES FOR DEVELOPING THE STRATEGIC SPATIAL FRAMEWORK TO 2050

A key aim for the Cambridgeshire and Peterborough Combined Authority is that economic output will double over the next 25 years, with an uplift in GVA from £22bn to over £40bn¹.

This is an ambitious target that will require a clear strategy, significant investment and an effective market response to ensure it is met. It will also require testing against the ability of the natural environment to accommodate this degree of growth. The Combined Authority has established an Independent Economic Commission, chaired by Dame Kate Barker, to advise on the baseline conditions and necessary measures to drive forward the achievement of this level of economic output

Working through the Commission and with the new Business Board, government and other partners, during 2018 the Authority will develop a Local Industrial Strategy that will set out a comprehensive approach to how it would be possible to realise the agreed economic growth levels. This will be an important part of the evidence to inform the next version of this spatial framework, which will be developed during 2018.

1 Cambridgeshire and Peterborough Devolution Deal.

March 2017.

Alongside this economic evidence, it is equally important to understand the demographic implications of future growth. Government proposals for a standard methodology for assessing housing need¹ are expected to be finalised and included in national guidance during 2018.

This, together with the necessary economic and environmental evidence, will be central to understanding the area's future growth needs and ambitions in terms of additional jobs, infrastructure and homes.

The Combined Authority is developing a range of other strategies which have a bearing on future growth outcomes. These include Housing and Investment strategies and a long-term Local Transport Plan.

It is particularly important that the spatial framework is developed alongside these plans and strategies to ensure a coherent and wellevidenced approach to future growth.

Working in partnership to secure sustainable growth outcomes will be critical to meeting the Combined Authority's ambitions. This includes through national initiatives such as the Cambridge, Milton Keynes and Oxford growth corridor and other strategic initiatives with neighbouring authorities.

This Phase 1 Cambridgeshire and Peterborough Strategic Spatial Framework provides a strong basis for delivering planned growth and moving to a longer-term development strategy for the area.

1 Planning for the right homes in the right places: consultation proposals. Department for Communities

BUILDING BLOCKS

The Combined Authority wishes to engage with its key partners and stakeholders in developing the strategic spatial framework to provide a longer term development strategy to 2050.

Set out below are some of the key principles for the area's future growth that could provide the building blocks for a spatial vision to 2050. These have been developed based upon engagement with stakeholders on the opportunities for the development of the framework to 2050, and will be subject to further engagement and discussion in the next phase of work.

- Embrace positively the need to build new homes, create jobs, and improve infrastructure – offering attractive homes, jobs and a high quality of life in a range of distinctive communities. The benefits of meeting the Combined Authority's ambitious economic growth target over this period will be apparent across the whole area, with a particular focus on improvements for the most deprived communities.
- Accommodate growth by providing new homes in sustainable locations, such as close to main centres of employment and potentially along key dedicated public **transport routes.** This will result in the development and enhancement of balanced and mixed communities with new homes of different sizes, types and affordability, as well as provision for specific groups, including older

people and people with disabilities. All development will reflect high quality architectural and urban design. The necessary infrastructure and community facilities and services will be provided as an integral element of new development.

- Be acknowledged as a world-leader in innovation, new technologies, and knowledge-based business and research, yet more diverse in its economy across the area, including the expansion of appropriatescale manufacturing and low carbon technologies, within and close to the main urban areas and at existing and new Enterprise Zones.
- Support the educational attainment and skills needed to realise the area's economic potential. In particular, the established and new universities in Cambridge and Peterborough will have maintained and enhanced their reputations at national and international level as providers of high quality education and training.

• Benefit from integrated transport

networks, including being served by frequent high quality public transport. There will be improved accessibility from homes to jobs and services by sustainable means, access to high quality routes for cycling and walking and good links to the countryside.

 Work with neighbouring authorities, Government, and other partners to develop strategic connections between areas. Through complementary economic and

industrial strategies and approaches; and provision of new strategic infrastructure and improvements to existing strategic transport corridors.

• Be an exemplar of low carbon living. efficient use of resources, sustainable development and green infrastructure. Founded on Peterborough's eco-cluster and environment capital aspirations. Cambridge's clean-tech cluster, the development of planned urban extensions and new

settlements, and the sustainable expansion

of market towns and district centres with

close links to village communities.

- Be outstanding in the conservation and enhancement of its urban, rural and historic environment. Including vibrant city centres, attractive market towns, spacious fen landscapes, river valleys and a high degree of biodiversity.
- Be well prepared for the impact of environmental change and well adapted to its effects. Through identifying the impact of growth and climate change on the area's natural capital, and so that investment in green and blue infrastructure, flood and water management, and water and energy efficiency seek to result in a net gain in natural capital.

and Local Government, September 2017.













