# Habitats Regulations Screening – Local Transport and Connectivity Plan



**Tresor Consulting** 



# Habitats Regulations Screening – Local Transport and Connectivity Plan

Prepared by: Prepared for:

Tresor Consulting for:

Steer Cambridgeshire and Peterborough Combined

28-32 Upper Ground Authority

London SE1 9PD

+44 20 7910 5000

www.steergroup.com 24150901

**Tresor Consulting** 



#### **Contents**

Exec	cutive Summary	I
1	Introduction	1
	Background	1
	Integrated Impact Assessment	1
2	The Updated Plan	3
	Background	3
	Vision and Objectives	3
3	Methodology	9
	Study Area	9
	In-combination Effects	12
4	Identification and Management of European Sites	19
5	Assessment of Likely Significant Effects	23
	Assessment of Policies	23
	Assessment of Projects	25
6	In-combination Effects	28
	Plans and Policies	28
	Projects	28
7	Conclusions	30
Figu	ures	
Figui	re 1 Processes within this Integrated Impact Assessment	1
Figui	re 2 LTCP Goals	4
Figui	re 3 European Sites within the Study Area	11
Tab		
Table	le 1 LTCP Objectives	4
	le 2 Comparison of LTP3 and LTCP Projects	
Table	le 3 Plans considered for in-combination effects	12



Table 4 Special Areas of Conservation and their key qualifying features	19
Table 5 Special Protection Areas and Ramsar sites and their key qualifying features	20
Table 6 Assessment of new LTCP Policies and identification of potential impacts	24
Table 7 Assessment of new LTCP Projects	25

### **Appendices**

A Habitats Regulations Assessment 2020

#### **Executive Summary**

Cambridgeshire and Peterborough Combined Authority is producing a revised Local Transport and Connectivity Plan (LTCP). Since the publication of the last Local Transport Plan in 2020 (2020 LTP), there have been several changes to local and national policy that meant this transport strategy needed to be revisited.

The revised vision reflects the importance of climate change and the need to level up the region in relation to health inequalities, social exclusion, and safety to ensure that the transport network provides enhanced access to opportunities that improve the quality of life for all. The LTCP will comprise a number of goals, objectives, policies and projects.

An Integrated Impact Assessment (IIA) is being undertaken as part of the LTCP development so that environmental and social impacts are identified and mitigated as the plan develops. The IIA will cover:

- Strategic Environmental Assessment, covering a range of environmental impacts
- Habitats Regulations Assessment which applies to sites which are internationally important for nature conservation.
- Community Impact Assessment which assesses social impacts such as health and equalities.

This Strategic Habitats Regulations Assessment has been prepared to inform of the implications of the updated LTCP on European Sites, as a requirement of Regulation 63 of the Conservation of Habitats and Species Regulations 2017.

An assessment is required under the Regulations for any proposed plan or project which may have a significant effect on one or more European sites or an impact of the plan which may affect the management of those sites. The purpose of the assessment is to determine whether or not the plan is likely to have significant effects on European sites.

13 European sites lie within the zone of influence of the LTCP and have been assessed to determine likely significant effects arising as a result of the implementation of the plan on any designated feature. A significant effect is determined as any deleterious effect on any designated feature which would cause that feature to be degraded to such a degree that the conservation objective of the European site is undermined.

The HRA screening for the previous 2020 LTP considered that the proposed Local Transport Plan, either alone or in-combination, is not likely to have a significant effect on any European site or their associated features. However, the potential impacts of projects brought through under the terms of the Local Transport Plan would also need to be assessed as their design progresses. Any likely significant effects arising from individual projects will be assessed and where required mitigation identified during the appropriate assessment implemented.

This screening focuses on changes to the updated LTCP and also concluded that the Local Transport Plan policies are unlikely to result in a likely significant effect on any European site or their associated features. However, likely significant effects could not be ruled out for the new Cambourne to Cambridge bus improvement project, either alone, or in-combination with the Bourn Airfield residential development. Like projects previously assessed, further HRA would be required as part of the planning application for the bus improvement project, when a preferred route option and design detail is known.

# 1 Introduction

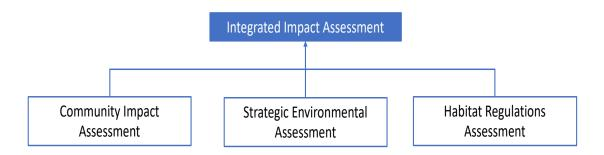
#### **Background**

- 1.1 The Combined Authority for Cambridgeshire and Peterborough (CPCA) is producing a revised Local Transport and Connectivity Plan (LTCP). Since the publication of the last Local Transport Plan in 2020 (2020 LTP), there have been several changes locally in Cambridgeshire and Peterborough; in addition to revised national policy that meant the transport strategy needed to be revisited. These changes include the recommendations of the Cambridgeshire and Peterborough Independent Commission on Climate; new carbon dioxide (CO²) and electric vehicle targets published by Government; policy development within the Oxford-Cambridge (OxCam) Arc; and the changes in travel caused by Covid-19.
- 1.2 An Integrated Impact Assessment (IIA) is being undertaken as part of the LTCP development. IIA combines several sustainability appraisal processes, so that environmental and social impacts are identified and mitigated as the plan develops. This Scoping Report represents the first stage of the IIA process.

#### **Integrated Impact Assessment**

1.3 The components of the IIA process for the LTCP are set out in Figure 1 below and each process is then briefly described.

Figure 1 Processes within this Integrated Impact Assessment.



#### **Habitats Regulation Assessment (HRA)**

1.4 This report represents 'Screening' for the HRA, undertaken under the Conservation of Habitats and Species Regulations 2017 (SI 2017/1012, known as the Habitats Regulations) for plans or projects which are not directly connected to the management of the site and would be likely to have a significant effect on a European Site designated for nature conservation. These comprise Special Protection Areas (SACs), Special Protection Areas (SPAs) and Ramsar sites. HRA can have up to three stages, not all need to be completed depending on the outcome at each stage:

- Stage 1, Screening to check if the proposal is likely to have a significant effect on the site's conservation objectives. If not, then the appropriate assessment or derogation stages are not required.
- Stage 2, Appropriate assessment to assess the likely significant effects of the proposal in more detail and identify ways to avoid or minimise any effects. Where significant effects on site integrity remain, Stage 3 is required.
- Stage 3, Derogation to consider if proposals that would have an adverse effect on a
   European site qualify for an exemption. There are three legal tests that need to be applied
   in order: there are no feasible alternative solutions that avoid damage or are less
   damaging to the site; the proposal needs to be carried out for imperative reasons of
   overriding public interest; and finally the necessary compensation measures can be
   secured.
- 1.5 A screening report was produced for the 2020 LTP and this identified 13 European sites within the zone of influence of the Plan. The screening concluded that there are no likely significant effects on any European site arising through adoption of the 2020 LTP either alone or in combination with other reasonably foreseeable plans and projects.
- 1.6 To update the HRA, this updated Screening Report focuses on:
  - Any additional European sites,
  - Whether the changes to policies and projects are likely to have a significant effect on any
    of the site's conservation objectives, and
  - Update to the plans and projects considered for in-combination effects.

#### **Purpose of the Report**

- 1.7 This report represents the first stage of the HRA process 'Screening'. This report is set out over the follow sections:
  - Section 2 provides and overview of the LTCP
  - Section 3 sets out the methodology for the HRA
  - Section 4 sets out European Sites considered and qualifying features for designation.
  - Section 5 determines whether there are any likely significant effects on Sites.
  - Section 6 reviews other plans and projects for in-combination effects on Sites.
  - Section 7 sets out the conclusions of the Screening.



# 2 The Updated Plan

#### **Background**

- 2.1 The new Local Transport and Connectivity Plan (LTCP) will aim to meet a range of challenges including on public health, accelerating carbon reduction, protecting the environment, the impact of Covid-19, access to jobs and education, reducing inequality and supporting economic growth.
- 2.2 The addition of 'Connectivity' to the title, recognises the increasing influence that the internet has on transport. Working and learning, accessing leisure and services, and seeing friends and family have been increasingly done from home, impacting journeys. The plan will also seek ways digital infrastructure can be improved to support these new ways of living.

#### **Vision and Objectives**

2.3 The revised vision reflects the importance of climate change and the need to level up the region in relation to health inequalities, social exclusion, and safety to ensure that our transport network provides enhanced access to opportunities that improve the quality of life for all. It is important that the work of the Combined Authority continues to develop its work in a compassionate, co-operative, and collaborative manner.

#### **LTCP Vision**

A transport network which secures a future in which the region and its people can thrive.

It must put improved public health at its core, it must help create a fairer society, it must respond to climate change targets, it must protect our environment and clean up our air, and it must be the backbone of sustainable economic growth in which everyone can prosper.

And it must bring a region of cities, market towns and very rural areas closer together.

It will be achieved by investing in a properly joined-up, net zero carbon transport system, which is high quality, reliable, convenient, affordable, and accessible to everyone. Better, cleaner public transport will reduce private car use, and more cycling and walking will support both healthier lives and a greener region. Comprehensive connectivity, including digital improvements, will support a sustainable future for our region's nationally important and innovative economy.

2.4 The LTCP comprises six goals and eleven objectives associated with as set out below:

**Figure 2 LTCP Goals** 



#### **Table 1 LTCP Objectives**

Goal	Objective	Objective Statement
Productivity	Housing	Support new housing and development to accommodate a growing population and workforce, and address housing affordability issues
Productivity	Employment	Connect all new and existing communities sustainably so all residents can easily access a good job within 30 minutes by public transport spreading the region's prosperity
Productivity	Business & Tourism	Ensure all our region's businesses and tourist attractions are connected sustainably to our main transport hubs, ports and airports
Productivity	Resilience	Build a transport network that is resilient and adaptive to human and environmental disruption, improving journey time reliability
Connectivity	Accessibility	Promote social inclusion through the provision of a sustainable transport network that is affordable and accessible for all
Connectivity	Digital	Communities are digitally connected, innovative technologies are supported and there is improved connectivity and mobility across the region.
Health	Health and Wellbeing	Provide 'healthy streets' and high-quality public realm that puts people first and promotes active lifestyles
Health	Air quality	Ensure transport initiatives improve air quality across the region to exceed good practice standards
Safety	Safety	Embed a safe systems approach into all planning and transport operations to achieve Vision Zero - zero fatalities or serious injuries
Environment	Environment	Deliver a transport network that protects and enhances our natural, historic and built environments
Climate	Climate change	Reduce emissions to 'net zero' by 2050 to minimise the impact of transport and travel on climate change

2.5 In addition to the previous policies aligned with the objectives in Error! Reference source not found., the LTCP will include new policies on connectivity and decarbonisation. These are currently still under development.

The LTCP includes several new projects. Some of the projects from the 2020 LTP are no longer included, either because they are now complete or have not progressed. **Error! Reference source not found.** below provides a comparison of projects in the two plans. It should be noted that some of the projects are being delivered by partners (e.g. Network Rail, National Highways).



Table 2 Comparison of LTP3 and LTCP Projects

Project type*	2020 LTP (no longer in LTCP)	In both 2020 LTP and LTCP	Projects new to LTCP	
Road	<ul> <li>A47 Junction 18 improvements</li> <li>A15 Paston Parkway Junction 22 to Glinton Roundabout</li> <li>Stanground Access – junction improvements and dualling (completed)</li> <li>North Westgate Redevelopment</li> <li>A47 Wansford to Sutton</li> <li>A16 Norwood Dulling</li> <li>Frank Perkins Parkway Junction 4 - 5 widening</li> <li>Hampton East Coast Main Line (ECML) Rail Crossing</li> <li>Oxford to Cambridge Expressway and A428 Dualling</li> <li>M11 'smart motorway'</li> <li>Additional M11 Park and Ride capacity</li> <li>Mill Road Railway Bridge Widening</li> <li>A1 Baldock – Brampton capacity improvements</li> <li>A1 Buckden roundabout capacity and safety improvements</li> <li>Safeguarding of a future A141 northern Huntingdon bypass alignment</li> <li>Huntingdon Third River Crossing</li> <li>Dualling of the A10 between the A142 Witchford Road and the A142 Angel Drove</li> <li>Queen Adelaide Road study</li> </ul>	<ul> <li>A47 Dualling</li> <li>A1 Wittering Improvement</li> <li>A1139 Fletton Parkway Junction 3 – 3A</li> <li>A505 Corridor Royston to Granta Park</li> <li>Coldhams Lane roundabout improvements</li> <li>Fengate Access Study - Phase 1 (Eastern Industries Access)</li> <li>Fengate Access Study – Phase 2 (University Access)</li> <li>King's Dyke Level Crossing</li> <li>March Area Transport Study (MATS)</li> <li>Wisbech Access Strategy</li> <li>St Ives A141 (previously Safeguarding of future A141 bypass and other improvements)</li> <li>A10 Ely to Cambridge</li> <li>A142/Lancaster Way roundabout and the A142/A10 ('BP') roundabouts</li> <li>A14 Junction 37 &amp; 38</li> <li>Junction 21 of the A15 Paston Parkway</li> <li>A1139 Fletton Parkway Junctions 3 and 3a</li> <li>A605 – Junction 68 (Lynchwood Capacity Improvements)</li> <li>A428 trunk road between the Black Cat roundabout on the A1</li> <li>A16 Norwood Improvements (A16 Norwood Dualling)</li> </ul>	No new highways projects	
Rail	<ul><li>Werrington Dive Under</li><li>Huntingdon to Peterborough Four Tracking</li></ul>	<ul><li>Cambridge South Station</li><li>Ely Area Capacity Enhancements</li></ul>	Snailwell Loop (stand-alone)	



	<ul> <li>Closure of level crossings</li> <li>A10 Foxton Level Crossing</li> <li>Newmarket to Cambridge Track Doubling</li> <li>Electrification of Rural Rail Routes</li> <li>Girton Interchange Improvements</li> <li>Cambridgeshire Rail Capacity Study</li> <li>Ely to Soham track doubling</li> </ul>	<ul> <li>Regeneration of Fenland Railway Stations</li> <li>Soham Station</li> <li>Wisbech Rail</li> <li>Peterborough Station Quarter</li> <li>Fenland Stations</li> <li>Cambridge South Station</li> <li>East / West Rail (including second Rail Station at St Neots)</li> <li>Newmarket West Chord (incl Snailwell Loop)</li> <li>Waterbeach Station Relocation</li> </ul>	
Public transport	<ul> <li>Sustainable Travel Improvements</li> <li>Cambridge Autonomous Metro (CAM)</li> <li>Rural Travel Hubs</li> <li>High quality bus network infrastructure, St Ives (Busway) to Huntingdon</li> <li>Bus access to North Ely development</li> </ul>	<ul> <li>Bus Reform Task Force</li> <li>Buses Reform</li> <li>Queensgate Bus Interchange</li> <li>Alconbury development</li> <li>Waterbeach Public Transport Improvements</li> <li>Cambridge South East Transport (previously part of CAM)</li> <li>Cambridge Eastern Access (previously East Cambridge – Better Public Transport)</li> </ul>	<ul> <li>ZEBRA - Zero Emission Buses</li> <li>Future Bus Network 2030</li> <li>Demand Responsive Transport</li> <li>Alternative bus station (HDC)</li> <li>Cambourne to Cambridge Better Public Transport Project</li> </ul>
Active travel	<ul> <li>Jesus Green Lock</li> <li>St Neots River Great Ouse cycle bridge</li> <li>St Neots northern link to Little Paxton</li> <li>Pedestrian and cycle bridge – Henley Way to Merivale Way</li> <li>Central March cycle bridge</li> <li>Chisholm Trail Phase 1</li> </ul>	<ul> <li>Active Travel Strategy and Schemes</li> <li>A1134 Coldham lane cycle improvements</li> <li>Green Wheel (previously Greenways)</li> <li>Fletton Quays Footbridge</li> <li>Crescent Bridge Pedestrian and Cycle Bridge</li> <li>Chisholm Trail Phase 2</li> </ul>	<ul> <li>E-scooter Trial and E-bikes</li> <li>Thorpe Wood cycleway</li> <li>First and last mile (including active travel)</li> </ul>

Digital				•	Digital Connectivity Strategy
Other	Longstanton Park and Ride Expansion Riverside Improvements Phase 2 between Priory Road and Stourbridge Common Mitigation of Local Impacts of Waterbeach Development Hartford transport interchange Wyton Airfield Access Improved parking and interchange facilities at Ely station Improved parking and access facilities at Littleport station Wisbech Garden Town feasibility studies	•	City Centre Transport Vision — Peterborough Milton and Histon Road Improvements Making Connections (building on Choices for Better Journeys) — Heavy Commercial Vehicle Strategy Market Towns Programme & Ramsey improvements Smart Cities Strategy — Peterborough North Westgate regeneration	•	EV Charging Schemes and Outcomes from AFVS 20 is plenty First and last mile (including freight)

<sup>\*</sup> Project type may include elements of other modes, for example public transport schemes may include active travel measures

# 3 Methodology

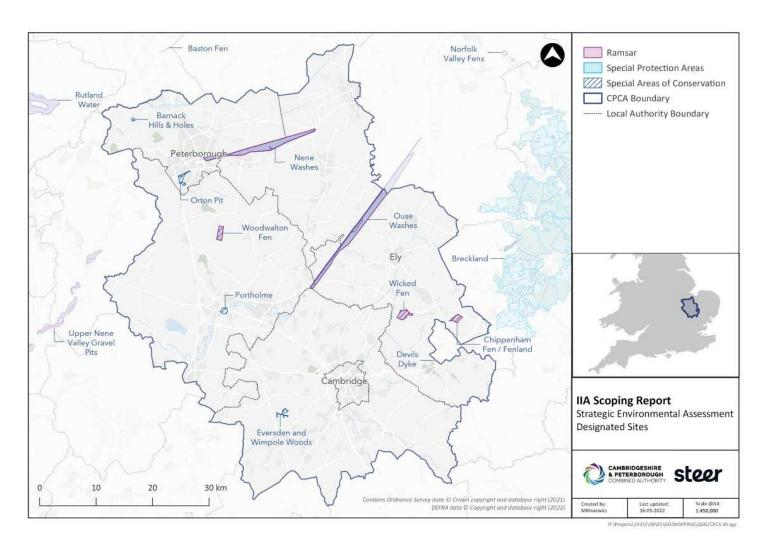
- 3.1 Screening is the first stage in the HRA process. It provides an assessment to determine whether the LTCP:
  - is directly connected with or necessary for the conservation management of the site;
  - whether there is likely to be s significant effect on a European site either alone or in combination with other proposals.
- 3.2 As the LTCP is not connected to the management of European sites, the Screening focuses on:
  - Identification of European sites, and in the LTCP's Zone of Influence (ZoI), which may be affected.
  - Review of sites' conservation objectives that may be affected.
  - Assess whether the LTCP is likely to have a significant effect on the conservation objectives of European Sites.
  - Where effects are not significant, identify whether there are any other plans or projects which could, in-combination with the LTCP, affect a site's conservation objectives.
- 3.3 As described in Section 1 above, it focuses on changes to the LTCP since the 2020 LTP, but includes the results of both assessments.

#### **Study Area**

- 3.1 The LTCP has the potential to impact ecological features such a habitats and/or species beyond the confines of the scheme area itself. The study area comprises the geographic area within which the Zone of Influence (ZoI) is likely to occur. A ZoI includes:
  - Areas where there is physical disturbance to European sites;
  - Areas where there will be land take and habitat removal which may have a direct or indirect impact on a key feature of a European site;
  - Areas where there is a risk of an impact on a watercourse which may result in an impact on a key feature of a European site; and
  - Areas where there is a risk of an increase in air, noise and light pollution which may have an impact on a key feature of on a European site.
- 3.2 The following zones have been adopted taking account of mobile species that live in a metapopulation that may occur outside of the LTCP territory but may still interact with the territory:
  - An area within 30km of the LTP territory for SACs or cSACs that are designated for bats;
  - An area within 20km of the LTP territory for SACs or cSACs designated for otters; and
  - An area within 2km of the LTP territory for SACs, cSACs, SPAs, pSPAs, and Ramsar Sites where key features do not include bat species or otters.

3.3 The above zones account for mobile species which have ranges well outside the boundary of the designated sites. The LTCP area and European sites within the study area are shown in Figure 3.

Figure 3 European Sites within the Study Area



#### **In-combination Effects**

- 3.4 The in-combination effects of other plans or projects have been identified from the following sources:
  - Other Transport Plans this includes the Regional Transport Strategy and Transport Plans for adjacent local authorities.
  - Local Development Plans this includes Plans for the local authorities within the CPCA.
  - Major projects These include proposed transport projects from the Regional Transport Strategy, projects under construction from the Highways England and Network Rail websites, and planning applications for major developments.
- 3.5 Table 3 sets out Plans considered for in-combination effects. Individual development projects are also listed in Appendix A, Section 8. Those that were considered in the 2020 LTP are shaded in blue, whereas new or updated plans are in white. The Table also summarises the outcome of any HRA undertaken to date.

Table 3 Plans considered for in-combination effects

Plans or Project	Description
Transport Plans	p escription
England's Economic Heartland Regional Transport Strategy <sup>1</sup>	<ul> <li>CPCA falls within the EEH Area and the LTCP will therefore have some alignment in relation to policies, projects and environmental targets. The Transport Strategy includes a five-point Action Plan:</li> <li>Focus on decarbonising our transport system by harnessing innovation and supporting solutions which in themselves create green economic opportunities.</li> <li>Promote investment in digital infrastructure as a means of improving connectivity.</li> <li>Use the delivery of strategic public transport schemes – such as East West Rail, the Cambridgeshire Autonomous Metro and Milton Keynes Mass Rapid Transit – as the catalyst for a shift towards lower carbon modes of travel.</li> <li>Champion increased investment in active travel and shared transport to improve local connectivity to ensure that everyone can realise their potential.</li> <li>Continue to ensure the needs of the freight and logistics sector are met whilst lowering its environmental impact.</li> <li>The following corridors and projects from the Strategy apply:</li> <li>East West Rail: Bedford to Cambridge/ Cambridge to Ipswich</li> <li>A1(M) East of England</li> <li>Felixstowe to Nuneaton enhanced capacity for rail freight</li> <li>Improved connectivity London-Bishops Stortford-Cambridge Corridor</li> <li>Details and potential locations of projects for implementing the EEH Transport Strategy have not been developed and will follow as part of implementation. Through screening for potential impacts, it was not possible to categorically demonstrate that the EEH Transport Strategy</li> </ul>

<sup>&</sup>lt;sup>1</sup> https://www.englandseconomicheartland.com/our-work/our-strategy/



	will not have any impacts upon European sites. Each individual plan and / or project will need to be subject to an Appropriate Assessment prior to consent and there will be the required level of scrutiny at this stage to protect the European sites <sup>2</sup> .
Norfolk Local Transport Plan 4, 2021-2036 <sup>3</sup>	The Plan includes a Strategy, including plans, policies and programmes on transport and transport infrastructure and Implementation Plan detailing proposals. The Strategy has seven objectives: Embracing the future; Delivering a sustainable Norfolk; Enhanced connectivity; Enhancing Norfolk's quality of life; Increasing accessibility; Improving transport safety; and A well-managed and maintained transport network. Through HRA screening for potential likely significant effects, it has not been possible to categorically demonstrate that the LTP4 Strategy will not have any adverse effects upon Habitats Sites.  A number of policies have been screened-out at this stage due to their nugatory or beneficial effects on Habitats Sites, but other policies have been screened-in for their further consideration in an appropriate assessment. These policies are related primarily to the proposed new infrastructure or improvement schemes, many for which limited information is currently available.  The LTP4 Strategy is published at a strategic level, as a result for some policies there is insufficient detail to enable a more in-depth analysis to the degree required for Appropriate Assessment. Further, detailed assessment through Appropriate Assessment is considered necessary at a project-level and on a case-by-case basis.
Suffolk Local Transport Plan 2011-2036 <sup>4</sup>	<ul> <li>The policy themes of the plan are:</li> <li>Maintaining (and in the future improving) our transport networks;</li> <li>Tackling congestion;</li> <li>Improving access to jobs and markets; and</li> <li>Encouraging a shift to more sustainable travel patterns.</li> <li>The accompanying HRA predicts a likely significant effect due to habitat loss, disturbance of birds and pollution (Brandon bypass and Breckland SPA). Mitigation measures proposed in the HRA to counter these impacts have been adopted into the LTP, primarily the requirement for project level HRA.<sup>5</sup></li> </ul>
Hertfordshire Local Transport Plan 2018- 2031 <sup>6</sup>	The Plan has the following objectives:  Improve access to international gateways and regional centres outside Hertfordshire;  Enhance connectivity between urban centres in Hertfordshire;

<sup>&</sup>lt;sup>2</sup> WSP, June 2020, Information to inform Habitats Regulations Screening: <a href="https://eeh-prod-media.s3.amazonaws.com/documents/App\_G\_Info\_to\_inform\_habitats\_regulations\_screening\_PAS.pdf">https://eeh-prod-media.s3.amazonaws.com/documents/App\_G\_Info\_to\_inform\_habitats\_regulations\_screening\_PAS.pdf</a>

<sup>&</sup>lt;sup>6</sup> Hertfordshire County Council: <a href="https://www.hertfordshire.gov.uk/services/recycling-waste-and-environment/planning-in-hertfordshire/transport-planning/local-transport-plan.aspx">https://www.hertfordshire.gov.uk/services/recycling-waste-and-environment/planning-in-hertfordshire/transport-planning/local-transport-plan.aspx</a>



<sup>&</sup>lt;sup>3</sup> Norfolk County Council: <a href="https://www.norfolk.gov.uk/what-we-do-and-how-we-work/policy-performance-and-partnerships/policies-and-strategies/roads-and-travel-policies/local-transport-plan">https://www.norfolk.gov.uk/what-we-do-and-how-we-work/policy-performance-and-partnerships/policies-and-strategies/roads-and-travel-policies/local-transport-plan</a>

<sup>&</sup>lt;sup>4</sup> Suffolk County Council: <a href="https://www.norfolk.gov.uk/what-we-do-and-how-we-work/policy-performance-and-partnerships/policies-and-strategies/roads-and-travel-policies/local-transport-plan">https://www.norfolk.gov.uk/what-we-do-and-how-we-work/policy-performance-and-partnerships/policies-and-strategies/roads-and-travel-policies/local-transport-plan</a>

<sup>&</sup>lt;sup>5</sup> https://www.suffolk.gov.uk/assets/Roads-and-transport/public-transport-and-transport-planning/LTP-Strategic-HRA.pdf

Control Radfordshire	<ul> <li>Improve accessibility between employers and their labour markets;</li> <li>Enhance journey reliability and network resilience across Hertfordshire;</li> <li>Enhance the quality and vitality of town centres;</li> <li>Preserve the character and quality of the Hertfordshire environment;</li> <li>Reduce carbon emissions;</li> <li>Make journeys and their impact safer and healthier; and</li> <li>Improve access and enable participation in everyday life through transport</li> <li>The HRA concluded that the LPT4 Strategy would not have an adverse effect on the integrity of the Natura 2000 network, either alone or incombination with other plans and projects. However, it was not possible to rule out adverse effects on the Lee Valley SPA/ Ramsar as a result of rail improvements on the West Anglia Mainline and A414 Rapid Bus Transit due to insufficient detail on these projects<sup>7</sup>.</li> </ul>
Central Bedfordshire Local Transport Plan 3 2011-2026 <sup>8</sup>	<ul> <li>The Local Transport Plan sets out the Council's aims and objectives to 2026. The Plan has the following objectives:</li> <li>Increase the ease of access to employment by sustainable modes;</li> <li>Reduce the impact of commuting on local communities;</li> <li>Increase the number of children travelling to school by sustainable modes of transport;</li> <li>Improve access to healthcare provision;</li> <li>Ensure access to food stores and other local services particularly in local and district centres;</li> <li>Enable access to a range of leisure, cultural and tourism facilities for residents and visitors alike by a range of modes of transport;</li> <li>Enable the efficient and reliable transportation of freight;</li> <li>Encourage the movement of freight by sustainable modes;</li> <li>Minimise the negative impacts of freight trips on local communities; and</li> <li>Reduce the risk of people being killed or seriously injured.</li> <li>The accompanying HRA does not identify any likely significant effects on European sites.</li> </ul>
My Journey - Bedford Local Transport Plan 2011-2021 <sup>9</sup>	<ul> <li>The plan has the following objectives:</li> <li>To provide a reliable and efficient transport system, in order to support a strong local economy and facilitate sustainable growth;</li> <li>To deliver improvements that encourage a reduction in transport emissions and greenhouse gases, in order to tackle climate change and develop a low carbon community capable of adapting to the impacts of climate change;</li> </ul>

<sup>&</sup>lt;sup>9</sup> Bedford Borough Council: <u>https://www.bedford.gov.uk/parking-roads-and-travel/strategies-and-projects/local-transport-plan/</u>



<sup>&</sup>lt;sup>7</sup> LUC, Sept 2016, Habitats Regulations Assessment for Hertfordshire LTP4: https://www.hertfordshire.gov.uk/media-library/documents/highways/transport-planning/local-transport-plan-live/ltp4-hra-2018.pdf

<sup>&</sup>lt;sup>8</sup> Central Bedfordshire Council: https://www.centralbedfordshire.gov.uk/info/55/transport\_roads\_and\_parking/596/transport\_strategy

	<ul> <li>To promote greater equality of opportunity by providing opportunities for all residents to access key services and facilities;</li> <li>To contribute to better safety, security and health by reducing death, injury or illness from transport and promoting travel modes that are beneficial to health;</li> <li>To encourage and support a sustainable transport system that contributes to a healthy natural and urban environment; and</li> <li>To gain a better understanding of travel behaviour in and out of the Borough, in order to make informed decisions on how people can be encouraged to make "smarter" sustainable travel choices.</li> <li>The HRA states that the LTP3 will not have significant effects on the European Sites considered either alone or in combination with other plans and policies identified. The screening report does identify minor potential for impacts to adversely effect European Sites. Where this is the case however, impacts are not regarded to be significant or are not caused or notably enhanced by the policies of the LTP3<sup>10</sup>.</li> </ul>
Northamptonshire Transportation Plan 2011-2026 <sup>11</sup>	<ul> <li>The plan has six strategic aims:</li> <li>Fit for the Future – creating a transport system that supports and encourages growth and plans for the future impacts of growth, whilst successfully providing benefits for the County;</li> <li>Fit for the Community – through the transport system help to maintain and create safe, successful, strong, cohesive and sustainable communities where people are actively involved in shaping the places where they live;</li> <li>Fit to Choose – ensuring that the people of Northamptonshire have the information and the options available to them to be able to choose the best form of transport for each journey that they make;</li> <li>Fit for Economic Growth – creating a transport system that supports economic growth, regeneration and a thriving local economy and successfully provides for population and business growth;</li> <li>Fit for the Environment – to deliver a transport system that minimises and wherever possible reduces the effect of travel on the built, natural and historic environment; and</li> <li>Fit for Best Value - being clear about our priorities for investment and focusing on value for money by prioritising what we spend money on and how it can be beneficial for the county as a whole and search for alternative sources of funding.</li> <li>No HRA record available online.</li> </ul>
Moving Rutland Forward: Local Transport Plan 4 2018-2036 <sup>12</sup>	<ul> <li>The plan has been developed with the following vision:</li> <li>To facilitate delivery of sustainable population and economic growth;</li> <li>To meet the needs of our most vulnerable residents; and</li> <li>To support a high level of health and wellbeing (including combating rural isolation).</li> </ul>

<sup>&</sup>lt;sup>10</sup> Bedfordshire Council, January 2011, Habitats Regulations Assessment Screening: https://centralbedfordshire.app.box.com/s/t1toahx2x1mucogpl1e2mkqg74hq5mun

<sup>&</sup>lt;sup>12</sup> Rutland County Council: <a href="https://www.rutland.gov.uk/my-community/transport/transport-strategy/">https://www.rutland.gov.uk/my-community/transport/transport-strategy/</a>



<sup>&</sup>lt;sup>11</sup> Northamptonshire Highways: <u>https://www.northamptonshire.gov.uk/councilservices/northamptonshire-highways/transport-plans-and-policies/Pages/local-transport-plan.aspx</u>

#### Lincolnshire Local Transport Plan 2013-2023<sup>13</sup>

The accompanying HRA does not identify any likely significant effects on European sites.

The plan has the following objectives:

- To assist the sustainable economic growth of Lincolnshire, and the wider region, through improvements to the transport network;
- To improve access to employment and key services by widening travel choices, especially for those without access to a car;
- To make travel for all modes safer and, in particular, reduce the number and severity of road casualties;
- To maintain the transport system to standards which allow safe and efficient movement of people and goods;
- To protect and enhance the built and natural environment of the county by reducing the adverse impacts of traffic, including Heavy Goods Vehicles (HGVs);
- To improve the quality of public spaces for residents, workers and visitors by creating a safe, attractive and accessible environment;
- To improve the quality of life and health of residents and visitors by encouraging active travel and tackling air quality and noise problems; and
- To minimise carbon emissions from transport across the county. The HRA screening process noted that possible significant impacts could arise from some specific schemes or projects implemented in accordance with the LTP4. There is also potential for multiple plans to have incombination effects with schemes implemented in accordance with the LTP4. Because of this uncertainty, the potential for schemes to affect Natura 2000 sites included within the HRA should be considered again when carrying out further HRA work at the project level or when preparing more detailed lower tier plans.

#### **CPCA Local Plans**

Peterborough Local Plan, 2019<sup>14</sup> (to 2036)

The Plan contains the most appropriate planning policies for the growth and regeneration of Peterborough and the surrounding villages up to 2036. It has a number of overarching objectives from the sustainability appraisal process.

Where there is a major development proposal which requires its own (on-site and/or off-site) infrastructure, and the proposal is subject to Environmental Impact Assessment (EIA) and/or project level Appropriate Assessment under the Habitats Regulations, the council will require the developer to consider the likely effects of the development and all of its supporting infrastructure as a whole, so that potential in-combination effects can be fully assessed before any decisions are taken.

Cambridge Local Plan, 2018<sup>15</sup> (to 2031)

The local plan sets out the way the City will meet the development needs of Cambridge to 2031. Over that time the city has plans to grow significantly; supporting the nationally important economic contribution the city makes and the factors that are inseparable from that success, seen in the exceptional quality of life and place that Cambridge benefits

<sup>&</sup>lt;sup>15</sup> Cambridge City Council: <a href="https://www.cambridge.gov.uk/local-plan-2018">https://www.cambridge.gov.uk/local-plan-2018</a>



<sup>&</sup>lt;sup>13</sup> Lincolnshire County Council: <a href="https://www.lincolnshire.gov.uk/directory-record/61695/local-transport-plan">https://www.lincolnshire.gov.uk/directory-record/61695/local-transport-plan</a>

<sup>&</sup>lt;sup>14</sup> Peterborough City Council: <a href="https://www.peterborough.gov.uk/council/planning-and-development/planning-policies/local-development-plan">https://www.peterborough.gov.uk/council/planning-and-development/planning-policies/local-development-plan</a>

	from. The policies of the plan set out how we will meet the important development needs that must be accommodated, but also how we intend to protect this special city's outstanding heritage and environmental assets.  (See below for HRA)
South Cambridgeshire Local Plan, 2018 <sup>16</sup>	The Local Development Framework was subject to an HRA screening and found to have no likely significant impact on a Natura site or a Ramsar site. There are in addition four Area Actions Plans within the LDF that provide guidance for major development areas within the district, two of which were carried out jointly with Cambridge City Council. All four Action Plans were subject to an HRA and found not to impact on a Natura site or a Ramsar site.
Greater Cambridge Local Plan (ongoing) <sup>17</sup>	Cambridge City Council and South Cambridgeshire District Council once completed will create a joint approach to planning and building in Greater Cambridge to 2041. Consultation to date includes a Call for Sites and sites for potential new infrastructure, evidence base, strategic options and sustainability appraisal. HRA is still under development.
East Cambridgeshire Local Plan, 2015 and Review <sup>18</sup> (to 2031)	The Council is undertaking a Single-Issue Review of the East Cambridgeshire Local Plan 2015. The review re-examines the appropriate level of housing growth, to ensure there is sufficient housing land supply, the majority of the Local Plan 2015 will not be amended. The screening found that the majority of policies in the Plan were unlikely to have a significant effect on Natura 2000 sites alone. However, the screening identified a small number of policies and a number of site allocations (for housing, employment, mixed-use and leisure development) where there is potential for likely significant adverse effects on the integrity of Natura 2000 sites, and so these were considered in more detail as part of Stage 2 Appropriate Assessment. Following further consideration, the Appropriate Assessment concludes that the identified impacts of the East Cambridgeshire Local Plan are unlikely to be significant, alone or in combination with other plans or projects <sup>19</sup> .
Huntingdonshire Local Plan, 2019 <sup>20</sup> (to 2036)	The Local Plan identifies key areas of land for development and includes policies against which all planning applications are considered. A holistic approach to social, economic and environmental issues lies at the core of

<sup>&</sup>lt;sup>16</sup> South Cambridgeshire District Council: <a href="https://www.scambs.gov.uk/planning/local-plan-and-neighbourhood-planning/the-adopted-development-plan/south-cambridgeshire-local-plan-2018/">https://www.scambs.gov.uk/planning/local-plan-and-neighbourhood-planning/the-adopted-development-plan/south-cambridgeshire-local-plan-2018/</a>

<sup>&</sup>lt;sup>20</sup> Huntingdonshire District Council: <a href="https://www.huntingdonshire.gov.uk/planning/new-local-plan-to-2036/">https://www.huntingdonshire.gov.uk/planning/new-local-plan-to-2036/</a>



<sup>&</sup>lt;sup>17</sup> Cambridge City Council and South Cambridgeshire District Council <a href="https://www.greatercambridgeplanning.org/emerging-plans-and-guidance/greater-cambridge-local-plan/#a1">https://www.greatercambridgeplanning.org/emerging-plans-and-guidance/greater-cambridge-local-plan/#a1</a>

<sup>&</sup>lt;sup>18</sup> East Cambridgeshire District Council: <a href="https://www.eastcambs.gov.uk/local-development-framework/east-cambridgeshire-local-plan-2015">https://www.eastcambs.gov.uk/local-development-framework/local-plan-review</a>

<sup>&</sup>lt;sup>19</sup> ECDC, Habitats Regulations Assessment, East Cambridgeshire Local Plan: <a href="https://www.eastcambs.gov.uk/sites/default/files/HRA%20Appropriate%20Assessment%20Post%20">https://www.eastcambs.gov.uk/sites/default/files/HRA%20Appropriate%20Assessment%20Post%20</a> <a href="mailto:Submission%20Local%20Plan%20-%20published%2015.6.18.pdf">Submission%20Local%20Plan%20-%20published%2015.6.18.pdf</a>

	the Local Plan reflecting the presumption in favour of sustainable development.  The AA concludes that, provided the wastewater treatment works can prevent further phosphates entering the River Great Ouse, the Plan will not have adverse effects on site integrity of any European site <sup>21</sup> .
Fenland Local Plan, May 2014 (to 2031) and Emerging Local Plan (to 2040) <sup>22</sup>	Once adopted, the new Local Plan will replace the current Fenland Local Plan. Consultation has been undertaken to date includes Issues and Options Document, a call for sites, nominations for Local Green Spaces and Sustainability Appraisal Scoping Report.  The conclusions for HRA for the adopted Plan, considered it to be acceptable in terms of not resulting in harm to protected habitats. This conclusion was primarily driven by the fact that the growth, in general terms, is strongly directed to the four main market towns which are generally a significant distance from protected sites. There was previous uncertainty regarding residential growth noth of Whittlesey and potential for significant effects on the Nene Washes especially as a result of the potential for increased recreational use, however this growth was subsequently removed from the Plan <sup>23</sup> .

3.17 Projects which have been identified for screening are in Table 12 of Appendix A.



<sup>&</sup>lt;sup>21</sup> Bodsey Ecological Limited, May 2107, Huntingdonshire Local Plan Habitats Regulations Assessment: <a href="https://www.huntingdonshire.gov.uk/media/2684/habitats-regulations-assessment-2017.pdf">https://www.huntingdonshire.gov.uk/media/2684/habitats-regulations-assessment-2017.pdf</a>

<sup>&</sup>lt;sup>22</sup> Fenland District Council: <a href="https://www.fenland.gov.uk/media/12064/Fenland-Local-Plan---Adopted-2014/pdf/Fenland\_Local\_Plan-Adopted\_2014.pdf">https://www.fenland.gov.uk/media/12064/Fenland-Local-Plan---Adopted\_2014.pdf</a> and <a href="https://fenland.gov.uk/newlocalplan">https://fenland.gov.uk/newlocalplan</a>

<sup>&</sup>lt;sup>23</sup> Fenland District Council, Sept 2013, Fenland Core Strategy Habitats Regulations Assessment: <a href="https://fenland.gov.uk/media/8576/CD005-Screening-HRA-update-Sept-13-vfinal/pdf/CD005-Screening-HRA-update-Sept-13-vfinal/pdf/CD005-Screening-HRA-update-Sept-13-vfinal/pdf?m=637269477865070000</a>

# 4 Identification and Management of European Sites

4.1 European sites within the study area are shown in Figure 3 above. These remain the same as those considered for the 2020 LTP and no new sites have been designated. Sites and their qualifying features are set out in Table 4 and Table 5 below. Table 7, Appendix A sets out the management status of sites. Table 5 Special Protection Areas and Ramsar sites and their key qualifying features

**Table 4 Special Areas of Conservation and their key qualifying features** 

Special Area of Conservation	Annex I habitats that are a primary reason for selection of this site	Annex I habitats present as a qualifying feature, but not a primary reason for selection of this site	Annex II species that are a primary reason for selection of this site	Annex II species present as a qualifying feature, but not a primary reason for site selection	Location in relation to the Plan
Ouse Washes			Spined loach ( <i>Cobitis</i> taenia)		Within the Plan boundary
Nene Washes			Spined loach (Cobitis taenia)		Within the Plan boundary
Orton Pit	Hard oligo-mesotrophic waters with benthic vegetation of Chara spp		Great Crested Newt (Triturus cristatus)	-	Within the Plan boundary
Fenland	Molinia meadows on calcareous, peaty or clayey-silt-laden soils ( <i>Molinion caeruleae</i> ) Calcareous fens with <i>Cladium</i>			Spined loach (Cobitis taenia) Great crested newt (Triturus cristatus)	Within the Plan boundary

	mariscus and species of the Caricion davallianae.		
Portholme	Lowland hay meadows (Alopecurus pratensis, Sanguisorba officinalis)		Within the Plan boundary
Devils Dyke	Semi-natural dry grasslands and scrubland facies on calcareous substrates (Festuco-Brometalia) (*important orchid sites)		On the boundary of the Plan Area
Eversden and Wimpole Woods		Barbastelle bats - (Barbastella barbastellus)	Within the Plan boundary
Barnack Hills and Holes	Semi-natural dry grasslands and scrubland facies on calcareous substrates (Festuco-Brometalia) (* important orchid sites)		Within the Plan boundary

#### Table 5 Special Protection Areas and Ramsar sites and their key qualifying features

Special Protection Area and Ramsar Site	Key qualifying features	Location in relation to the Plan
Nene Washes SPA and Ramsar	The site supports an important assemblage of nationally rare breeding birds. In addition, a wide range of raptors occur through the year.  The site also supports several nationally scarce plants, and two vulnerable and two rare British Red Data Book invertebrate species have been recorded.  Species/populations occurring at levels of international importance. Species with peak counts in winter:  Tundra swan ( <i>Cygnus columbianus bewickii</i> ), NW Europe 694 individuals, representing an average of 2.3% of the population (5-year peak mean 1998/9-2002/3)	Within the Plan boundary

Ouse Washes SPA and Ramsar	The site is one of the most extensive areas of seasonally-flooding washland of its type in Britain.  The site supports several nationally scarce plants, including small water pepper ( <i>Polygonum minus</i> ), whorled	Within the Plan boundary
	water-milfoil (Myriophyllum verticillatum), greater water parsnip (Sium latifolium), river water-dropwort	
	(Oenanthe fluviatilis), fringed water-lily (Nymphoides peltata), long-stalked pondweed (Potamogeton praelongus),	
	hair-like pondweed ( <i>Potamogeton trichoides</i> ), grass-wrack pondweed ( <i>Potamogeton compressus</i> ), tasteless	
	water-pepper ( <i>Polygonum mite</i> ) and marsh dock Rumex palustris. Invertebrate records indicate that the site holds	
	relict fenland fauna, including the British Red Data Book species large darter dragonfly ( <i>Libellula fulva</i> ) and the rifle beetle ( <i>Oulimnius major</i> ).	
	The site also supports a diverse assemblage of nationally rare breeding waterfowl associated with seasonally-	
	flooding wet grassland.	
	Assemblages of international importance:	
	Species with peak counts in winter: 59,133 waterfowl (5-year peak mean 1998/99-2002/2003)	
	Species/populations occurring at levels of international importance	
	Species with peak counts in winter:	
	Tundra swan (Cygnus columbianus bewickii), NW Europe 1,140 individuals, representing an average of 3.9% of the	
	population (5-year peak mean 1998/9-2002/3)	
	Whooper swan ( <i>Cygnus cygnus</i> ), Iceland/UK/Ireland 653 individuals, representing an average of 3.1% of the	
	population (5-year peak mean 1998/9-2002/3)	
	Eurasian wigeon ( <i>Anas penelope</i> ), NW Europe 22,630 individuals, representing an average of 1.5% of the population (5-year peak mean 1998/9-2002/3)	
	Gadwall ( <i>Anas strepera</i> ), NW Europe 438 individuals, representing an average of 2.5% of the GB	
	population (5-year peak mean 1998/9-2002/3)	
	Eurasian teal ( <i>Anas crecca</i> ), NW Europe 3,384 individuals, representing an average of 1.7% of the GB population	
	(5-year peak mean 1998/9-2002/3)	
	Northern pintail (Anas acuta), NW Europe 2,108 individuals, representing an average of 3.5% of the population (5-	
	year peak mean 1998/9-2002/3)	
	Northern shoveler (Anas clypeata), NW & C Europe 627 individuals, representing an average of 1.5% of the	
	population (5-year peak mean 1998/9-2002/3)	
Upper Nene Gravel	Assemblages of international importance: Species with peak counts in winter: 23,821 individual water birds (5-	3.5 km West of the Plan
Pits	year peak mean 1999/2000 – 2003/04)	boundary
	Species/populations occurring at levels of international importance	
	Species with peak counts in winter:	
	Mute swan ( <i>Cygnus olor</i> ) 629 individuals – wintering 5-year peak mean 1999/2000 – 2003/04 1.7% Britain	

	Gadwall ( <i>Anas Strepera</i> ) 773 individuals – wintering 5-year peak mean 1999/2000 – 2003/04 2.0% strepera, NW Europe (breeding)	
Wood Walten Fen Ramsar (part of Fenland SAC)	The site is within an area that is one of the remaining parts of East Anglia which has not been drained. The fen is near natural and has developed where peat-digging took place in the 19th Century. The site has several types of open fen and swamp communities.  The site supports two species of British Red Data Book plants, fen violet, ( <i>Viola persicifolia</i> ) and fen wood-rush ( <i>Luzula pallidula</i> ). Woodwalton also supports a large number of wetland invertebrates including 20 British Red Data Book species. Aquatic beetles, flies and moths are particularly well represented.	Within the Plan boundary
Chippenham Fen (part of Fenland SAC)	A spring-fed calcareous basin mire with a long history of management, which is partly reflected in the diversity of present-day vegetation.  The invertebrate fauna is very rich, partly due to its transitional position between Fenland and Breckland. The species list is very long, including many rare and scarce invertebrates characteristic of ancient fenland sites in Britain.  The site supports diverse vegetation types, rare and scarce plants. The site is the stronghold of Cambridge milk parsley (Selinum carvifolia).	Within the Plan boundary
Wicken Fen (part of Fenland SAC)	One of the most outstanding remnants of the East Anglian peat fens. The area is one of the few which has not been drained. Traditional management has created a mosaic of habitats from open water to sedge and litter fields.  The site supports one species of British Red Data Book plant, fen violet ( <i>Viola persicifolia</i> ), which survives at only two other sites in Britain. It also contains eight nationally scarce plants and 121 British Red Data Book invertebrates.	Within the Plan boundary
Breckland	The site qualifies under Article 4.1 of t Directive (79/409/EEC) as it is used regularly by 1.0% or more of the Great Britain populations of 1km east. the following species listed in Annex I in any season:  Stone curlew (Burhinus oedicnemus) 115 pairs – breeding 5 year mean (1994 – 98) 60.1% GB  Nightjar (Caprimulgus europaeus) 415 males – breeding Count as at 1998 12.2% GB  Woodlark (Lullula arborea) 430 pairs – breeding Count as at 1997 28.7% GB	1km east of Plan boundary



# 5 Assessment of Likely Significant Effects

- 5.1 Potential effects arising from transport policies and projects comprise:
  - Habitat loss including loss of breeding, foraging and resting sites
  - Habitat fragmentation including changes to habitat structure and function
  - Wildlife casualties due to increased frequency of traffic
  - Disturbance and/or displacement of species due to increased frequency of traffic, pedestrians (and dogs), cyclists.
  - Air pollution for designated sites within 200m
  - Noise and vibration
  - Artificial lighting
  - Water pollution
  - Contamination

#### **Assessment of Policies**

- 5.2 The majority of policies remain the same as within LTP3, the assessment of these policies is presented in Table 8, Appendix A. In isolation, the following policies were considered to have the potential for adverse effects on European sites due to the effects of their implementation:
  - Invest in our highway network to improve accessibility;
  - Support improvements to our transport infrastructure to enable efficient access for freight travelling to Felixstowe and Harwich, particularly by rail;
  - Support the region's visitor economy through efficient passenger connectivity at Harwich;
  - Improving connectivity to international gateways and larger centres;
  - Invest in our rail and highway networks to allow our firms, organisations and workers to trade and travel easily across the country and abroad;
  - To improve access to the green spaces for all;
  - Explore options to expand the rail network to link to new settlements, corridors and growth areas;

Habitats Regulations Screening – Local Transport and Connectivity Plan | Report

- Improve our highway network to alleviate congestion, improve reliability and enhance our region's accessibility; and
- Support improvements on regional and national corridors to improve accessibility to the rest of the UK and abroad.
- However, the LTCP contains other policies, which act in conjunction with the policies listed above to ensure that the project does not have the potential for significant adverse effects on European Sites:
  - Reducing air pollution through supporting zero and low emissions through transport options and developing green infrastructure;
  - Reducing vehicle emissions
  - Monitoring and reducing noise pollution
  - Protection and enhancement of the natural environment
- 5.4 There are also two new policy areas under development, and these are assessed in Table 6 below.

#### Table 6 Assessment of new LTCP Policies and identification of potential impacts

Policy	Description	Potential impact.
Digital	The Cambridgeshire and Peterborough Digital Connectivity Strategy 2021-2025 <sup>24</sup> and include rollout of superfast broadband, greater mobile coverage, advanced connectivity and access and inclusion.	While the development of telecommunications infrastructure is outside the scope of the LTCP, policies may indirectly lead to small-scale works, the majority of which will be within the built environment. However, some development may affect limited areas of greenfield land such as installation of cabling and new masts. It is assumed that project level siting by telecommunications companies would avoid any impact on protected sites due to legal requirements.
Decarbonisation	Policies for decarbonisation are still under development by the CPCA and will be informed by ongoing studies.	While there is some uncertainty over the policies, it is unlikely there would be any negative impact on protected sites, due to the nature of the policies. There may be positive impacts from reduced carbon emissions and contribution to mitigating climate change.

steer

June 2022 | 24

<sup>&</sup>lt;sup>24</sup> CPCA, 2021, Digital Connectivity Strategy 2021-2025: <a href="https://cambridgeshirepeterborough-ca.gov.uk/wp-content/uploads/documents/Strategies/digital-sector-strategy/Digital-Connectivity-Infrastructure-Strategy-2021-2025-Nov-2021.pdf">https://cambridgeshirepeterborough-ca.gov.uk/wp-content/uploads/documents/Strategies/digital-sector-strategy/Digital-Connectivity-Infrastructure-Strategy-2021-2025-Nov-2021.pdf</a>

#### **Assessment of Projects**

Table 6 above identifies project changes made since the previous HRA Screening. Previous project assessments are shown in Appendix A. The potential impacts of projects brought through under the terms of the 202 LTP will be assessed as their design progresses. There are also several new projects which are assessed below.

**Table 7 Assessment of new LTCP Projects** 

Description	Potential impacts
Reopening the 'Snailwell Loop' Would provide a direct service between Newmarket and Cambridge by reinstating a portion of the line removed in 1965. This would allow passengers to travel from Soham direct to Cambridge without changing at Bury St Edmunds or Ely.	Chippenham Fen (Special Area of Conservation, Ramsar site, National Nature Reserve) – 3km north adjacent to the existing railway. Reinstatement of the Snailwell Loop would increase frequency of trains through this area. There are unlikely to be significant effects on qualifying features, wetland habitat and invertebrates.
Funding for 30 Zebra buses as part of the Zero Emissions Bus Regional Area programme.	Potential benefits due to reduced emissions and improved air quality, although unlikely to be linked to European Sites.
Demand responsive travel uses technology (mobile app and call centre) to enable people in areas without public transport to pre-book their journey from walking distance of their home to key destinations.	
The Future Bus Network will better connect the places where people currently live and work, as well as encompassing the new and growing areas. This will include more rural connections as well as new routes into employment centres, coupled with more frequent services and longer operating hours.	
	Reopening the 'Snailwell Loop' Would provide a direct service between Newmarket and Cambridge by reinstating a portion of the line removed in 1965. This would allow passengers to travel from Soham direct to Cambridge without changing at Bury St Edmunds or Ely.  Funding for 30 Zebra buses as part of the Zero Emissions Bus Regional Area programme.  Demand responsive travel uses technology (mobile app and call centre) to enable people in areas without public transport to pre-book their journey from walking distance of their home to key destinations.  The Future Bus Network will better connect the places where people currently live and work, as well as encompassing the new and growing areas. This will include more rural connections as well as new routes into employment centres, coupled with more frequent services and longer operating

Alternative bus station in Huntingdon	A study to identify an alternative location for Huntingdon Bus Station is proposed due to existing issues around location and congestion.	The project is at an early stage (pre-feasibility) so no location has been identified, however it is likely that an urban location is required. The nearest European Site is Portholme Meadows SAC on the outskirts of Huntingdon.
Cambourne to Cambridge Bus Improvements	A new route, bypassing other road traffic, will provide a public transport alternative to avoid congestion and make quicker journeys, with provision for walking and cycling, in addition to a new travel hub including park and ride off the A428/A1303.	The Outline Business case for the projects identified potential for effects on Eversden and Wimpole Woods SAC SSSI. Third party data has identified barbastelle activity (including roosts) within Bourn Airfield (Turley, 2018). The surveys found that the barbastelle bats present may be associated with the SAC, but no clear link was established. Habitat within Bourn Airfield provides suitable foraging and commuting habitat for this species and therefore is considered to be functioning habitat of the SAC. None of the proposed Options would result in direct habitat loss of the SAC and no known barbastelle roosts would be lost. However, the data available indicates that some of the options for Phase 2 would require the removal of habitats along known bat flight lines used by barbastelles which may be part of the SAC population. Alongside the Environmental Impact Assessment (EIA), a Habitats Regulation Assessment (HRA) will be produced and any mitigation will be developed in addition to the mitigation proposed for the separate airfield development. <sup>25</sup> A consultation is underway on options for the scheme prior to the EIA.
E-scooter Trial and E-bikes Thorpe Wood cycleway	The CPCA have been successful in the latest round of bidding from central government for active travel improvements, including cycling and walking improvements. Cambridge participated in the Department for Transport (DfT) e-scooter trial schemes, which commenced in 2020 and are due to end in November 2022. For 2022/23 the expansion of the E-bike	Potential benefits due to reduced emissions and improved air quality, although unlikely to be linked to European Sites.

<sup>&</sup>lt;sup>25</sup> Mott MacDonald, 2020, Environmental Appraisal Report, Outline Business Case – Appendix I <a href="https://www.greatercambridge.org.uk/asset-library/Transport/Transport-Projects/C2C/C2C-OBC-Jan-2021/C2C-OBC-2020-Environmental-Appraisal-Report-Appendix-I.pdf">https://www.greatercambridge.org.uk/asset-library/Transport/Transport-Projects/C2C/C2C-OBC-Jan-2021/C2C-OBC-2020-Environmental-Appraisal-Report-Appendix-I.pdf</a>

	service across Cambridgeshire and Peterborough will be considered.	
EV Charging Schemes and Outcomes from AFVS	The Combined Authority and New Anglia LEP have commissioned an Alternative Fuels Strategy (AFS) for East Anglia and include battery, electric, hydrogen fuel cell and renewable natural gas vehicles. It looks at how uptake can be boosted including requirement for EV Charging infrastructure.	Potential benefits due to reduced emissions and improved air quality, although unlikely to be linked to European Sites.
20 is plenty Active travel First and last mile (including freight)	These interventions either reduce vehicle speeds in urban areas or encourage a shift to active travel, primarily cycling and walking.	Potential benefits due to reduced emissions and improved air quality, although unlikely to be linked to European Sites.

# 6 In-combination Effects

6.1 The updated plans and projects set out in section 5 was reviewed against the updated LTCP policies and projects, in addition to plans and projects carried through from the 2020 LTP. Section 8 of Appendix A shows the results from the previous HRA.

#### **Plans and Policies**

- The review identified where likely significant effects for other plans cannot be ruled out at the screening stage and/or required mitigation, for example:
  - Uncertainty in relation to Strategies and Plans where there is insufficient information to rule out significant effects (England's Economic Heartland, Norfolk LTP, Lincolnshire LTP).
  - Potential for significant effects on European sites in adjacent plan areas Suffolk (Breckland SPA, within the LTCP study area); Hertfordshire (Lee Valley SPA/ Ramsar, not within the LTCP study area).
  - Peterborough requires further HRA where major development is proposed.
- 6.3 The review concluded similar results to the 2020 LTP, that no in-combination effects from the LTCP policies were identified at this stage. There are potential beneficial effects, particularly for reducing carbon emissions which will indirectly reduce vulnerability of Sites to impacts from climate change.

#### **Projects**

- 6.4 In 2018 Bourn Airfield was allocated in the South Cambridgeshire Local Plan for the development of a new village of approximately 3,500 homes. In 2019 South Cambridgeshire District Council adopted the Bourn Airfield New Village Supplementary Planning Document.
- Improvements identified potential for effects on barbastelle bat populations associated with Eversden and Wimpole Woods SAC. Third party data has identified barbastelle activity (including roosts) within Bourn Airfield (Turley, 2018). Habitat within Bourn Airfield provides suitable foraging and commuting habitat for this species and therefore is considered to be functioning habitat of the SAC. The data available indicates that some of the options for Phase 2 would require the removal of habitats along known bat flight lines used by barbastelles which may be part of the SAC population.
- A Report on the Habitat Regulations Assessment<sup>26</sup> to support an Outline Planning Application for Bourn Airport, identifies that if there is a link between Barbestrelle bats (*Barbastella barbastrullus*) using the Airfield and those of the SAC the bats could be negatively affected by:

<sup>&</sup>lt;sup>26</sup> Thompson Environmental Consultants, November 2019, Report to Inform Habitat Regulation Appropriate Assessment, Bourn Airfield (available on planning portal: <a href="https://applications.greatercambridgeplanning.org/online-">https://applications.greatercambridgeplanning.org/online-</a>

- Loss of roosting opportunities.
- Disturbance of bat roosting, foraging or commuting habitat by lighting.
- The report also considered recreational disturbance from residential development, although this is not a potential impact of the Cambourne to Cambridge bus scheme. The report notes that the proposed development at Bourn Airfield incorporates significant areas of green infrastructure. This includes provision of new green infrastructure areas to buffer ecological areas and provide greater connectivity, retention of woodland habitat corridors, enhancement of existing waterbodies and creation of additional waterbodies. It was considered that the mitigation measures embedded into the Development should minimise the potential loss of roosting opportunities and prevent the loss of (and potentially enhance) commuting routes. Additional mitigation (including bat survey updates and appropriate avoidance/mitigation for any further roosts identified through survey updates) would be required to ensure that no loss, damage or disturbance to barbastelle bat roosts as a result of the Proposed Development occur. Additional mitigation, including a sensitive lighting scheme, would also be required to minimise disturbance to the bats by light.
- There is potential for in-combination effects from residential development and the Cambourne to Cambridge Bus Improvement in relation to loss of roosting opportunities and disturbance from lighting. A consultation is underway on options for the scheme and once a preferred option is decided and design information available, including vegetation loss and lighting, HRA will need to determine if there is an adverse effect on the site.



applications/files/6F1E2F93E75F75B9B8182038D6CE2FED/pdf/S\_3440\_18\_OL-AMENDED\_ES\_Appendix\_11\_Report\_to\_inform\_HRA\_Appropriate\_Assessment-5110976.pdf)

# 7 Conclusions

- 7.1 An assessment of likely significant effects on European sites within 2.0km (20.0km for otter SAC's and 30.0km for bat SAC's) of the Local Transport and Connectivity Plan was undertaken.

  13 European sites were identified as being within the Zone of Influence of the Plan.
- 7.2 The proposed Plan is not directly connected with or necessary to the management of any of the European Sites, and consequently a screening assessment has been completed.
- 7.3 The HRA screening for the previous 2020 LTP considered that the proposed Local Transport Plan, either alone or in-combination, is not likely to have a significant effect on any European site or their associated features. However, the potential impacts of projects brought through under the terms of the Local Transport Plan would also need to be assessed as their design progresses. Any likely significant effects arising from individual projects will be assessed and where required mitigation identified during the appropriate assessment implemented.
- 7.4 This screening also concluded that the Local Transport Plan policies are unlikely to result in a likely significant effect on any European site or their associated features. However, likely significant effects could not be ruled out for some projects and HRA will need to be undertaken as design progresses. This includes the new Cambourne to Cambridge bus improvement project, either alone, or in-combination with the Bourn Airfield residential development. Further HRA is proposed as part of the planning application for the bus improvement project, when a preferred route option and design detail is known.

# **Appendix A – Habitats Regulations Assessment 2020**



# Cambridgeshire and Peterborough Combined Authority Local Transport Plan

Habitats Regulation Assessment Task 1 Screening

December 2019

# Issue and Revision Record

Revisio n	Date	Originator	Checker	Approver	Description
Α	08 May 2019	C Williams K Partington A Anderson	J Bates	C Probert	Consultation
В	15 May 2019	C Williams	J Bates	C Probert	Changes to draft LTP Steer comments and policy changes
С	17 May 2019	C Williams	J Bates	C Probert	Steer comments
D	December 2019	C Williams	Z Costas- Michael	J Bates	Policy changes
E	December 2019	C Williams	Z Costas- Michael	J Bates	List of Projects

Document reference: 402819 | 002 | D

Information class: Standard

This document is issued for the party which commissioned it and for specific purposes connected with the above-captioned project only. It should not be relied upon by any other party or used for any other purpose.

We accept no responsibility for the consequences of this document being relied upon by any other party, or being used for any other purpose, or containing any error or omission which is due to an error or omission in data supplied to us by other parties.

This document contains confidential information and proprietary intellectual property. It should not be shown to other parties without consent from us and from the party which commissioned it.

# **Contents**

Exe	ecutive	summa	ry	1
1	Intro	duction		2
	1.1	Backgro	bund	2
	1.2	_	e of this report	2
	1.3		nce of the authors	3
	1.4	Limitatio	ons	3
2	Des	cription c	of the Local Transport Plan	5
	2.1	Backgro	bund	5
	2.2	_	res of the Local Transport Plan	6
	2.3	LTP Pro		12
	2.4	LTP Tim	•	12
	2.5	Links wi	th Previous and Future Studies	12
3	Metl	nodology		13
	3.1	Data Se	earch	13
	3.2	Study A	rea	13
	3.3	=	ional Judgement	14
	3.4		ment of Impacts	14
	3.5	In-comb	ination Effects	15
		3.5.1	UK Government Strategies and Plans	15
		3.5.2	Regional Transport Plans	15
		3.5.3	Statutory Environment Bodies	18
		3.5.4	Projects Under Construction or Planned	19
		3.5.5	Local and Unitary Development Plans	20
		3.5.6	Projects Currently under Consideration by Local Authorities	22
	3.6	Outcom	e of the Assessment of the Local Transport Plan	22
4	Hab	itat Regu	ulations Assessment Framework	23
	4.1	Task 1	Screening Method	25
5	Iden	tification	and Management of the European Sites	26
	5.1	Identific	ation of European Sites	26
6	Cha	racteristi	cs of the European Sites	29
7	Asse	essment	of Likely Effects	35

	7.1	Screening	35
	7.2	Assessment of Impacts	41
	7.3	Potential for Significant Effects on European Sites	46
	7.4	Projects	49
0	la O	and in alice Effects	<b>-</b> 7
8	in C	ombination Effects	57
	8.1	Plans	57
	8.2	Projects	57
9	Con	sultations	63
10	Con	clusion	64
11	Refe	erences	65
App	endic	es	66
Α.	Drav	vings	67
В.	Plar	ining Portal Search	68

#### 1

# **Executive summary**

This Strategic Habitats Regulations Assessment has been prepared to inform of the implications of the proposed Cambridgeshire and Peterborough Combined Authority Local Transport Plan on European Sites, as a requirement of Regulation 63 of the Conservation of Habitats and Species Regulations 2017.

An assessment is required under the Regulations for any proposed plan or project which may have a significant effect on one or more European sites or an impact of the plan which may affect the management of those sites. The purpose of the assessment is to determine whether or not the plan is likely to have significant effects on European sites and to suggest ways in which they could be avoided or if mitigation measures are required to negate or reduce any likely effects that the plan may cause.

13 European sites lie within the zone of influence of the Local Transport Plan have been assessed to determine likely significant effects arising as a result of the implementation of the plan on any designated feature. A significant effect is determined as any deleterious effect on any designated feature which would cause that feature to be degraded to such a degree that the conservation objective of the European site is undermined.

This screening has concluded that there are no likely significant effects on any European site arising through adoption of the Local Transport Plan either alone or in combination with other reasonably foreseeable plans and projects.

# 1 Introduction

# 1.1 Background

The Cambridgeshire and Peterborough Devolution Deal gives the Cambridgeshire and Peterborough area greater local control over policy decisions covering transport, skills and business support. In light of this, the Cambridgeshire and Peterborough Combined Authority (CPCA) is responsible for developing a statutory Local Transport Plan (LTP) for the region. This Strategic Habitats Regulations Assessment has been prepared to inform the Natural England ("the Competent Authority") of the implications of the LTP on European Sites, as a requirement of Regulation 63 of the Conservation of Habitats and Species Regulations 2017.

Mott MacDonald Limited has been appointed by CPCA to undertake a Strategic Habitat Regulations Assessment of the LTP. The initial screening has been undertaken and is reported here.

The Transport Act 2000 (as amended by the Local Transport Act 2008) requires local transport authorities to produce an LTP. Under the Cambridgeshire and Peterborough Combined Authority Order, 2017, the CPCA is now the Local Transport Authority with strategic transport powers for the area previously covered by Cambridgeshire County and Peterborough City Councils.

This document has been prepared to assist the Competent Authority to assess the implications of the LTP on European sites or their management. A plan or project cannot be given consent unless it can be determined that it would not have a likely significant effect (adverse) on the integrity of a European site. Where adverse effects are considered likely further assessment is required to determine the scale of the effect and propose mitigation or alternatives that would not have a significant effect. Any plan or project which is not directly connected with or necessary to the management of a European site must be subjected to an assessment. The LTP is regarded to have the potential to impact European sites and therefore this screening has been completed in accordance with the relevant legislation. The legislation and process of the assessment is further explained in Chapter 3 of this report.

## 1.2 Structure of this report

The findings of this Habitats Regulations Assessment (HRA) Task 1 Screening document is documented in this report. The structure of this report includes the following elements:

# Task 1 Screening

- Chapter 2: Description of Local Transport Plan;
- Chapter 3: Methodology;
- Chapter 4: Habitats Regulation Assessment Framework;
- Chapter 5: Identification and Management of European Sites;
- Chapter 6: Characteristics of the European Sites;
- Chapter 7: Assessment of Likely Effects;
- Chapter 8: In-Combination Effects;
- Chapter 9: Consultations; and
- Chapter 10: Conclusion.

# 1.3 Experience of the authors

The experience of those involved in the production of this assessment is included in Table 1 below.

**Table 1: Experience of Authors** 

Name	Role	Title	Experience
Amy Anderson	Author	BSc Environmental Geoscience, PhD Aquatic Ecology	years' experience in academia and environmental consultancy. Assessing impact of anthropogenic activities on natural processes
Clive Williams	Author	BSc (Hons) Applied Geology, MSc Industrial Mineralogy, CGeol, SiLC, SQP	25 years' in environmental consultancy preparing Environmental Impact Assessment (EIA), Strategic Environmental Assessment (SEA) and HRA
Katie Partington	Author	BSc (Hons) Dip Arb L4 (ABC)	8 years working in Local Authority advising on ecology, biodiversity and arboriculture issues. Three years working in the private sector as an Environmental Consultant, specialising in EIA and ecology. Significant experience in assessing schemes for environmental impact, communicating advice and negotiating environmental gains.
Joanne Bates	Checker	BSc (Hons) CEnv MIEEM	19 years across a multitude of sectors. Specific Strategic Habitats Regulations Assessment (sHRA) and Assessment of Implications on European Sites (AIES) highway or linear project experience has been obtained whilst seconded to South Wales Trunk Road Agency, Highways England project schemes and employer's agent on Welsh Government major road schemes.
Caspar Probert	Approver	BEng (Hons), MCIWEM, CWEM	Over 20 years' experience in the field of environmental consultancy and assessment of development impact. Extensive experience in the field of SEA, EIA, ecological assessment and environmental mitigation.

### 1.4 Limitations

Mott MacDonald Limited has used published data and information gathered from the project team in the production of this Screening Report. In order to produce this sHRA, Mott MacDonald has relied on published data and information provided by CPCA and from third party organisations. This assessment has been undertaken in accordance with information that is in the public domain along with the proposed LTP which is yet to be formally published.

The baseline information collected in this Screening Report is the most up-to-date information currently available at the time of the production of this report. It is possible that conditions described in this report may change over time and the baseline information will be reviewed and up-dated as appropriate throughout the SEA and HRA process. The consultation process aims to address and minimise any gaps in information to ensure all potential environmental and socio-economic effects have been considered.

4

The authors have used professional judgement to assess the potential impacts and the significance of these on European sites. The precautionary principal has been used where there is reasonable scientific uncertainty.

# 2 Description of the Local Transport Plan

# 2.1 Background

Good transport is a vital factor in building sustainable local communities and one of the United Nations (UN) Sustainable Development Goals (SDG). It contributes to the achievement of stronger, safer and healthier communities, equality and social inclusion, environmental objectives and more successful local economies. The LTP is a vital framework in helping the CPCA work with stakeholders to strengthen its place-shaping role and its delivery of transport services to the community.

The current LTP for the Cambridgeshire and Peterborough area is an amalgamation of the two LTPs previously prepared by both councils. This was necessary to ensure that that the CPCA complied with its statutory duty to produce an LTP following the formation of the CPCA. As a result, the current LTP does not fully reflect the aspirations of the CPCA as set out by the Mayor and in the wider CPCA 2030 Strategy and so a new LTP is being developed. This new LTP covers the geographical areas of Cambridgeshire and Peterborough (see Figure 1), and includes the following Local Authorities:

- Cambridge City Council;
- East Cambridgeshire District Council;
- Fenland District Council;
- Huntingdonshire District Council;
- · Peterborough City Council; and
- South Cambridgeshire District Council;

The new Cambridgeshire and Peterborough LTP will include policies and projects, designed to deliver the Plan's objectives. Transport policy and strategy documents (including the previous LTPs) have been reviewed to create a long-list of policies and projects for inclusion within the Plan. The long-list of projects has been reviewed with Local Authority officers to ensure that those taken forward are 'current' and reflect local priorities.

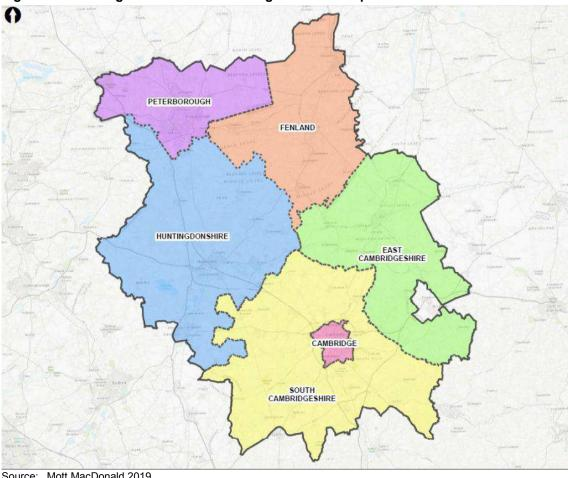


Figure 1: Cambridgeshire and Peterborough Local Transport Plan Area

Source: Mott MacDonald 2019

#### 2.2 **Objectives of the Local Transport Plan**

The LTP has three goals:

**Economic** – Deliver economic growth and opportunity for all our communities;

Social – Provide an accessible transport system to ensure everyone can thrive and be healthy; and

Environmental – Protect and enhance our built, natural and historic environment and implement measures to achieve net zero carbon.

Underpinning these goals are 10 objectives with 76 associated policies (Table 2) and 10 Modal Policies with 31 associated policies (Table 3).

**Table 2: LTP Policies** 

Objective	<b>Policy Theme</b>	Policies
1: Support new housing and	Enabling	Deliver strategic transport and complementary connectivity infrastructure
development to accommodate a growing population and workforce.	development	Early engagement with developers
and address housing affordability issues		Secure developer contributions for strategic and local infrastructure
2. Connect all new and existing	Connecting	Support the provision of sustainable connectivity to and within developments
communities sustainably so residents can easily access a good job within 30 minutes,	developments sustainably	Ensure developers provide sufficient transport capacity and connectivity to support and meet the requirements arising from development
spreading the region's prosperity		The design of parking
	Expanding labour	Support measures to reduce peak demand on the highway network
	markets	Improve the accessibility and connectivity of our public transport links to expand our labour market catchments
		Invest in our highway network to improve accessibility
3. Ensure all of our region's businesses and tourist attractions	ractions and airports y to our	Support improvements to our transport infrastructure to enable efficient access for freight travelling to Felixstowe and Harwich, particularly by rail
are connected sustainably to our main transport hubs, ports and		Support improved road and rail connectivity to nearby airports, in particular at Stansted
airports		Support the region's visitor economy through efficient passenger connectivity at Harwich
		Work in partnership with port and airport operators to encourage sustainable commuting patterns to their sites for workers commuting from within the Combined Authority
	Supporting the	Improving connectivity to international gateways and larger centres
	local visitor economy	Delivering an integrated transport network navigable by passenger who are visiting the region for the first time
	coording	Delivering sustainable transport connectivity to tourist destinations in rural areas
		Providing sufficient space and appropriate infrastructure for coach services to manage the impacts of day visitors on our highway and parking infrastructure
	Supporting business clusters	Invest in our rail and highway networks to allow our firms, organisations and workers to trade and travel easily across the country and abroad
		Improve local connectivity to bring firms and organisations in our towns and cities closer together
	Freight	Promoting rail freight
		Promoting and enforcing appropriate Heavy Commercial Vehicle routing
		Promoting sustainable urban freight distribution
		Improving road freight facilities
		Supporting efficient air freight and the aviation sector
	_	Managing the risks to the transport network presented by climate change

Objective	Policy Theme	Policies
4. Build a transport network that is	Building a resilient	Sustainable road network maintenance
resilient and adaptive to human and environmental disruption, improving journey time reliability	and adaptive transport network to climate change	Utilising proven technologies as they become available to help the transport network adapt to the challenges presented by climate change
	Maintaining and	Standardising highways and transport asset maintenance standards and performance indicators
	managing the transport network	Supporting highway authorities in minimising the whole life costs of the highway
	transport notwork	Addressing the challenges of climate change and enhancing our communities and environment
5. Embed a safe systems	Safety for all – a	A multi-agency approach to improving road safety
approach into all planning and transport operations to achieve	safe systems approach	Continuous and comprehensive monitoring and evaluation of key road safety indicators
Vision Zero – zero fatalities or	арргоаст	Support improvement in road user behaviour through education, training and publicity programmes
serious injuries		Adoption of the Safe System Approach into the mainstream of highway engineering
	Ensuring transport	Addressing personal safety and security issues
	security	Improving the security of public transport stops, stations and hubs
6. Promote social inclusion	Transport	Supporting and promoting demand-responsive community transport services
through the provision of a sustainable transport network that	accessibility for all	Facilitating access to education and wider mobility for vulnerable children
is affordable and accessible for all		Improving the accessibility of transport infrastructure
		Promoting the provision of accessible transport information
		Optimise the use of new technologies in improving accessibility
	Transport pricing	Improve our public transport to provide an affordable alternative to the car
	and affordability	Increase the affordability of travelling by bus and rail
	Access to	Access to education
	education and key services	Access to non-emergency health and social care and other key services and amenities
		Digital Inclusion
	The future of	Promote and support research, innovation and engagement work undertaken by Smart Cambridge
	mobility	Provide the infrastructure which will enable the uptake and optimisation of new transport and digital connectivity technologies
		Guiding the development of a regulatory framework under which new transport technology providers operate
7. Provide 'healthy streets' and	Public rights of way	Align policies for Public Rights of Way across Cambridgeshire and Peterborough
high-quality public realm that puts people first and promotes active	and waterways	Improve access to the green spaces for all
lifestyles		Develop a network which is safe and encourages healthy activities
		Integrate new development into the Public Rights of Way network without damaging the countryside
		Make available high quality, definitive information, maps and records on the network
		Ensure the network is complete to meet the needs of todays' users and land managers

Objective	<b>Policy Theme</b>	Policies
		Support better land and waterway management
	Promoting and raising awareness	Support travel plan development and implementation of travel plan measures within workplaces to ensure healthy, safe, low carbon travel options for commuters are actively encouraged and supported
	of sustainable transport options	Ensure the adoption and enforcement of local travel plan guidance, for new planning applications
	transport options	Promote existing and new walking and cycling routes to commuters and residents
		Continue to promote cycle training in schools and for adults
		Improve availability, type and quality of information on sustainable modes ensuring health and air quality benefits are emphasised
	Supporting and	Reducing physical inactivity through active travel infrastructure, education, training and promotion
	promoting health and wellbeing	Reducing air pollution through supporting zero and low emissions transport options and developing green infrastructure
	and wellbeing	Improving street scene / public realm to improve safety
		Increasing ability to access health care and leisure facilities / amenities
		Increasing ability to access to wider opportunities - employment, social activities
8. Ensure transport initiatives improve air quality across the region to meet good practice standards	Improving air quality	Monitoring and reducing noise pollution from the road network  Monitoring and reducing noise pollution from airports  Monitoring and reducing noise pollution from the railway network  Monitoring and reducing noise pollution from construction
		Reducing vehicle emissions
		Keeping emissions low in the future
		Improving public health
9. Deliver a transport network	Protecting our	Protection and enhancement of the natural environment
that protects and enhances our	natural	Improving sustainable access to the natural environment
natural, historic and built environments	environment	Delivering green infrastructure
	Enhancing our built environment and protecting our historic environment	Work with our local highway and planning authority partners to enhance and protect our built and historic environment
10: Reduce emissions to net	Reducing the	Utilising new technologies as they become available to minimise the environmental impacts of transport
zero by 2050 to minimise the impact of transport and travel on	carbon emissions from travel	Managing and reducing transport emissions
climate change	HOIH HAVEI	Encouraging and enabling sustainable alternatives to the private car including reducing the need to travel

Source: Steer 2020 The Cambridgeshire and Peterborough Local Transport Plan

**Table 3: Modal Policies** 

Policy Theme	Policy
11. Walking	Support an increased number of walking trips by establishing safe, interconnected pedestrian connections between key destinations across our cities and towns
	Ensure that new developments provide a high-quality walking environment
12. Cycling	Enhance and expand cycling infrastructure across Cambridgeshire and Peterborough, including connecting links to surrounding towns, villages and rural areas
	Provide secure, conveniently located cycle parking that meets demand
	Ensure that new developments provide a high-quality cycling environment as well as linkages into the existing cycle network and new links to key destinations
	Promote cycling as a healthy, convenient and environmentally friendly mode of transport to residents, businesses and visitors, including the uptake of new cycle technologies such as affordable e-bikes
	Embed cyclists needs in the design stage of new transport infrastructure
13. Delivering a seamless public transport system	Explore new methods of ticketing to improve the ease and affordability of travel, including across transport modes and operators
	Improve journey information to maximise the ease of travelling by public transport
	Support the delivery of new and improved integrated, multi-modal transport hubs
	Support additional Park and Ride provision, in conjunction with CAM, where fully integrated into local transport networks
14. Rural transport services	Explore different mechanisms to help deliver a more integrated, coherent rural transport network, in collaboration with operators, local councils, communities and stakeholders
	Work with operators to develop a frequent, attractive rural bus network, forming the backbone of the rural public transport network
	Support local community transport, fully integrated into the rural public transport network, for communities not served by the bus or rail network
15. Improving public transport in our towns and cities	Support the continued development of urban bus networks by working in partnership with bus operators and local authorities to improve service quality, reliability and frequency
	Deliver transformational mass transit within our cities to support growth and deliver a step-change in accessibility
	Support measures to better manage demand for road space following the provision of high-quality public transport infrastructure
16. Travelling by coach	Providing sufficient space and appropriate infrastructure for coach services
	Integrating coach services with wider public transport and highway networks
17. Travelling by train	Support measures to deliver a more reliable, integrated, passenger-friendly rail network
	Facilitate improvements to our rail stations to improve the experience of travelling by train
	Explore options to expand the rail network to link to new settlements, corridors and growth areas
	Support frequency and journey time enhancements on our rural and intercity rail links to improve connectivity and capacity
18. The local road network	Identifying a Key Route Network
	Promoting more efficient use of the existing network

Policy Theme	Policy
	Aligning approaches to management and maintenance
19. Parking	The design of parking
	Managing parking demand
	Parking technology and implications of disruptive technology
20. Making long-distance journeys by car	Improve our highway network to alleviate congestion, improve reliability and enhance our region's accessibility
	Support improvements on regional and national corridors to improve accessibility to the rest of the UK and abroad

Source: Steer 2020 The Cambridgeshire and Peterborough Local Transport Plan: Our Policies

# 2.3 LTP Projects

A number of LTP projects have been proposed. The potential impacts of these on designated sites, have been assessed. Once these projects are further developed a detailed project specific assessment may be required.

## 2.4 LTP Timetable

The LTP is proposed to cover the period up to 2030.

# 2.5 Links with Previous and Future Studies

This strategic HRA is being undertaken in parallel with the SEA. The two processes will complement each other. For example, the effects identified in the HRA will be considered primarily under the biodiversity, flora, and fauna SEA objective and indirectly through other SEA objectives such as water quality, air quality, noise and pollution control.

As individual transport projects are developed these will be assessed in accordance with current planning policy. Where projects trigger the relevant thresholds within the Town and Country Planning (Environmental Impact Assessment) Regulations 2016 an environmental impact assessment will be required. Projects will also be screened under the Conservation of Habitats and Species Regulations 2017, and where deemed necessary a project specific HRA will be required. The results of the SEA and this SHRA will inform any subsequent environmental impact assessments and habitat regulation assessments.

# 3 Methodology

The methodology used for this assessment is broadly based on the Design Manual for Roads and Bridges (DMRB), Volume 11, Section 4 HD44/09 – Assessment of Implications on European sites. The DMRB guidance has been used as it is a comprehensive guidance for large linear schemes and is directly applicable to the types of projects that would be proposed under the LTP.

Statutory European (and European Offshore Marine) sites include:

- Special Protection Areas (SPA) and potential SPAs (pSPA);
- Special Areas of Conservation (SAC) and candidate SAC (cSAC);
- Sites of Community Importance (SCIs) which have been adopted by the European Commission but have not yet been formally designated by the government of the Member State: and
- Sites that are identified or required as compensatory sites for adverse effects on European sites, cSAC, pSPA and proposed or listed Ramsar sites.

Collectively these sites are termed Natura 2000 sites. In the UK, Ramsar sites (as protected under the Ramsar Convention 1971) are afforded the same level of protection as designated Natura 2000 sites as a matter of policy. These sites, which are considered to be 'wetlands of international importance' are designated based on criteria set out in the Ramsar Convention. They are sites that either 'contain representative rare or unique wetland types' or are sites of international importance for conserving biological diversity'. Species and habitats involved in the 'Ramsar Selection Criteria' also require consideration under the Habitats Regulations as if they were designated Natura 2000 features.

### 3.1 Data Search

A data search of available information has been undertaken of the following websites:

- Natural England (NE)<sup>1</sup>; and
- Joint Nature Conservation Committee (JNCC)<sup>2</sup>.

The JNCC designated sites information and Environment Agency (EA) Core Site Management Plans were accessed to obtain data on the key features of the European sites and their management. This information was used to assess the anticipated impact of the Plan on the key species of the designated sites. Relevant sites are those that are defined as having primary reasons and/or qualifying features that may be impacted by the implementation of the LTP.

# 3.2 Study Area

The Plan has the potential to impact ecological features such a habitats and/or species beyond the confines of the scheme area itself. The territory covered by the LTP is shown in Figure 1. The SHRA study area comprises the geographic area within which the Zone of Influence (ZoI) is likely to occur. A ZoI includes:

Areas where there is physical disturbance to European sites;

www.gov.uk/government/organisations/natural-england

<sup>&</sup>lt;sup>2</sup> www.jncc.gov.uk

- Areas where there will be land take and habitat removal which may have a direct or indirect impact on a key feature of a European site;
- Areas where there is a risk of an impact on a watercourse which may result in an impact on a key feature of a European site; and
- Areas where there is a risk of an increase in air, noise and light pollution which may have an impact on a key feature of on a European site.

The following zones have been adopted taking account of mobile species that live in a metapopulation that may occur outside of the LTP territory but may still interact with the territory (as outlined in DMRB HD44/09 Chapter 4.10):

- An area within 30km of the LTP territory for SACs or cSACs that are designated for bats;
- An area within 20km of the LTP territory for SACs or cSACs designated for otters; and
- An area within 2km of the LTP territory for SACs, cSACs, SPAs, pSPAs, and Ramsar Sites
  where key features do not include bat species or otters.

The above zones account for mobile species such as birds, bats, otters and fish species, which have ranges well outside the boundary of the designated sites. The distances have been taken from the boundary of the LTP territory. This assessment is based on our understanding of the behaviour and requirements of each species on a precautionary basis<sup>3</sup>. European sites outside the territory covered by the LTP have been considered because it is a stated aim of the LTP to "improve inter-regional connectivity and access to key national and international gateways to enhance business connectivity, support tourism, and facilitate trade" and so it is inherent that the LTP might impact on European sites outside its territory.

# 3.3 Professional Judgement

The use of professional judgement has been used for the assessment of potential impacts of any anticipated effects of the LTP. This professional judgement is based on the ecological principals, scientific evidence and the qualifications and experience of the authors, checkers and approvers of this report.

In undertaking this assessment, the authors have made decisions in accordance with the precautionary principle as included within the Habitats Directive, Habitats Regulations and supported in case law. This principle requires that consent cannot be granted unless it can be ascertained that there will be no adverse effect on the integrity of the designated site and that the conservation objectives should prevail where there is uncertainty or that harmful effects will be assumed in the absence of evidence to the contrary. The precautionary principle will apply when there is;

- Identification of potentially negative effects resulting from a phenomenon, product or procedure; and
- A scientific evaluation of risks which, because of the insufficiency of the data, their inconclusive or imprecise nature, makes it impossible to determine with sufficient certainty the risk in question.

# 3.4 Assessment of Impacts

The assessment of the impacts of the LTP on European sites will be undertaken using the professional judgement of the authors, the checker and approver. All contributors to this

DMRB Volume 11 Section 4 HD44/09 http://www.standardsforhighways.co.uk/ha/standards/dmrb/vol11/section4/hd4409.pdf

assessment will assess, check and review the potential impacts, the significance of these impacts and the potential impact of the plan on the conservation objectives of the European sites. The assessment of the LTP is based on the interventions and the associated ZoI from those interventions, developed using the authors' professional judgement.

#### 3.5 In-combination Effects

The in-combination effects of other plans or projects have been identified from the following sources:

- UK Government strategies and plans;
- Local and unitary development plans;
- Regional transport plans;
- Statutory environment bodies;
- Projects that are under construction or are planned; and
- Projects that are currently under consideration with the local planning authorities.

## 3.5.1 UK Government Strategies and Plans

A search of the UK government website on the 22/01/2019 identified the following strategies:

Department for Transport Road Investment Strategy 2015 -20204

"The Strategic Road Network (SRN, or the network) is entering a time of transformation. The management of the SRN is being reformed, with the Highways Agency becoming Highways England, a government owned strategic highways company (the Company). Long term strategic planning and funding of the network is also being introduced through the first Road Investment Strategy (RIS), a suite of documents of which this Strategic Vision is part. These changes are underpinned by a step-change in investment in our strategic roads, worth over £15 billion to 2021. Taken together, this scale of reform and investment has allowed us to dramatically increase our ambitions for the SRN."

#### 3.5.2 Regional Transport Plans

Local transport plans for neighbouring authorities have been consulted to determine any potential trans-regional effects. The LTPs for Rutland, Suffolk and Central Bedfordshire have also published HRA of their LTPs.

#### **Norfolk**

Norfolk's 3rd Local Transport Plan, Connecting Norfolk, sets out the strategy and policy framework for transport up to 2026<sup>5</sup>. The policy themes of the plan are:

- Managing and maintaining the transport network;
- Sustainable growth;
- Strategic connections;
- Transport emissions;

<sup>4 &</sup>lt;u>https://www.gov.uk/government/publications/road-investment-strategy-for-the-2015-to-2020-road-period</u>

https://www.norfolk.gov.uk/-/media/norfolk/downloads/what-we-do-and-how-we-work/policy-performance-and-partnerships/policies-and-strategies/roads-and-transport/norfolk-transport-plan-for-2026.pdf?la=en&hash=054A0C88BC2D430A37E41FD6ACB1EFA657FC8739

- Road Safety; and
- Accessibility.

#### Suffolk

Suffolk's 3rd Local Transport Plan<sup>6</sup> sets out the county council's long-term transport strategy to 2031. The accompanying HRA predicts a likely significant effect due to habitat loss, disturbance of birds and pollution. Mitigation measures proposed in the HRA to counter these impacts have been adopted into the LTP. The policy themes of the plan are:

- Maintaining (and in the future improving) our transport networks;
- Tackling congestion;
- Improving access to jobs and markets; and
- Encouraging a shift to more sustainable travel patterns.

#### Hertfordshire

The plan<sup>7</sup> covers the period up to 2031. The Plan has the following objectives:

- Improve access to international gateways and regional centres outside Hertfordshire;
- Enhance connectivity between urban centres in Hertfordshire;
- Improve accessibility between employers and their labour markets;
- Enhance journey reliability and network resilience across Hertfordshire;
- Enhance the quality and vitality of town centres;
- Preserve the character and quality of the Hertfordshire environment;
- Reduce carbon emissions:
- Make journeys and their impact safer and healthier; and
- Improve access and enable participation in everyday life through transport

### Central Bedfordshire

The Local Transport Plan<sup>8</sup> sets out the Council's aims and objectives to 2026. The accompanying HRA does not identify any likely significant effects on European sites. The Plan has the following objectives:

- Increase the ease of access to employment by sustainable modes;
- Reduce the impact of commuting on local communities;
- Increase the number of children travelling to school by sustainable modes of transport;
- Improve access to healthcare provision;
- Ensure access to food stores and other local services particularly in local and district centres;
- Enable access to a range of leisure, cultural and tourism facilities for residents and visitors alike by a range of modes of transport;
- Enable the efficient and reliable transportation of freight;
- Encourage the movement of freight by sustainable modes;
- Minimise the negative impacts of freight trips on local communities; and
- Reduce the risk of people being killed or seriously injured.

<sup>6</sup> https://www.suffolk.gov.uk/assets/Roads-and-transport/public-transport-and-transport-planning/2011-07-06-Suffolk-Local-Plan-Part-1-lr.pdf

<sup>&</sup>lt;sup>1</sup> https://www.hertfordshire.gov.uk/media-library/documents/about-the-council/consultations/ltp4-local-transport-plan-4-complete.pdf

<sup>8</sup> http://centralbedfordshire.gov.uk/Images/transport-strategy\_tcm3-7901.pdf

#### **Bedford**

This LTP<sup>9</sup> runs from 2011 to 2021. The plan has the following objectives:

- To provide a reliable and efficient transport system, in order to support a strong local economy and facilitate sustainable growth;
- To deliver improvements that encourage a reduction in transport emissions and greenhouse gases, in order to tackle climate change and develop a low carbon community capable of adapting to the impacts of climate change;
- To promote greater equality of opportunity by providing opportunities for all residents to access key services and facilities;
- To contribute to better safety, security and health by reducing death, injury or illness from transport and promoting travel modes that are beneficial to health;
- To encourage and support a sustainable transport system that contributes to a healthy natural and urban environment; and
- To gain a better understanding of travel behaviour in and out of the Borough, in order to make informed decisions on how people can be encouraged to make "smarter" sustainable travel choices.

#### Northampton

This LTP<sup>10</sup> runs to 2026. The plan has six strategic aims:

- Fit for the Future creating a transport system that supports and encourages growth and plans for the future impacts of growth, whilst successfully providing benefits for the County;
- Fit for the Community through the transport system help to maintain and create safe, successful, strong, cohesive and sustainable communities where people are actively involved in shaping the places where they live;
- Fit to Choose ensuring that the people of Northamptonshire have the information and the
  options available to them to be able to choose the best form of transport for each journey
  that they make;
- Fit for Economic Growth creating a transport system that supports economic growth, regeneration and a thriving local economy and successfully provides for population and business growth;
- Fit for the Environment to deliver a transport system that minimises and wherever possible reduces the effect of travel on the built, natural and historic environment; and
- Fit for Best Value being clear about our priorities for investment and focusing on value for money by prioritising what we spend money on and how it can be beneficial for the county as a whole and search for alternative sources of funding.

# Rutland

Rutland's 4th LTP Moving Rutland Forward<sup>11</sup> covers the period to 2036 and is currently in draft. The accompanying HRA does not identify any likely significant effects on European sites. The plan has been developed with the following vision:

To facilitate delivery of sustainable population and economic growth;

http://bbcdevwebfiles.blob.core.windows.net/webfiles/Files/LTP3 Strategy 09 Feb 2011.pdf

https://www3.northamptonshire.gov.uk/councilservices/northamptonshire-highways/transport-plans-and-policies/Documents/Northamptonshire%20Transportation%20Plan%20-%20Fit%20for%20Purpose.pdf

https://www.rutland.gov.uk/ resources/assets/attachment/full/0/72383.pdf

- To meet the needs of our most vulnerable residents; and
- To support a high level of health and wellbeing (including combating rural isolation).

# **Lincolnshire**

The 4th Lincolnshire LTP<sup>12</sup> runs to 2023. The plan has the following objectives:

- To assist the sustainable economic growth of Lincolnshire, and the wider region, through improvements to the transport network;
- To improve access to employment and key services by widening travel choices, especially for those without access to a car;
- To make travel for all modes safer and, in particular, reduce the number and severity of road casualties;
- To maintain the transport system to standards which allow safe and efficient movement of people and goods;
- To protect and enhance the built and natural environment of the county by reducing the adverse impacts of traffic, including Heavy Goods Vehicles (HGVs);
- To improve the quality of public spaces for residents, workers and visitors by creating a safe, attractive and accessible environment;
- To improve the quality of life and health of residents and visitors by encouraging active travel and tackling air quality and noise problems; and
- To minimise carbon emissions from transport across the county.

### 3.5.3 Statutory Environment Bodies

In England statutory environment bodies include Natural England (NE), the Forestry Commission (FC) and the EA sponsored by the Department for Environment, Food and Rural Affairs (Defra). A search of these organisation's websites on the 23/01/2019 identified the following plans and projects.

#### Great Fen Project Cambridgeshire<sup>13</sup>

"With two of the last fragments of fen - Woodwalton Fen and Holme Fen - under threat, plans to link the two nature reserves began in the late 1990s. The Great Fen was officially born in 2001. It was named after a large area of wild fens shown in the same area on local maps, from the days before the land was drained for farming. In 2001 the Great Fen partner organisations came together, forming a Steering Group Committee and employing the first Great Fen member of staff.

The Great Fen was originally a 50-year vision, but thanks to much hard work and the support of many individuals and organisations, major milestones have already been achieved.

After just over a decade, more than 50% of the land of the Great Fen is now owned by the Great Fen partners with 866ha of land in restoration and 1,519ha managed for nature conservation (including the two National Nature Reserves of Woodwalton Fen and Holme Fen)."

https://www.lincolnshire.gov.uk//Download/102928

http://www.greatfen.org.uk/

## Anglian Water and Cambridge Water Company

Anglian Water and Cambridge Water Company cover the areas of Peterborough and Cambridgeshire. A search of the company websites on the 22/01/2019 identified the following strategy documents;

- South Staffs Water incorporating Cambridge Water Company Water Resources Management Plan 2014<sup>14</sup> Cambridge Region; and
- Anglian Water Revised Draft Water Resources Management Plan 2019<sup>15</sup>.

### 3.5.4 Projects Under Construction or Planned

# Road Projects

A search of the Highways England website for road projects within the Cambridgeshire and Peterborough Authority boundaries on the 23/01/2019 identified the following projects:

- A47 Wansford to Sutton dualling The A47 from Wansford to Sutton is a 2.5km section of the A47 between the A1/A47 junction and an existing roundabout at Nene Way. This is to be upgraded to a dual carriageway. Start 2020 End 2021;
- A47 Guyhirn maintenance works Works will include vegetation clearance, the installation of a safety barrier (VRS) and stabilisation of the westbound slope along the A47;
- A47 Guyhirn junction This is a scheme to improve the Guyhirn junction. Start date 2020, End date 2022;
- A14 Cambridge to Huntingdon An upgrade to the A14 between Ellington, west of Huntingdon, to the Milton junction on the Cambridge Northern Bypass. Includes widening the A1 between Brampton and Alconbury. Work officially started in November 2016 and the new road is expected to open to traffic by the end of 2020;
- A428 Black Cat to Caxton Gibbet Improving the A428 near St Neots. 2020 to 2025
   Start of works if approved, construction is expected to proceed in 2021/22; and
- A1 / A428 junction at Wyboston Flyover repair A series of overnight closures from 16
   July to mid-October 2019 at this junction to repair the flyover.

# Rail Projects

A search of the Network Rail website on the 22/01/2019 identified the following project:

• The East West Rail scheme<sup>16</sup> - this scheme will re-establish a rail link between Cambridge and Oxford to improve connections between East Anglia and central, southern and western England. Network Rail have been working to identify a route to extend the Western Section of East West Rail to Cambridge, allowing it to connect with the East Coast Mainline and enable train services to operate between Oxford and Cambridge and onto Norfolk and Suffolk. The geographical corridor of Bedford to Cambridge via Sandy was confirmed in February 2016 as offering the best value for all. A detailed study is underway that will explore options for the eastern section of East West Rail. It will consider ways to enhance the rail services that run from

<sup>14 &</sup>lt;u>https://www.cambridge-water.co.uk/about-us/our-strategies-and-plans/our-water-resources-plan</u>

<sup>15 &</sup>lt;a href="https://www.anglianwater.co.uk/about-us/our-strategies-plans-and-reports.aspx">https://www.anglianwater.co.uk/about-us/our-strategies-plans-and-reports.aspx</a>

https://www.networkrail.co.uk/our-railway-upgrade-plan/key-projects/east-west-rail/

Cambridge to Norwich and Ipswich and will look at the possibility of building a new station south of Cambridge – at the new Addenbrookes Hospital campus – to help tackle congestion in Cambridge.

# 3.5.5 Local and Unitary Development Plans

The Combined Authority is made up of eight founding partners across Cambridgeshire and Peterborough:

- Cambridge City Council;
- Cambridgeshire County Council;
- East Cambridgeshire District Council;
- Fenland District Council;
- Huntingdonshire District Council;
- Peterborough City Council; and
- South Cambridgeshire District Council.

Each authority has published a local development plan.

## Cambridge City Council

Adopted Cambridge City Council Local Plan 2018<sup>17</sup>

Cambridge Local Plan Submission Sustainability Appraisal report and Habitats Regulations Screening Assessment (July 2013) and Addendum (2015, revised March 2016)<sup>18</sup>

## East Cambridgeshire District Council

Emerging Local Plan - East Cambridgeshire Local Plan (Proposed Submission) November 2017<sup>19</sup>

Emerging Local Plan - East Cambridge District Council Habitats Regulation Assessment June 2018<sup>20</sup>

Adopted - East Cambridgeshire Local Plan April 2015<sup>21</sup>

#### Fenland District Council

Fenland Local Plan Adopted May 2014<sup>22</sup>

Habitats Regulations Assessment Sept 2013<sup>23</sup>

#### **Huntingdonshire District Council**

Emerging Local Plan – Huntingdonshire Local Plan 2036: Proposed Submission (March 2018)<sup>24</sup>

https://www.cambridge.gov.uk/local-plan-2018

https://www.cambridge.gov.uk/local-plan-2018

 $<sup>{\</sup>color{red}^{19}} \quad \underline{\text{https://www.eastcambs.gov.uk/sites/default/files/CD05A\%20Proposed\%20Submission\%20Local\%20Plan.pdf}$ 

http://www.eastcambs.gov.uk/sites/default/files/HRA%20Appropriate%20Assessment%20Post%202Subission%20Plan%20-%202published%2022015.6.18.pdf

<sup>21 &</sup>lt;a href="https://www.eastcambs.gov.uk/local-development-framework/east-cambridgeshire-local-plan-2015">https://www.eastcambs.gov.uk/local-development-framework/east-cambridgeshire-local-plan-2015</a>

https://www.fenland.gov.uk/media/12064/Fenland-Local-Plan--Adopted-2014/pdf/Fenland-Local-Plan-Adopted 2014.pdf

https://www.fenland.gov.uk/article/7045/The-Planning-Policy-Library

<sup>24 &</sup>lt;u>http://www.huntingdonshire.gov.uk/planning/new-local-plan-to-2036/local-plan-document-library/</u>

Habitats Regulations Assessment May 2017 and Addendum (November 2017)<sup>25</sup>

Adopted Local Plan – Huntingdonshire Local Plan adopted 1995 and updated in 2002<sup>26</sup>

The current adopted Development Plan is made up of:

- The Core Strategy (adopted September 2009), which sets the spatial vision, objectives and strategic directions of growth to 2026;
- The Huntingdon West Area Action Plan, which was adopted in February 2011; and
- Saved policies from the Local Plan 1995 and the Local Plan Alteration 2002.

Made neighbourhood plans for:

- St Neots:
- Godmanchester; and
- Houghton and Wyton.

The Development Plan is supported by a series of other planning policy documents.

The Core Strategy, Huntingdon West Area Action Plan, Local Plan 1995 and the Local Plan Alteration 2002 will be replaced by the Local Plan to 2036 after it is adopted.

# Peterborough City Council

Emerging Local Development Plans – Peterborough Local Plan (Proposed Submission) January 2018<sup>27</sup>.

Peterborough Local Plan – Proposed Submission January 2018 Screening Report for Habitats Regulation Assessment (Update to Further Screening Report December 2016)<sup>28</sup>

Adopted Local Plan – Peterborough Core Strategy Development Plan Document Adopted 23<sup>rd</sup> February 2011<sup>29</sup>.

# South Cambridgeshire District Council

Adopted South Cambridgeshire Local Plan 201830.

South Cambridgeshire Local Plan Submission Sustainability Appraisal Report and Habitats Regulations Screening Assessment (March 2014)<sup>31</sup>.

Sustainability Appraisal Addendum Report incorporating Habitats Regulations Assessment Screening Assessment (2015, revised March 2016)<sup>32</sup>.

<sup>25 &</sup>lt;a href="http://www.huntingdonshire.gov.uk/planning/new-local-plan-to-2036/local-plan-document-library/">http://www.huntingdonshire.gov.uk/planning/new-local-plan-to-2036/local-plan-document-library/</a>

 $<sup>{}^{27} \</sup>quad \underline{\text{https://drive.google.com/file/d/1ZwkIR2mdq3nO-DrOWi5B0U05f njxYEb/view}}$ 

<sup>&</sup>lt;sup>28</sup> https://drive.google.com/file/d/1xHXD4pLVphBytddQEq2Mir4f5oGPmcfp/view

https://www.peterborough.gov.uk/council/planning-and-development/planning-policies/local-development-plan/

https://www.scambs.gov.uk/planning/local-plan-and-neighbourhood-planning/the-adopted-development-plan/south-cambridgeshire-local-plan-2018/

https://www.scambs.gov.uk/planning/local-plan-and-neighbourhood-planning/the-adopted-development-plan/south-cambridgeshire-local-plan-2018/

https://www.scambs.gov.uk/planning/local-plan-and-neighbourhood-planning/the-adopted-development-plan/south-cambridgeshire-local-plan-2018/

# 3.5.6 Projects Currently under Consideration by Local Authorities

A planning application search of local authority planning portals was made using criteria of presence of EIA screening request dated between 16/01/2014 and 16/01/2024 (five years prior to search date and five years post search date). Residential housing sites with under 100 units have been screened out as being insignificant and not requiring major changes to infrastructure. The results of the planning portal search are presented in Appendix B.

# 3.6 Outcome of the Assessment of the Local Transport Plan

The outcome of the assessment of the LTP will allow those involved in the decision-making process to gain an insight into whether the LTP needs to be changed to avoid likely significant effects on any European site either alone or in-combination with other plans or projects. These likely significant effects may be in the form of direct impact of a key feature or the management of the feature, where mitigation is needed to maintain the key feature or their management and where compensation will be required as a last resort once all of the previous options have been exhausted.

Consultations will be undertaken as part of the assessment process, if any of the consultees consider that a likely significant effect may occur as a result of any of the policies presented in the LTP then there may be a requirement to proceed to Appropriate Assessment. Project specific Habitats Regulations Assessment will be required to determine any likely significant effects on a European site once specific projects have been sufficiently developed. The application of these assessments is regulated through the Town and Country Planning Act.

# 4 Habitat Regulations Assessment Framework

In accordance with Article 6 (3) of Council Directive 92/43/EEC on the Conservation of Natural Habitats and of Wild Fauna and Flora (the Habitats Directive), as transposed into national law under the Conservation of Habitats and Species Regulations 2017, a HRA is required before consent can be given to a plan (or project) not directly connected with, or necessary to the management of a Natura 2000 site which may give rise to significant effects upon that Natura 2000 site.

In accordance with the Habitats Directive, Member States must adopt measures that maintain and restore habitats listed on Annex IVa and IVb and species listed on Annex II at a 'favourable conservation status' (as defined in Articles 1 and 2). Member States are also required to contribute to a coherent European ecological network (referred to as the 'Natura 2000 Network') by designating Ramsar sites, SACs, SPAs and SCIs. This HRA refers to all designated nature conservation sites are referred to as "European sites".

The HRA process consists of four parts and is termed differently dependent upon whether the HRA is considering a plan or project. The term 'Task' is used in reference to a step of a HRA of a plan and the term 'Stage' in reference to a step of a HRA of a project.

A Competent Authority is defined under Regulation 7 within the Habitats Regulations to include any Minister, government department, public or statutory undertaker, public body of any description or person holding a public office. They have a duty to ensure that the requirements of the Habitats Regulations are satisfied prior to giving consent or other authorisation for a plan or project. The Competent Authority must consult with a Statutory Nature Organisation (eg Natural Resources Wales, Natural England or Scottish Natural Heritage) when deciding whether a plan or project will have an adverse effect. For this Strategic HRA, Natural England are anticipated to act as the Competent Authority.

There are five principle tasks in the HRA Process (Table 4), this report and subsequent consultations will aid CPCA in any decision as to whether the next task is required.

Table 4: HRA Screening Process for a plan

#### Task **Description** Screening is the determination of whether there are likely significant effects 1. Screening upon the relevant features of European Sites. Screening comprises the identification of designated sites within the Zone of Influence. Following this, an assessment of the conservation objectives for each European site is then completed (based on the management plans or the SSSI objectives as appropriate). In-combination effects (identification of potential increased effects in combination with other plans and projects) are also considered. At the level of a Strategic Habitats Regulations Assessment, this comprises an assessment of other plans and proposals on the wider scale (i.e. national, regional and local development plans or similar scale proposals) which are likely to overlap in terms of spatial and temporal effects. The screening itself comprises identification of whether the proposed scheme / development is a source of likely significant effects on the identified European sites.

#### Task **Description** A significant effect on a European site is that which could undermine the conservation objectives and/or management of the site. The likelihood of it occurring is judged on a case-by-case basis, taking account of the precautionary principle and the local circumstances of the site. Proposals to mitigate any significant effects (where effectiveness can be proven), are not considered as part of Task 1 (Screening). If the screening process determines a likely significant effect without mitigation the assessment must proceed to Task 2. 2. Appropriate Appropriate Assessment is triggered if screening identifies the potential for likely significant effects resulting from the proposed development / scheme / Assessment plan. Mitigation can be included at this stage to mitigate any likely significant effects and then screened again including the mitigation. This can be either as a standalone effect, or in-combination with other developments / schemes / plans (including alterations to existing proposals). If the further mitigation measures prescribed at Task 2 cannot avoid adverse 3. Assessment of Alternative effects on the integrity of a European site, this process examines alternative Solutions ways of achieving the objectives of the project or plan that avoid adverse impacts on the integrity of the European site. This stage also includes consideration of the effects of there being no scheme at all – the 'do nothing' approach, which serves to identify the likely future environmental baseline in the absence of the scheme. If no suitable alternative solutions are identified, Task 4 requires an assessment 4. Imperative Reasons of of compensatory measures where, in the light of an assessment of Imperative Overriding Reasons of Overriding Public Interest ("IROPI"), it is deemed that the project or Public Interest plan should proceed. The IROPI justification may relate to either: Human health, public safety, or beneficial consequences of primary importance to the environment; or Any other imperative reasons of overriding public interest, having sought a prior opinion from the European Commission. Consultation with other competent authorities will be required. In making this assessment, it is important to recognise that it will be appropriate to the likely scale, importance and impact of the proposed plan or project. A key outcome of the Appropriate Assessment is to identify whether the integrity of the European site(s) is likely to be adversely affected by the plan/project and whether the conservation status of the primary interest features of the site could be impacted. If it is impossible to avoid or mitigate the adverse impact, it must be demonstrated that there is Imperative Reasons of Overriding Public Interest (IROPI). This is a last resort and should be avoided if possible. Compensatory Task 5 would involve the identification of compensatory measures and the Measures assessment of the effects of these measures. The Habitats Directive requires that such measures employed 'ensure the overall coherence of the network of European sites as a whole is protected'. Compensation measures can include (for example and non-exhaustively): The creation of or re-creation of a comparable habitat which can in time be designated as a European site (and in the meantime is protected as a matter of government policy as if it were a fully designated European site); or

Each task determines whether further tasks in the process are required. The first task identifies likely significant effects by identifying the presence or absence of significance indicators. If the conclusion of Task 1 is that there will be no significant effects on the European site, there is no requirement to undertake further tasks. All the Tasks in the assessment process, including those beyond appropriate assessment are shown overleaf in Figure 2.

existing European site.

The creation or re-creation of a comparable habitat as an extension to an

Evidence must be provided to ensure that the compensatory measures are sufficient to offset the likely harm caused by the proposed development.

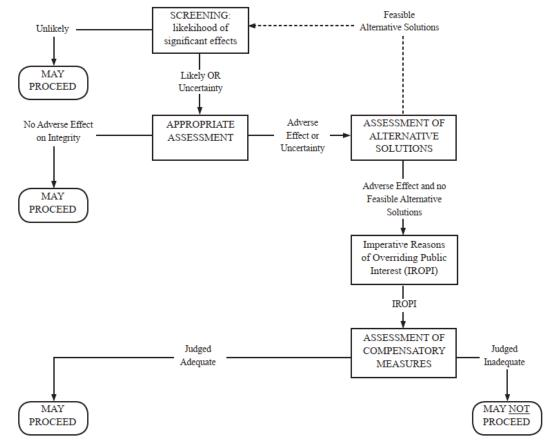


Figure 2: The Habitats Regulations Assessment Process

Source: DMRB HD44/09

# 4.1 Task 1 Screening Method

This report includes the information required to facilitate the Task 1: Screening. Through this process, the likelihood of significant effects as a result of the LTP are assessed. If it is identified that any of the options is likely to result in a significant effect, then this triggers the next task of the assessment - Task 2: Appropriate Assessment.

Task 1 consists of the following key steps as detailed below:

- 1. Conducting a desktop study and obtaining background data to identify European site(s) and their qualifying features which occur within the zone of influence of the plan;
- 2. Identifying the Conservation Objectives of the identified sites;
- Reviewing and assessing the sensitivity of the qualifying features and the likely significant effects of the implementation of the plan on the conservation objectives of the European site(s); and
- 4. Assessing in-combination effects of the proposed development with other plans and projects in the area.

# 5 Identification and Management of the European Sites

# 5.1 Identification of European Sites

The following European sites are within the ZoI (as outlined in Section 4) and will therefore be assessed. The location of these European sites is shown on Drawing 402819-MMD-XX-00-GIS-Y-0004 in Appendix A.

Table 5: Special Areas of Conservation and their key qualifying features

Special Area of Conservation	Annex I habitats that are a primary reason for selection of this site	Annex I habitats present as a qualifying feature, but not a primary reason for selection of this site	Annex II species that are a primary reason for selection of this site	Annex II species present as a qualifying feature, but not a primary reason for site selection	Distance of the SAC feature to the closest part of the plan
Ouse Washes	-	-	Spined loach (Cobitis taenia)	-	Within the territory of the Plan
Nene Washes	-	-	Spined loach (Cobitis taenia)	-	Within the territory of the Plan
Orton Pit	Hard oligo-mesotrophic waters with benthic vegetation of <i>Chara spp</i>	-	Great Crested Newt (Triturus cristatus)	-	Within the territory of the Plan
Fenland	Molinia meadows on calcareous, peaty or clayey-silt-laden soils ( <i>Molinion caeruleae</i> )  Calcareous fens with <i>Cladium mariscus</i> and species of the <i>Caricion davallianae</i>	-	-	Spined loach (Cobitis taenia) Great crested newt (Triturus cristatus)	Within the territory of the Plan
Portholme	Lowland hay meadows (Alopecurus pratensis, Sanguisorba officinalis)	-	-	-	Within the territory of the Plan
Devils Dyke	Semi-natural dry grasslands and scrubland facies on calcareous substrates ( <i>Festuco-Brometalia</i> ) (* important orchid sites)	-	-	-	Forms the boundary of the territory
Eversden and Wimpole Woods	-	-	Barbastelle bats (Barbastella barbastellus)	-	Within the territory of the Plan

Special Area of Conservation	Annex I habitats that are a primary reason for selection of this site	Annex I habitats present as a qualifying feature, but not a primary reason for selection of this site	Annex II species that are a primary reason for selection of this site	Annex II species present as a qualifying feature, but not a primary reason for site selection	Distance of the SAC feature to the closest part of the plan
Barnack Hills and Holes	Semi-natural dry grasslands and scrubland facies on calcareous substrates ( <i>Festuco-Brometalia</i> ) (* important orchid sites)	-	-	-	Within the territory of the Plan

Source: JNCC website (www.JNCC.gov.uk)

Table 6: Special Protection Areas and Ramsar sites and their key qualifying features

Special Protection Area and Ramsar Site	Key Qualifying Features	Distance of the SPA feature to the closest part of the plan
Nene Washes	The site supports an important assemblage of nationally rare breeding birds. In addition, a wide range of raptors occur through the year. The site also supports several nationally scarce plants, and two vulnerable and two rare British Red Data Book invertebrate species have been recorded.  Species/populations occurring at levels of international importance.  Species with peak counts in winter:  Tundra swan ( <i>Cygnus columbianus bewickii</i> ), NW Europe 694 individuals, representing an average of 2.3% of the population (5-year peak mean 1998/9-2002/3)	Within the territory of the Plan
Ouse Washes	The site is one of the most extensive areas of seasonally-flooding washland of its type in Britain.  The site supports several nationally scarce plants, including small water pepper ( <i>Polygonum minus</i> ), whorled water-milfoil ( <i>Myriophyllum verticillatum</i> ), greater water parsnip ( <i>Sium latifolium</i> ), river water-dropwort ( <i>Oenanthe fluviatilis</i> ), fringed water-lily ( <i>Nymphoides peltata</i> ), long-stalked pondweed ( <i>Potamogeton praelongus</i> ), hair-like pondweed ( <i>Potamogeton trichoides</i> ), grass-wrack pondweed ( <i>Potamogeton compressus</i> ), tasteless water-pepper ( <i>Polygonum mite</i> ) and marsh dock Rumex palustris. Invertebrate records indicate that the site holds relict fenland fauna, including the British Red Data Book species large darter dragonfly ( <i>Libellula fulva</i> ) and the rifle beetle ( <i>Oulimnius major</i> ).  The site also supports a diverse assemblage of nationally rare breeding waterfowl associated with seasonally-flooding wet grassland. Assemblages of international importance:  Species with peak counts in winter: 59,133 waterfowl (5-year peak mean 1998/9-2002/2003)  Species/populations occurring at levels of international importance  Species with peak counts in winter:  Tundra swan ( <i>Cygnus columbianus bewickii</i> ), NW Europe 1,140 individuals, representing an average of 3.9% of the population (5-year peak mean 1998/9-2002/3)  Whooper swan ( <i>Cygnus cygnus</i> ), Iceland/UK/Ireland 653 individuals, representing an average of 3.1% of the population (5-year peak mean 1998/9-2002/3)  Eurasian wigeon ( <i>Anas penelope</i> ), NW Europe 22,630 individuals, representing an average of 1.5% of the population (5-year peak mean 1998/9-2002/3)	Within the territory of the Plan

Special Protection Area and Ramsar Site	Key Qualifying Features	Distance of the SPA feature to the closest part of the plan
	Gadwall ( <i>Anas strepera strepera</i> ), NW Europe 438 individuals, representing an average of 2.5% of the GB population (5-year peak mean 1998/9-2002/3)	
	Eurasian teal ( <i>Anas crecca</i> ), NW Europe 3,384 individuals, representing an average of 1.7% of the GB population (5-year peak mean 1998/9-2002/3)	
	Northern pintail ( <i>Anas acuta</i> ), NW Europe 2,108 individuals, representing an average of 3.5% of the population (5-year peak mean 1998/9-2002/3)	
	Northern shoveler ( <i>Anas clypeata</i> ), NW & C Europe 627 individuals, representing an average of 1.5% of the population (5-year peak mean 1998/9-2002/3)	
Upper Nene Valley Gravel Pits	Assemblages of international importance: Species with peak counts in winter: 23,821 individual water birds (5-year peak mean 1999/2000 – 2003/04)	Within the territory of the Plan
	Species/populations occurring at levels of international importance	
	Species with peak counts in winter:	
	Mute swan (Cygnus olor) 629 individuals – wintering 5-year peak mean 1999/2000 – 2003/04 1.7% Britain	
	Gadwall (Anas Strepera) 773 individuals – wintering 5-year peak mean 1999/2000 – 2003/04 2.0% strepera, NW Europe (breeding)	
Wood Walten Fen	The site is within an area that is one of the remaining parts of East Anglia which has not been drained. The fen is near natural and has developed where peat-digging took place in the 19th Century. The site has several types of open fen and swamp communities.  The site supports two species of British Red Data Book plants, fen violet, ( <i>Viola persicifolia</i> ) and fen wood-rush ( <i>Luzula pallidula</i> ).  Woodwalton also supports a large number of wetland invertebrates including 20 British Red Data Book species. Aquatic beetles, flies	Within the territory of the Plan
	and moths are particularly well represented.	
Chippenham Fen	A spring-fed calcareous basin mire with a long history of management, which is partly reflected in the diversity of present-day vegetation.	Within the territory of the Plan
	The invertebrate fauna is very rich, partly due to its transitional position between Fenland and Breckland. The species list is very long, including many rare and scarce invertebrates characteristic of ancient fenland sites in Britain.	
	The site supports diverse vegetation types, rare and scarce plants. The site is the stronghold of Cambridge milk parsley (Selinum carvifolia).	
Wicken Fen	One of the most outstanding remnants of the East Anglian peat fens. The area is one of the few which has not been drained. Traditional management has created a mosaic of habitats from open water to sedge and litter fields.	Within the territory of the Plan
	The site supports one species of British Red Data Book plant, fen violet ( <i>Viola persicifolia</i> ), which survives at only two other sites in Britain. It also contains eight nationally scarce plants and 121 British Red Data Book invertebrates.	
Breckland	The site qualifies under Article 4.1 of t Directive (79/409/EEC) as it is used regularly by 1.0% or more of the Great Britain populations of the following species listed in Annex I in any season:	1km east
	Stone curlew (Burhinus oedicnemus) 115 pairs – breeding 5 year mean (1994 – 98) 60.1% GB	
	Nightjar (Caprimulgus europaeus) 415 males – breeding Count as at 1998 12.2% GB	
	Woodlark (Lullula arborea) 430 pairs – breeding Count as at 1997 28.7% GB	

# 6 Characteristics of the European Sites

Table 7 details the characteristics of the European Sites in terms of the vision, current status and the vulnerabilities of the sites.

**Table 7: Vision and Management of the European Sites** 

European Site	Vision of the site	Current status of species or habitats and vulnerabilities		
		Species or habitats	Status and vulnerabilities	
Ouse Washes SAC, SPA and Ramsar	One of the country's few remaining areas of extensive washland habitat. A long, narrow area of seasonally flooded grassland provides flood storage, set between two channelised rivers. The dykes and rivers hold a great variety of aquatic plants and fauna. The Counter Drain, with its clear water and abundant aquatic plants, is particularly important, and a healthy population of spined loach ( <i>Cobitis taenia</i> ) is known to occur. Wintering water birds regularly exceed 20,000 individuals, including nationally and internationally important numbers of wintering swans and various duck species.	Spined loach Plant assemblage Invertebrate assemblage Tundra swan Whooper swan Eurasian wigeon Gadwall Eurasian teal Northern pintail Northern shoveler	15.0% FAVOURABLE: Areas of improved grassland acta as flood defence. Barriers can act as a refuge for grazing winter ducks and breeding birds. The Hundred Foot River forms a part of the River Great Ouse which runs along the south-eastern boundary of the Ouse Washes. This river supplies water, through slackers, to the internal ditch system during dry, unflooded summers. There is no botanical interest in this river and no evidence that there ever has been.  4.0% UNFAVOURABLE – RECOVERING: A range of actions and timetables have been detailed in the Diffuse Water Pollution Plan agreed by the Environment Agency and Natural England to address pollution of streams and rivers.  81% UNFAVOURABLE - NO CHANGE: Assessment based on the decline of the majority of breeding bird features, some wintering bird features and the loss of extent and quality of neutral grassland feature.  Increased flooding and water quality deterioration are identified in the Site Improvement Plan as issues that are currently impacting or threatening the designated features.	
Nene Washes SAC, SPA and Ramsar	The Nene Washes is one of the country's few remaining areas of washland habitat. It is an extensive area of seasonally flooded wet grassland along channelised river reaches. The site is notable for the diversity of plant and associated animal life within its network of dykes. The site is important for various species of breeding and wintering water birds. Moreton's Leam, a large drainage channel running along the eastern flank of the washes, contains a high density of spined loach.	Spined loach Plant assemblage Invertebrate assemblage Tundra swan Black-tailed godwit Northern pintail Ruff Spotted crake Bewick's swan	20.0% FAVOURABLE 80.0% UNFAVOURABLE – RECOVERING: The continued international importance of the site is dependent on the maintenance of a winter flooding regime and a high, but controlled, summer water table. There is concern about the long-term sustainability of summer water supplies in a region where demand for water (domestic and agricultural) is rising.  Hydrological changes due to flooding and water pollution, specifically elevated phosphate levels, have been identified as issues currently impacting or threatening the condition of the designated features.	
Orton Pit SAC	Extensive pond system, occupying the disused ridge-and-furrow created by clay extraction, contains alkaline water low in nutrients.	Hard oligo-mesotrophic waters with benthic vegetation of Chara spp Great Crested Newt	29.0% FAVOURABLE: Standing open water and canals. Broadleaved, mixed and yew woodland 71.0% UNFAVOURABLE – RECOVERING: Standing open water and canals. Broadleaved, mixed and yew woodland.	

European Site	Vision of the site	Current status of species or habitats and vulnerabilities		
		Species or habitats	Status and vulnerabilities	
	The site supports a total of ten species of charophyte including one of the main English populations of bearded stonewort ( <i>Chara canescens</i> ). Other nationally scarce stonewort species present include <i>Chara aspera</i> , <i>C. contraria</i> , <i>C. pedunculata</i> and <i>Tolypella glomerata</i> . The distribution of Chara species across the site varies according to the age and stage of succession of the ponds.  Orton Pit supports a large population of great crested newts ( <i>Triturus cristatus</i> ). Areas of grassland and scrub around the ponds provide good conditions for breeding, feeding and sheltering newts.		Disease and predation have been identified as threats to the great crested newt population. Other issues that are currently impacting or threatening the designated features include: Inappropriate scrub control, inappropriate weed control and illegal activity at the site (e.g. off-roading, vandalism, arson).	
Fenland SAC	One of the best examples in the United Kingdom of molinia meadows on calcareous, peaty or clayey-silt-laden soils (Molinion caeruleae). Calcareous fens with Cladium mariscus and species of the Caricion davallianae, for which this is considered to be one of the best areas in the United Kingdom. The site also supports a significant presence of both spined loach (Cobitis taenia) and great crested newt (Triturus cristatus).	Molinia meadows on calcareous, peaty or clayey-silt-laden soils (Molinion caeruleae) Spined loach Great Crested Newt	Chippenham Fen and Snailwell Poor's Fen SSSI: 90.0% FAVOURABLE: Fenland, marsh and swamp (lowland) vegetation is as expected. Varied topography with diverse pools provides a range of microhabitats for macroinvertebrates. Large areas dominated by saw sedge. Mosaic of tall herb fen and shorter fen vegetation, with high flora diversity in areas. Broadleaved, mixed and yew woodland is managed with minimal intervention. Developing into interesting wet wood. 10.0% UNFAVOURABLE – RECOVERING: Fen meadows responding well to grazing management. Areas of fen, marsh and swamp undergrazed (2010 season) and hard rush cover increasing. Wicken Fen SSSI: 47.0% FAVOURABLE: Mosaic of reed, water and open wet grassland seems balanced in fen, marsh and swamp areas. Understory and canopy cover within targets ranges. Managed as non-intervention woodland, trees left to grow through maturity and dead wood to be left standing. No non-native species found. 53.0% UNFAVOURABLE – RECOVERING: Areas of Sedge fen and Verrall's fen are gradually becoming too dry. An input of calcareous, low nutrient water is needed to maintain botanical and macroinvertebrate communities. Woodwalton Fen SSSI: 53.0% FAVOURABLE: Broadleaved, mixed and yew woodland (lowland) 45.0% UNFAVOURABLE – RECOVERING: Trend towards coarse grasses dominating sward in fen, marsh and swamp (lowland) areas. Unchecked, this could lead to a decline in species diversity as areas of the fen are changed to reed bed habitat. Drivers of change are prolonged waterlogging during winter and associated phosphate and sediment inputs. Reed growth cover in areas of neutral grassland (lowland) is high. Outside influences, e.g. the timing and duration of flood events and nutrient enrichment,	

European Site	Vision of the site	Current status of species or habitats and vulnerabilities		
		Species or habitats	Status and vulnerabilities	
			are likely to be the primary drivers of this change. Solutions include revision of the Water Level Management Plan, increased grazing and cutting, and targeted use of herbicides	
Portholme SAC	Considered one of the best examples of lowland hay meadow in the country. It is the largest surviving traditionally-managed meadow in the UK, with an area of 104 ha of alluvial flood meadow (7.0% of the total UK resource). There has been a long history of favourable management and very little of the site has been subject to agricultural improvement. It supports a small population of fritillary ( <i>Fritillaria meleagris</i> ).	Lowland hay meadows (Alopecurus pratensis, Sanguisorba officinalis)	UNFAVOURABLE – RECOVERING: Excessive winter flooding and the associated input of phosphates and sediments are having a detrimental effect upon habitats.	
Devils Dyke SAC	Linear earthen barrier thought to be of Anglo-Saxon origin. Hosts the priority habitat type "orchid rich sites". Devil's Dyke consists of a mosaic of <i>Bromus erectus</i> and <i>Bromus erectus</i> – <i>Brachypodium pinnatum</i> calcareous grasslands. It is the only known UK seminatural dry grassland site for lizard orchid ( <i>Himantoglossum hircinum</i> ).	Semi-natural dry grasslands and scrubland facies on calcareous substrates ( <i>Festuco-Brometalia</i> ) (* important orchid sites)	50.0% FAVOURABLE	
			Broadleaved, mixed and yew woodland comprises mature trees, young trees, roots covered in mosses, open scrub and plentiful dead wood.	
			Calcareous grassland determined as having acceptable extent of important plant communities, proportion of herbs in the sward, frequency of the characteristic plant species, limited agricultural weeds and other coarse species, as well as having an appropriate sward height and a lack of plant litter.  50.0% UNFAVOURABLE - RECOVERING	
			Low tree and scrub cover, and areas of bare ground caused by rabbit activity are cause for concern in some areas of calcareous grassland.	
			Plant community in areas is not the characteristic chalk grassland that is a notified feature of this SSSI.	
			Continued careful management by appropriate grazing and cutting, combined with rabbit control, should encourage the establishment of chalk grassland in time.	
			Inappropriate scrub control and air pollution (atmospheric nitrogen deposition) have been identified as issues that are currently impacting or threatening the condition of the features.	
Eversden and Wimpole Wood SAC	The site comprises a mixture of ancient coppice woodland and high forest woods, likely to be of more recent origin. A colony of barbastelle ( <i>Barbastella barbastellus</i> ) is associated with the trees in Wimpole Woods. These trees are used as a summer maternity roost. Bats also use the site as a foraging area and as a flight path. Considered to be one of the best areas in the UK for this bat species.	Barbastelle bats	40.0% FAVOURABLE 60.0% UNFAVOURABLE - RECOVERING Issues impacting or threatening the condition of the features: Nearby barbastelle roosts and foraging sites are not protected, bats have limited area in which to roost/forage, woodland management, air pollution (atmospheric nitrogen deposition).	

European	Vision of the site	Curre	FAVOURABLE Area of species-rich grassland has increased from the 1980s baseline due to ongoing scrub removal and grazing management. Average herb cover c. 70.0%; average Brachypodium cover c. 10.0%; bare ground cover low. Small areas with individual ragwort plants but cover falls below the threshold for concern. Varied sward height throughout site. Litter mainly absent. Change in the distribution of Man Orchid ( <i>Aceras anthropophora</i> ), public access/disturbance and air pollution (atmospheric nitrogen deposition) have been identified as issues that are currently impacting or threatening the condition of SAC features.  42.0% FAVOURABLE Habitat is managed appropriately in some areas of the site, and key bird species remain in appropriate numbers. Minimum intervention in areas of woodland. Structure is varied and there is no evidence of non-native species encroachment. Ground flora as expected for this site. 58.0% UNFAVOURABLE – RECOVERING Parts of the site are not appropriately managed, which will eventually lead to a loss of bird feeding habitat. There are a number of invasive plants recorded on the site: Floating pennywort ( <i>Hydrocotyle ranunculoides</i> ) New Zealand Pigmy Weed ( <i>Crassula helmsii</i> ) Nuttall's Pondweed ( <i>Elodea nuttallii</i> ) Off site development can cause disturbance. A lack of grazing within the site is leading to succession for short grassland to rank grassland, scrub and woodland, which whilst desirable in some areas can, if left unchecked, lead to loss of suitable habitat for key species. Access by people and dogs both on and off of pubic rights of way is a significant cause of disturbance in some areas. The site is also subject to a variety of recreational activities including fishing & water sports.	
Site		Species or habitats	Status and vulnerabilities	
	Other bat species recorded include: Pipistrelles (Pipistrellus pygmaeus and P. pipistrellus), brown long-eared (Plecotus auritus), Natterer's (Myotis nattereri) and noctule (Nyctalus noctule).			
Barnack Hill and Holes SAC	An area of Jurassic Limestone grassland which has developed on the site of a disused mineral quarry. The grassland is of a type which is characteristic of eastern England and which is now scarce in Britain because of reclamation for agriculture.	Semi-natural dry grasslands and scrubland facies on calcareous substrates ( <i>Festuco-Brometalia</i> ) (*important orchid sites)	Area of species-rich grassland has increased from the 1980s baseline due to ongoing scrub removal and grazing management.  Average herb cover c. 70.0%; average Brachypodium cover c. 10.0%; bare ground cover low.  Small areas with individual ragwort plants but cover falls below the threshold for concern. Varied sward height throughout site. Litter mainly absent.  Change in the distribution of Man Orchid ( <i>Aceras anthropophora</i> ), public access/disturbance and air pollution (atmospheric nitrogen deposition) have been identified as issues that are currently impacting or threatening the	
Upper Nene Valley Gravel Pits SPA and Ramsar	characteristic of eastern England and which is now scarce in Britain because of reclamation for agriculture.  This chain of both active and disused sand and gravel pits form an extensive series of shallow and deep open waters which occur in association with a wide range of marginal features, such as sparsely-vegetated islands, gravel bars and shorelines and habitats including reedswamp, marsh, wet ditches, rush pasture, rough grassland and scattered scrub.  This range of habitats and the varied topography of the lagoons provide valuable resting and feeding conditions for concentrations of wintering waterbirds, especially ducks and waders. Species such as golden plover and lapwing also spend time feeding and roosting on surrounding agricultural land outside the Ramsar site.  Substrates (Festuco-Brometalia) (*important orchid sites)  Mute swan  Gadwall  From table s		Habitat is managed appropriately in some areas of the site, and key bird species remain in appropriate numbers.  Minimum intervention in areas of woodland. Structure is varied and there is no evidence of non-native species encroachment. Ground flora as expected for this site.  58.0% UNFAVOURABLE – RECOVERING Parts of the site are not appropriately managed, which will eventually lead to a loss of bird feeding habitat.  There are a number of invasive plants recorded on the site: Floating pennywort ( <i>Hydrocotyle ranunculoides</i> ) New Zealand Pigmy Weed ( <i>Crassula helmsii</i> ) Nuttall's Pondweed ( <i>Elodea nuttallii</i> ) Off site development can cause disturbance. A lack of grazing within the site is leading to succession for short grassland to rank grassland, scrub and woodland, which whilst desirable in some areas can, if left unchecked, lead to loss of suitable habitat for key species.  Access by people and dogs both on and off of pubic rights of way is a significant	
Wood Walten Fen Ramsar	The site consists of a range of wetland communities, once characteristic of large areas of the East Anglian fens but now restricted to a few isolated sites. The site includes several	Open fen and swamp Fen violet, fen wood-rush Invertebrate assemblage	53.0% FAVOURABLE: Broadleaved, mixed and yew woodland (lowland) 45.0% UNFAVOURABLE – RECOVERING: Trend towards coarse grasses dominating sward in fen, marsh and swamp (lowland) areas. Unchecked, this could lead to a decline in species diversity as areas of the fen are changed to	

European	Vision of the site	Current status of species or habitats and vulnerabilities						
Site		Species or habitats	reed bed habitat. Drivers of change are prolonged waterlogging during winter and associated phosphate and sediment inputs.  Reed growth cover in areas of neutral grassland (lowland) is high. Outside influences, e.g. the timing and duration of flood events and nutrient enrichment, are likely to be the primary drivers of this change. Solutions include revision of the Water Level Management Plan (WLMP; revised 2014/15), increased grazing and cutting, and targeted use of herbicides.  2.0% UNFAVOURABLE - NO CHANGE: In lowland fen, march and swamp areas cover of large graminoids indicated a longer-term negative trend of larger, coarse dominant grasses taking an increasing proportion of the sward, which could lead to loss of diversity and prolonged water logging. Revision of WLMP and NNR management plan (2015 – 2020) to address issues.  Standing open waters and canals are adversely impacted by siltation and pollution via agricultural run-off.  Issues impacting or threatening the condition of the features: Water pollution (elevated nutrient levels), hydrological changes (winter flood water introduces high nutrient and silt load) and air pollution (atmospheric nitrogen deposition).					
	types of open fen and swamp communities, a relict area of acid peat, some mixed fen and an important network of ditches. The site supports an appreciable assemblage of wetland plants and invertebrates.		and associated phosphate and sediment inputs.  Reed growth cover in areas of neutral grassland (lowland) is high. Outside influences, e.g. the timing and duration of flood events and nutrient enrichment, are likely to be the primary drivers of this change. Solutions include revision of the Water Level Management Plan (WLMP; revised 2014/15), increased grazing and cutting, and targeted use of herbicides.  2.0% UNFAVOURABLE - NO CHANGE: In lowland fen, march and swamp areas cover of large graminoids indicated a longer-term negative trend of larger, coarse dominant grasses taking an increasing proportion of the sward, which could lead to loss of diversity and prolonged water logging. Revision of WLMP and NNR management plan (2015 – 2020) to address issues.  Standing open waters and canals are adversely impacted by siltation and pollution via agricultural run-off.  Issues impacting or threatening the condition of the features: Water pollution (elevated nutrient levels), hydrological changes (winter flood water introduces					
Chippenham Fen Ramsar	A spring-fed calcareous basin mire with a long history of management. The site is notable for its ecological diversity, from characteristic sedge fen to fen meadow, chalk grassland, willow (Alnus/Salix) carr and ancient woodland. More than 300 species of flowering plants have been recorded, including very rare, regionally rare or local species, as have several rare invertebrates (moths). A notable assemblage of breeding birds includes common snipe (Gallinago gallinago), Eurasian woodcock (Scolopax rusticola), common nightingale (Luscinia megarhynchos), reed warbler (Acrocephalus spp.) and common grasshopper warbler (Locustella naevia). Scrub is periodically removed, and the fen meadows are mown.	A spring-fed calcareous basin mire with a long history of management, which is partly reflected in the diversity of present-day vegetation. The invertebrate fauna is very rich, partly due to its transitional position between Fenland and Breckland. The species list is very long, including many rare and scarce invertebrates characteristic of ancient fenland sites in Britain. The site supports diverse vegetation types, rare and scarce plants. The site is the stronghold of Cambridge milk parsley (Selinum carvifolia).	90.0% FAVOURABLE: Fenland, marsh and swamp (lowland) vegetation is as expected. Varied topography with diverse pools provides a range of microhabitats for macroinvertebrates. Large areas dominated by saw sedge. Mosaic of tall herb fen and shorter fen vegetation, with high flora diversity in areas.  Broadleaved, mixed and yew woodland is managed with minimal intervention. Developing into interesting wet wood.					

European	Vision of the site	Curr	Status and vulnerabilities  47.0% FAVOURABLE: Woodland passed on all but one target - presence of saplings and young trees. Understory and canopy cover within target ranges. Managed as non- intervention woodland, trees left to grow through maturity and dead wood to be left standing. Dead wood apparent, although mainly fallen. No non-native species found. No evidence of deer damage, but advice given to continue to monitor for deer presence. Ground flora completely referable to NVC community although sparse cover in some dense areas.  Balance of reed, water and open wet grassland seems balanced in the lowland fen, marsh and swamp areas. Grazing by large herbivores should continue as part of the desired management of the area. It is recommended that any future surveys of this unit should also focus on the more southerly areas which were missed in this assessment, if suitable to do so.  53.0%: UNFAVOURABLE – RECOVERING Areas of Sedge Fen and Verrall's Fen are gradually becoming too dry and an input of calcareous, low nutrient status water is needed to maintain notified botanical communities and invertebrate habitats. A Water Level Management Plan has been implemented to address the problem.  Work carried out on the nearby river system to prevent flooding in the 1960s means that the site no longer receives the amount of winter water as it did in the past. This has brought about a lowering of the water table over the past 40 years.  FAVOURABLE  The component of the SPA which is close to the CPCA territory is the Breckland Farmland SSSI. This area is noted for stone curlew which use the fields for nesting. Spring sown crops that develop slowly are ideal in providing suitable nesting conditions. Areas of autumn sown crops or those that grow to greater than 10cm in height or cover greater than 10% of the ground surface by late May are generally avoided.		
Site		Species or habitats	Status and vulnerabilities		
Wicken Fen Ramsar	This site is a marginal remnant of the original peat fenland of the East Anglian basin. It has been preserved as a flood catchment area and its water level is controlled by sluice gates. The vegetation has a strongly mosaic character due to extensive peat-cutting and different systems of crop exploitation. Areas of the site subjected to frequent cutting have a greater species diversity including many sedges, rushes, spike rushes and marsh orchids with corresponding insect associations. Vegetation invasion by bushes resulting in closed Frangula carr, has occurred in the absence of mowing. The dykes, abandoned clay pits and the main lode support many aquatic angiosperms. Wildfowl interests include, mallard, teal, wigeon, shoveler, pochards and tufted duck.	Mosaic of habitats from open water to sedge and litter fields. Fen violet.	Woodland passed on all but one target - presence of saplings and young trees. Understory and canopy cover within target ranges. Managed as non-intervention woodland, trees left to grow through maturity and dead wood to be left standing. Dead wood apparent, although mainly fallen. No non-native species found. No evidence of deer damage, but advice given to continue to monitor for deer presence. Ground flora completely referable to NVC community although sparse cover in some dense areas.  Balance of reed, water and open wet grassland seems balanced in the lowland fen, marsh and swamp areas. Grazing by large herbivores should continue as part of the desired management of the area. It is recommended that any future surveys of this unit should also focus on the more southerly areas which were missed in this assessment, if suitable to do so.  53.0%: UNFAVOURABLE – RECOVERING  Areas of Sedge Fen and Verrall's Fen are gradually becoming too dry and an input of calcareous, low nutrient status water is needed to maintain notified botanical communities and invertebrate habitats. A Water Level Management Plan has been implemented to address the problem.  Work carried out on the nearby river system to prevent flooding in the 1960s means that the site no longer receives the amount of winter water as it did in the past. This has brought about a lowering of the water table over the past 40		
Breckland SPA	The remnants of dry heath and grassland which have not been planted with coniferous plantation support heathland breeding birds, where grazing by rabbits and sheep is sufficiently intense to create short turf and open ground. These breeding birds have also adapted to live in forestry and arable habitats. Woodlark and nightjar breed in clear-fell and open heath areas, whilst stone curlews establish nests on open ground provided by arable cultivation in the spring, as well as on Breckland grass-heath.	Dry heath and grassland	The component of the SPA which is close to the CPCA territory is the Breckland Farmland SSSI. This area is noted for stone curlew which use the fields for nesting. Spring sown crops that develop slowly are ideal in providing suitable nesting conditions. Areas of autumn sown crops or those that grow to greater than 10cm in height or cover greater than 10% of the ground surface by late		

Source: JNCC, Natural England

# 7 Assessment of Likely Effects

## 7.1 Screening

Each policy within the LTP has been assessed in terms of whether an adverse impact on European Sites is likely based on the description of that policy's objectives. Table 8 assesses each policy and identifies those policies where an adverse impact is possible (shaded) and also where implementing the policy is considered to lead to beneficial effects.

Table 8: Assessment of Policies and Identification their Potential Impacts

Policy	Potential Impact
Deliver strategic transport and complementary connectivity infrastructure	This policy contains nine projects which have the objective of enabling development across the region. These are explored in detail in Section 7.2. No impact envisaged.
Early engagement with developers	No impact envisaged. This policy will encourage local planning and highway authorities to engage with developers.
Secure developer contributions for strategic and local infrastructure	Potential for beneficial effects through reductions in transport impacts from new developments. This policy encourages sustainable transport systems.
Support the provision of sustainable connectivity to and within developments	Potential for beneficial effects through reduced car journeys and improvements in air quality.
Ensure developers provide sufficient transport capacity and connectivity to support and meet the requirements arising from development	No impact envisaged. This policy sets out a number of requirements to be placed on developers to provide sustainable transport infrastructure, mitigate any cumulative impacts arising and make provision for monitoring targets for reducing transport impacts.
The design of parking	No impact envisaged. Parking provision will be targeted at urban centres and this policy encourages use of electric vehicles and requires improved walking and cycling facilities as well as links to public transport which should encourage fewer car journeys
Support measures to reduce peak demand on the highway network	Potential for beneficial effects through reduced car journeys and improvements in air quality. This policy will encourage less use of private cars for short journeys and reduce the need to travel.
Improve the accessibility and connectivity of our public transport links to expand our labour market catchments	Potential for beneficial effects through reduced car journeys and improvements in air quality through making public transport more attractive.
Invest in our highway network to improve accessibility	Highway development that leads to increases in traffic may cause deterioration of European sites that are sensitive to air pollution. Road runoff may become polluted which could increase pollutant loadings on surface watercourses receiving rainfall run off. New roads located adjacent to European sites may increase disturbance to key species.
Support improvements to our transport infrastructure to enable efficient access for freight travelling to Felixstowe and Harwich, particularly by rail	Highway development that leads to increases in traffic may cause deterioration of European sites that are sensitive to air pollution. Road runoff may become polluted which could increase pollutant loadings on surface watercourses receiving rainfall run off. New roads located adjacent to European sites may increase disturbance.

Policy	Potential Impact
	Increasing use of rail freight would be expected to have positive effects on air quality across the region. This policy will seek to improve existing rail freight links with the purpose of reducing HGV use of the A14.
Support improved road and rail connectivity to nearby airports, in particular at Stansted	Increasing the capacity of passenger rail and coach services would be expected to have positive effects on air quality across the region. This policy will encourage less reliance on private car journeys.
Support the region's visitor economy through efficient passenger connectivity at Harwich	Highway development that leads to increases in traffic may cause deterioration of European sites that are sensitive to air pollution. Road runoff may become polluted which could increase pollutant loadings on surface watercourses receiving rainfall run off. New roads located adjacent to European sites may increase disturbance. This policy could lead to an increased number of car journeys from Harwich along the existing road network.
Work in partnership with port and airport operators to encourage sustainable commuting patterns to their sites for workers commuting from within the Combined Authority	Potential for beneficial effects through reduced car journeys and improvements in air quality. This policy will encourage less reliance on single occupant car journeys and encourage for sustainable modes of transport.
Improving connectivity to international gateways and larger centres	Highway development that leads to increases in traffic may cause deterioration of European sites that are sensitive to air pollution. Road runoff may become polluted which could increase pollutant loadings on surface watercourses receiving rainfall run off. New roads located adjacent to European sites may increase disturbance.
	Increasing the capacity of passenger rail and coach services would be expected to have positive effects on air quality across the region. This policy will encourage less reliance on private car journeys.
Delivering an integrated transport network navigable by passengers who are visiting the region for the first time	No impact envisaged, this policy relates to the provision of passenger information.
Delivering sustainable transport connectivity to tourist destinations in rural areas	Potential for beneficial effects through reduced car journeys and improvements in air quality. This policy supports the creation of sustainable travel options.
Providing sufficient space and appropriate infrastructure for coach services to manage the impacts of day visitors on our highway and parking infrastructure	Potential for beneficial effects through reduced car journeys and improvements in air quality. This policy will seek to make tourist journeys by coach more attractive.
Invest in our rail and highway networks to allow our firms,	Highway development that leads to increases in traffic may cause deterioration of European sites that are sensitive to air pollution. Road runoff may become polluted which could increase pollutant loadings on surface watercourses receiving rainfall run off. New roads located adjacent to European sites may increase disturbance.
organisations and workers to trade and travel easily across the country and abroad	Increasing the capacity of passenger and freight rail services would be expected to have positive effects on air quality across the region. This policy will encourage less reliance on private car journeys and make using rail for freight more attractive.
Improve local connectivity to bring firms and organisations in our towns and cities closer together	No impact envisaged. Any changes to urban transport patterns would not be expected to effect European Sites. This policy will encourage walking, cycling and use of mass transit systems.
Promoting rail freight	Potential for beneficial effects through increasing use of rail freight with positive effects on air quality across the region. This policy will encourage moving freight onto the rail system.
Promoting and enforcing appropriate Heavy Commercial Vehicle routing	No impact envisaged. This policy will encourage commercial vehicles to use the strategic road network rather than minor roads.
Promoting sustainable urban freight distribution	No impact envisaged, any changes to freight movements in urban areas would not be expected to have any effect on European Sites.

Policy	Potential Impact
Improving road freight facilities	No impact envisaged. This policy seeks to improve the provision of driver rest areas and encourage urban edge click and collect as well as freight consolidation to reduce vehicles entering urban areas.
Supporting efficient air freight and the aviation sector	No impact envisaged. This policy will maintain existing access provisions to airports.
Managing the risks to the transport network presented by climate change	No impact. This policy will require any new development to take account of climate change effects.
Sustainable road network maintenance	No impacts envisaged. This policy will encourage use of sustainable materials and promote asset management systems that reduce environmental impacts.
Utilising proven technologies as they become available to help the transport network adapt to the challenges presented by climate change	No impacts envisaged. This policy will encourage the adoption of appropriate technology.
Standardising highways and transport asset maintenance standards and performance indicators	No impact envisaged. This policy deals with the management of maintenance.
Supporting highway authorities in minimising the whole life costs of the highway	No impact envisaged. This policy deals with cost control.
Addressing the challenges of climate change and enhancing our communities and environment	Measures which address climate change impacts are unlikely to cause significant negative effects on European Sites and may cause improvements through improved air and water quality.
A multi-agency approach to improving road safety	No impact envisaged. This policy covers the management of safety across various responsible organisations.
Continuous and comprehensive monitoring and evaluation of key road safety indicators	No impact envisaged. This policy requires the authority to manage safety across the transport network.
Support improvement in road user behaviour through education, training and publicity programmes	No impact envisaged. This policy deals with education.
Adoption of the Safe System Approach into the mainstream of highway engineering	No impact envisaged. This policy deals with modifying highway infrastructure where safety improvements have been identified.
Addressing personal safety and security issues	No impact envisaged. This policy deals with safety of members of the public.
Improving the security of public transport stops, stations and hubs	No impact envisaged. This policy covers passenger safety.
Supporting and promoting demand-responsive community transport services	Potential for beneficial effects through reduced car journeys and improvements in air quality. This policy will encourage community transport schemes.
Facilitating access to education and wider mobility for vulnerable children	No impact envisaged. This policy deals with the provision of transport for a small number of people.
Improving the accessibility of transport infrastructure	No impact envisaged. This policy deals with accessibility to transport systems.
Promoting the provision of accessible transport information	No impact envisaged. This policy deals with provision of information.
Optimise the use of new technologies in improving accessibility	No impact envisaged. This policy deals with accessibility to transport systems.
Improve our public transport to provide an affordable alternative to the car	Potential for beneficial effects through reduced car journeys and improvements in air quality. This policy will encourage improved provision of public transport.
Increase the affordability of travelling by bus and rail	Potential for beneficial effects through reduced car journeys and improvements in air quality. This policy will make using public transport more attractive.

Policy	Potential Impact
Access to education	No impact envisaged. This policy may lead to reduced private car journeys by provision of transport to educational centres, but this is not expected to have any effects on European Sites.
Access to non-emergency health and social care and other key services and amenities	No impact envisaged. This policy may lead to reduced private car journeys by provision of transport to healthcare facilities, but this is not expected to have any effects on European Sites.
Digital inclusion	No impact is envisaged. This policy deals with information technology.
Promote and support research, innovation and engagement work undertaken by Smart Cambridge	No impact is envisaged. This policy promotes the use of information technology to manage data.
Provide the infrastructure which will enable the uptake and optimisation of new transport and digital connectivity technologies	Potential for beneficial effects through increased use of electric vehicles reducing emissions and improving air quality. This policy encourages the use of technology to monitor and manage vehicle movements which may increase transport efficiency, reducing vehicle emissions.
Guiding the development of a regulatory framework under which new transport technology providers operate	No impact is envisaged. This policy deals with regulating technology.
Align policies for Public Rights of Way across Cambridgeshire and Peterborough	No impact is envisaged. This policy seeks to promote a common management plan across the combined authority.
Improve access to the green spaces for all	Increased public access to European sites could cause deterioration of habitats and disturbance of species.
Develop a network which is safe and encourages healthy activities	No impact is envisaged. This policy deals with pedestrian safety.
Integrate new development into the Public Rights of Way network without damaging the countryside	No impact is envisaged. This policy will protect existing right of way from development.
Make available high quality, definitive information, maps and records on the network	No impact is envisaged. This policy deals with the provision of information.
Ensure the network is complete to meet the needs of todays' users and land managers	No impact is envisaged. This policy seeks to enhance the public rights of way network where appropriate.
Support better land and waterway management	No impact is envisaged. This policy considers the management of green spaces.
Support travel plan development and implementation of travel plan measures within workplaces to ensure healthy, safe, low carbon travel options for commuters are actively encouraged and supported	Potential for beneficial effects through reduced car journeys and improvements in air quality.
Ensure the adoption and enforcement of local travel plan guidance, for new planning applications	Potential for beneficial effects through reduced car journeys and improvements in air quality.
Promote existing and new walking and cycling routes to commuters and residents	Potential for beneficial effects through reduced car journeys and improvements in air quality.
Continue to promote cycle training in schools and for adults	Potential for beneficial effects through reduced car journeys and improvements in air quality.
Improve availability, type and quality of information on sustainable modes ensuring health and air quality benefits are emphasised	Potential for beneficial effects through reduced car journeys and improvements in air quality.
Reducing physical inactivity through active travel infrastructure, education, training and promotion	Potential for beneficial effects through reduced car journeys and improvements in air quality.
Reducing air pollution through supporting zero and low emissions transport options and developing green infrastructure	Any measures implemented through this policy would have beneficial effects on European Sites through reduced air pollution.

Policy	Potential Impact
Improving street scene / public realm to improve safety	No impact envisaged. This policy will have no effects on European Sites.
Increasing ability to access health care and leisure facilities / amenities	No impact envisaged. This policy will have no effects on European Sites.
Increasing ability to access to wider opportunities - employment, social activities	No impact envisaged. This policy will have no effects on European Sites.
Monitoring and reducing noise pollution from the road network Monitoring and reducing noise pollution from airports Monitoring and reducing noise pollution from the railway network Monitoring and reducing noise pollution from construction	Any measures implemented through this policy would have beneficial effects on European Sites through reduced noise pollution
Reducing vehicle emissions	Any measures implemented through this policy would have beneficial effects on European Sites through improved air quality.
Keeping emissions low in the future	Any measures implemented through this policy would have beneficial effects on European Sites through improved air quality.
Improving public health	This policy is aimed at encouraging use of sustainable modes of transport and so should lead to improvements in air quality through reduction in car journeys.
Protection and enhancement of the natural environment	Any measures implemented through this policy would have beneficial effects on European Sites.
Improving sustainable access to the natural environment	No impact is envisaged. This policy will make sustainability a key factor in managing access to sensitive sites.
Delivering green infrastructure	No impact is envisaged. This policy focusses on providing non-vehicle transport routes in urban areas.
Work with our local highway and planning authority partners to enhance and protect our built and historic environment	No impact envisaged. This policy deals with development in the built environment.
Utilising new technologies as they become available to minimise the environmental impacts of transport	Any measures implemented through this policy would have beneficial effects on European Sites.
Managing and reducing transport emissions	Any measures implemented through this policy would have beneficial effects on European Sites.
Encouraging and enabling sustainable alternatives to the private car including reducing the need to travel	Any measures implemented through this policy would have beneficial effects on European Sites.
Support an increased number of walking trips by establishing safe, interconnected pedestrian connections between key destinations across our cities and towns	No impact envisaged. This policy will be used in urban areas to increase the number of walking trips made over short distances.
Ensure that new developments provide a high-quality walking environment	No impact envisaged. This policy will be used in urban areas to increase the number of walking trips made over short distances.
Enhance and expand cycling infrastructure across Cambridgeshire and Peterborough, including connecting links to surrounding towns, villages and rural areas	Potential for beneficial effects through reduced car journeys and improvements in air quality.
Provide secure, conveniently located cycle parking that meets demand	Potential for beneficial effects through reduced car journeys and improvements in air quality.
Ensure that new developments provide a high-quality cycling environment as well as linkages into the existing cycle network and new links to key destinations	Potential for beneficial effects through reduced car journeys and improvements in air quality.

Policy	Potential Impact
Promote cycling as a healthy, convenient and environmentally friendly mode of transport to residents, businesses and visitors including the uptake of new cycle technologies such as affordable e-bikes	Potential for beneficial effects through reduced car journeys and improvements in air quality.
Embed cyclists needs in the design stage of new transport infrastructure	No impact is envisaged. Increasing use of cycles would be expected to have positive effects on air quality across the region.
Explore new methods of ticketing to improve the ease and affordability of travel, including across transport modes and operators	No impact is envisaged. Increasing use of mass transit would be expected to have positive effects on air quality across the region.
Improve journey information to maximise the ease of travelling by public transport	No impact is envisaged. Increasing use of mass transit would be expected to have positive effects on air quality across the region.
Support the delivery of new and improved integrated, multi-modal transport hubs	No impact is envisaged. Increasing use of mass transit would be expected to have positive effects on air quality across the region.
Support additional Park & Ride provision, in conjunction with CAM, where fully integrated into local transport networks	No impact is envisaged as there are no designated sites within towns and cities which would be affected by park and ride facilities.
Explore different mechanisms to help deliver a more integrated, coherent rural transport network, in collaboration with operators, local councils, communities and stakeholders	No impact is envisaged. Increasing use of mass transit would be expected to have positive effects on air quality across the region.
Work with operators to develop a frequent, attractive rural bus network, forming the backbone of the rural public transport network	No impact is envisaged. Increasing use of mass transit would be expected to have positive effects on air quality across the region.
Support local community transport, fully integrated into the rural public transport network, for communities not served by the bus or rail network	No impact is envisaged. Increasing use of mass transit would be expected to have positive effects on air quality across the region.
Support the continued development of urban bus networks by working in partnership with bus operators and local authorities to improve service quality, reliability and frequency	No impact is envisaged. Increasing use of mass transit would be expected to have positive effects on air quality across the region.
Deliver transformational mass transit within our cities to support growth and deliver a step-change in accessibility	No impact is envisaged. Increasing use of mass transit would be expected to have positive effects on air quality across the region.
Support measures to better manage demand for road space following the provision of high-quality public transport infrastructure	No impact is envisaged. Increasing use of mass transit would be expected to have positive effects on air quality across the region.
Providing sufficient space and appropriate infrastructure for coach services	No impact is envisaged. Increasing use of mass transit would be expected to have positive effects on air quality across the region.
Integrating coach services with wider public transport and highway networks	No impact is envisaged. Increasing use of mass transit would be expected to have positive effects on air quality across the region.
Support measures to deliver a more reliable, integrated, passenger-friendly rail network	No impact is envisaged. Increasing use of mass transit would be expected to have positive effects on air quality across the region.
Facilitate improvements to our rail stations to improve the experience of travelling by train	No impact is envisaged. Increasing use of mass transit would be expected to have positive effects on air quality across the region.
Explore options to expand the rail network to link to new settlements, corridors and growth areas	Potential impact if new railway corridors were placed through or adjacent to European Sites. Any proposed new development would be assessed through the planning system.

Policy	Potential Impact				
Support frequency and journey time enhancements our rural and intercity rail links to improve connectivity and capacity	No impact is envisaged. Increasing use of mass transit would be expected to have positive effects on air quality across the region.				
Identifying a Key Route Network	No impact envisaged. This policy will identify the strategic road network to manage its maintenance.				
Promoting more efficient use of the existing network	Potential for beneficial effects through improvements in air quality from reduced congestion.				
Aligning approaches to management and maintenance	No impact envisaged; this policy deals with ensuring CPCA highway maintenance activities are coordinated with Dept for Transport and Highways England.				
The design of parking	No impact envisaged. Parking provision will be targeted at urban centres.				
Managing parking demand	No impact envisaged. Parking provision will be targeted at urban centres.				
Parking technology and implications of disruptive technology	No impact envisaged. Parking provision will be targeted at urban centres.				
Improve our highway network to alleviate congestion, improve reliability and enhance our region's accessibility	Highway development that leads to increases in traffic may cause deterioration of European sites that are sensitive to air pollution. Road runoff may become polluted which could increase pollutant loadings on surface watercourses receiving rainfall run off. New roads located adjacent to European sites may increase disturbance.				
Support improvements on regional and national corridors to improve accessibility to the rest of the UK and abroad	Highway development that leads to increases in traffic may cause deterioration of European sites that are sensitive to air pollution. Road runoff may become polluted which could increase pollutant loadings on surface watercourses receiving rainfall run off. New roads located adjacent to European sites may increase disturbance.				

Source: Mott MacDonald

The following policies are considered to have the potential for adverse effects on European sites due to the effects of their implementation:

- Invest in our highway network to improve accessibility;
- Support improvements to our transport infrastructure to enable efficient access for freight travelling to Felixstowe and Harwich, particularly by rail;
- Support the region's visitor economy through efficient passenger connectivity at Harwich;
- Improving connectivity to international gateways and larger centres;
- Invest in our rail and highway networks to allow our firms, organisations and workers to trade and travel easily across the country and abroad;
- To improve access to the green spaces for all;
- Explore options to expand the rail network to link to new settlements, corridors and growth areas;
- Improve our highway network to alleviate congestion, improve reliability and enhance our region's accessibility; and
- Support improvements on regional and national corridors to improve accessibility to the rest of the UK and abroad.

# 7.2 Assessment of Impacts

The individual projects undertaken in accordance with the LTP are likely to involve a variety of construction and operation activities which could potentially result in a significant effect on a European site. Each policy considered to have a potential to cause an adverse effect on a European site is

assessed against the direct and indirect impacts in Table 9. Table 10 assesses each policy element against anticipated impacts considered appropriate for the types of projects a transport plan would be expected to promote. Impacts have been split into direct and indirect:

- Direct Impacts
  - Habitat loss (including loss of breeding and resting sites);
  - Habitat fragmentation (including changes to habitat structure and function);
  - Wildlife casualties (due to increased frequency of traffic); and
  - Disturbance and/or displacement of species due to increased frequency of transport.
- Indirect Impacts
  - Air pollution for designated sites within 200m (DMRB Vol 11 Section 3 Part 1);
  - Noise and vibration;
  - Artificial lighting;
  - Water pollution; and
  - Contamination.

**Table 9: Policies with Potential Adverse Effects** 

Policy	Direct Effects Indirect Effects								
	Habitat loss (including loss of breeding and resting sites);	Habitat fragmentation (including changes to habitat structure and function);	Wildlife casualties (due to increased frequency of traffic)	Disturbance and/or displacement of species due to increased frequency of	Air pollution for designated sites within 200m	Noise and vibration;	Artificial lighting;	Water pollution	Contamination
Invest in our highway network to improve accessibility	Yes	Yes	Yes	Yes	Yes	Yes	Yes	Yes	Ye s
Support improvements to our transport infrastructure to enable efficient access for freight travelling to Felixstowe and Harwich, particularly by rail	No	No	Yes	Yes	Yes	Yes	Yes	Yes	Ye s
Support the region's visitor economy through efficient passenger connectivity at Harwich	No	No	Yes	Yes	Yes	Yes	No	Yes	Ye s

Policy	Direct Effects				Indirect Effects				
	Habitat loss (including loss of breeding and resting sites);	Habitat fragmentation (including changes to habitat structure and function);	Wildlife casualties (due to increased frequency of traffic)	Disturbance and/or displacement of species due to increased frequency of	Air pollution for designated sites within 200m	Noise and vibration;	Artificial lighting;	Water pollution	Contamination
Improving connectivity to international gateways and larger centres;	No	No	Yes	Yes	Yes	Yes	No	Yes	Ye s
Invest in our rail and highway networks to allow our firms, organisations and workers to trade and travel easily across the country and abroad	No	No	Yes	Yes	Yes	Yes	No	Yes	Ye s
To improve access to the green spaces for all	No	No	No	Yes	No	Yes	No	No	No
Explore options to expand the rail network to link to new settlements, corridors and growth areas	Yes	Yes	No	No	No	Yes	No	No	No
Improve our highway network to alleviate congestion, improve reliability and enhance our region's accessibility	No	No	Yes	Yes	Yes	Yes	Yes	Yes	Ye s
Support improvements on regional and national corridors to improve accessibility to the rest of the UK and abroad	Yes	Yes	Yes	Yes	Yes	Yes	Yes	Yes	Ye s

Source: Mott MacDonald

The LTP contains many policies, all of which act in conjunction with each other, rather than in isolation. Where a project is put forward for development it must be assessed against all the policies within the LTP to ensure that the project does not have the potential for significant adverse effects on European Sites. The direct and indirect impacts identified are assessed in terms of whether or not a potential impact would be caused in Table 10.

**Table 10: Assessment of potential impacts** 

Type of impact	Site feature(s) potentially impacted	Activity which may cause impact	Assessment of a potential impact to be caused by the plan?	Explanation/Justification
Habitat loss	All habitats and species	Direct land loss through construction of highway or railway.	No	One of the policy themes requires that the transport network protects and enhances the natural environment. Any adverse effects on a European site would directly contravene this requirement. Projects put forward to implement the LTP would be required to be located outside the zone of influence of any European site. Breckland is designated for ground nesting birds which could be vulnerable to trampling by walkers. This site is however

Type of impact	Site feature(s) potentially impacted	Activity which may cause impact	Assessment of a potential impact to be caused by the plan?	Explanation/Justification
		Loss through increased trampling as a result of promoting walking.		commercial farmland not open to public access and so no significant effects are anticipated.
		promoting waiking.		Any proposed project that was located within the zone of influence of a European site would require project level HRA. It is considered highly unlikely that a project would be proposed that had the potential for a direct impact on a European site
Habitat fragmentation	All habitats	Creation of new transport infrastructure could create barriers between habitats.	No	One of the policy themes requires that the transport network protects and enhances the natural environment. Any adverse effects on a European site would directly contravene this requirement. Projects put forward to implement the LTP would be required to be located outside the zone of influence of any European site.  Any proposed project that was located within the zone of influence of a European site
				would require project level HRA.
Wildlife casualties	Bird species Bats	Policies which could generate increases in traffic.	No	The existing road network will be responsible for causalities amongst birds and those species which search for food along roads are more likely to be killed. European sites designated for birds are designated for species which would not be expected to be searching for food or nesting along roads, such as water fowl, and so these species are considered unlikely to be significantly affected.
				The only site designated for bats, Eversden and Wimpole Wood, is remote from roads and so it is considered unlikely that a significant effect would be realised. Any proposed project that was located within the zone of influence of a European site would require project level HRA.
Disturbance/ displacement	Bird species	Policies which could generate increases in traffic or increase built environment.	No	Nesting and foraging birds are already conditioned to tolerate road and rail traffic on the existing network. Any increases in traffic density on the existing network will not significantly increase this existing impact.  Any new transport infrastructure located within the zone of influence of a European site
				designated for birds would require project level HRA to assess this potential effect.
Air pollution	Plant assemblages	Policies which lead to increases in nitrogen dioxide emissions.	No	One of the policy themes of the LTP is to conserve and enhance the environment and any projects brought forward will be assessed against this policy objective. Another policy theme is to reduce emissions in order to minimise climate change effects which would have a positive effect on air quality.
				Most Air Quality Management Areas within the CPCA territory are associated with town and city centres. An AQMA in Peterborough overlaps the Nene Washes SAC, however this site is vulnerable to hydrological effects rather than air quality. An AQMA in Huntingdon overlaps the Portholme SAC, however this site is vulnerable to sedimentation and water pollution from phosphates rather than air quality. The diversion of the A14 to the south of the site is likely to improve air quality in the immediate vicinity of Portholme.
Noise/Vibration	Breeding birds Bats	Policies which lead to increases in noise or vibration.	No	One of the policy themes of the LTP is to conserve and enhance the environment and any projects brought forward will be assessed against this policy objective.  Sensitive species will be conditioned to accept noise and vibration from the existing road network and any increases in noise through increased traffic density are unlikely to cause a

Type of impact	Site feature(s) potentially impacted	Activity which may cause impact	Assessment of a potential impact to be caused by the plan?	Explanation/Justification
				significant effect. Any maintenance of the network or upgrading of infrastructure could have a temporary effect during construction periods, however any construction work would be undertaken in accordance with standard methods to control such operations. Any work undertaken within the zone of influence of any European site would require a project specific HRA.
Artificial lighting	Breeding birds Bats	Policies which lead to increases in light pollution.	No	Nesting birds are already conditioned to tolerate lighting on the existing road network. Any increases in light levels on the existing network will not significantly increase this impact. New lighting schemes will be designed to modern standards limiting the amount of overspill.  Any new transport infrastructure located within the zone of influence of a European site designated for birds would require project level HRA.
Water pollution	All species	Policies which could generate increases in road traffic.	No	Portholme and Nene Washes are adjacent to roads and are suffering from phosphate contamination from surface water. Fenland/Wood Walton Fen is also vulnerable to water pollution but is remote from any transport network.  The source of phosphates is discharges from sewage treatment works and agricultural run off with a very minor component attributable to road runoff and so it is considered unlikely that there will be any significant effect on any European site from water pollution attributable to the policies within the LTP. Any projects brought forward through the LTP which have the potential to cause water pollution would be subject to project specific HRA.
Contamination	All species	Policies which could generate increases in road traffic.	No	One of the objectives of the LTP is to conserve and enhance the environment and any projects brought forward will be assessed against this policy objective.  Contamination arising from the existing transport network is managed to prevent significant effects. Any new transport development will go through the planning process which will examine potential effects. Any potential effects on a European site will be assessed through a project specific HRA.

Source: Mott MacDonald

# 7.3 Potential for Significant Effects on European Sites

The European sites considered within this study have varying sensitivities based on the features which make up the designation.

**Table 11: Screening Table** 

Site	Qualifying Feature	Assessment of significance	Likely significance of impacts of the plan
Ouse Washes SAC, SPA and Ramsar	Spined loach Plant assemblage Invertebrate assemblage Tundra swan Whooper swan Eurasian wigeon Gadwall Eurasian teal Northern pintail Northern shoveler	This site is mostly in unfavourable condition due to the decline in features supporting breeding birds and loss of extent and quality of grassland. The site is suffering from diffuse pollution from sewage treatment works and agricultural run-off. It is considered that this site is not sensitive to any effects that might be caused by implementation of the policies within the LTP and so NO LIKELY SIGNIFICANT EFFECT is reasonably foreseeable.	NO LIKELY SIGNIFICANT EFFECT
Nene Washes SAC, SPA and Ramsar	Spined loach Plant assemblage Invertebrate assemblage Tundra swan Black-tailed godwit Northern pintail Ruff Spotted crake Bewick's swan	This site is mostly in unfavourable condition due to increased spring flooding and winter flood depths causing a decline in features supporting breeding birds. The site is suffering from diffuse pollution from sewage treatment works and agricultural run-off. It is considered that this site is not sensitive to any effects that might be caused by implementation of the policies within the LTP and so NO LIKELY SIGNIFICANT EFFECT is reasonably foreseeable.	NO LIKELY SIGNIFICANT EFFECT
Orton Pit SAC	Hard oligo-mesotrophic waters with benthic vegetation of <i>Chara spp</i> Great Crested Newt	This site is mostly in unfavourable condition due to disease and predation of great crested newts, inappropriate scrub control, inappropriate weed control and illegal activity at the site. It is considered that this site is not sensitive to any effects that might be caused by implementation of the policies within the LTP and so NO LIKELY SIGNIFICANT EFFECT is reasonably foreseeable.	NO LIKELY SIGNIFICANT EFFECT
Fenland SAC	Molinia meadows on calcareous, peaty or clayey-silt-laden soils ( <i>Molinion caeruleae</i> ) Spined loach Great Crested Newt	This site is generally in unfavourable condition with pressures from grazing management and water level causing unfavourable conditions. It is considered that this site is not sensitive to any effects that might be caused by implementation of the policies within the LTP and so NO LIKELY SIGNIFICANT EFFECT is reasonably foreseeable.	NO LIKELY SIGNIFICANT EFFECT

Site	Qualifying Feature	Assessment of significance	Likely significance of impacts of the plan
Portholme SAC	Lowland hay meadows (Alopecurus pratensis, Sanguisorba officinalis)	This site is in unfavourable condition due to excessive winter flooding with phosphate diffuse pollution and sedimentation. The current upgrading of the A14 project will remove a major trunk road from the boundary of this site which will reduce pollutant loading from highway runoff and vehicle emissions. It is considered that this site is not sensitive to any effects that might be caused by implementation of the policies within the LTP and so NO LIKELY SIGNIFICANT EFFECT is reasonably foreseeable.	NO LIKELY SIGNIFICANT EFFECT
Devils Dyke SAC	Semi-natural dry grasslands and scrubland facies on calcareous substrates (Festuco-Brometalia) (* important orchid sites)	50.0% of the woodland and grassland habitat in this site is considered to be in favourable condition with the other 50.0% in unfavourable condition though recovering due to low tree and scrub cover and areas of bare ground caused by over grazing of rabbits. The grassland species present are also not characteristic of the chalk grassland which forms the notifiable feature. The management plan for the site sets out a regime of appropriate grazing and cutting combined with control of the rabbit population to encourage the establishment of chalk grassland. Inappropriate scrub control and air pollution (atmospheric nitrogen deposition) have been identified as issues that are currently impacting or threatening the condition of the features. The published site improvement plan has an action on Natural England to investigate causes of nitrogen deposition. The site is adjacent to the A14/A11, a strategic trunk road connecting the ports of Harwich and Felixstowe with the Midlands and Norwich with London. The LTP will advance policies to protect the existing environment and reduce emissions from vehicles which will have beneficial effects on air quality. The cause of the unfavourable condition of the site is not related to impacts associated with traffic and so NO LIKELY SIGNIFICANT EFFECT is reasonably foreseeable.	NO LIKELY SIGNIFICANT EFFECT
Eversden and Wimpole Wood SAC	Barbastelle bats	This site is generally in unfavourable condition due to poor protection of nearby roosting and foraging sites. The supporting habitat is sensitive to changes in air quality, particularly nitrogen and acidity. The site is isolated from any major trunk roads in the region and is some 650m at closest approach to the nearest A class road (A1198). This separation is considered sufficient to reduce any possible impacts from traffic emissions to an insignificant level and so NO LIKELY SIGNIFICANT EFFECT is reasonably foreseeable. Furthermore, the LTP has a policy to reduce emissions from vehicles which will have beneficial effects on air quality.	NO LIKELY SIGNIFICANT EFFECT
Barnack Hill and Holes SAC	Semi-natural dry grasslands and scrubland facies on calcareous substrates ( <i>Festuco-Brometalia</i> ) (*important orchid sites)	This site is currently in favourable condition due to grazing management. Atmospheric nitrogen deposition has been identified as threatening the condition of the site. The site is located 2.2km from the nearest trunk road (A1M) and 1.7km from the nearest railway line with only minor roads approaching the site. This	NO LIKELY SIGNIFICANT EFFECT

Site	Qualifying Feature	Assessment of significance	Likely significance of impacts of the plan
		separation is considered sufficient to reduce any possible impacts from traffic emissions to an insignificant level and so NO LIKELY SIGNIFICANT EFFECT is reasonably foreseeable. Furthermore, the LTP ha a policy to reduce emissions from vehicles which will have beneficial effects on air quality.	
Upper Nene Valley Gravel Pits SPA and Ramsar	Mute swan Gadwall	This site is generally in unfavourable condition due to inappropriate grazing management with invasive species present. The site is located outside the territory of the LPA and so NO LIKELY SIGNIFICANT EFFECT is reasonably foreseeable.	NO LIKELY SIGNIFICANT EFFECT
Wood Walten Fen Ramsar	Open fen and swamp Fen violet, fen wood-rush Invertebrate assemblage	This site is generally in favourable condition. Habitat succession from grassland to reeds due to poor water management is being countered by revision to the water level management plan with increased grazing and cutting. It is considered that this site is not sensitive to any effects that might be caused by implementation of the policies within the LTP and so NO LIKELY SIGNIFICANT EFFECT is reasonably foreseeable.	NO LIKELY SIGNIFICANT EFFECT
Chippenham Fen Ramsar	A spring-fed calcareous basin mire with a long history of management, which is partly reflected in the diversity of present-day vegetation.  The invertebrate fauna is very rich, partly due to its transitional position between Fenland and Breckland. The species list is very long, including many rare and scarce invertebrates characteristic of ancient fenland sites in Britain.  The site supports diverse vegetation types, rare and scarce plants. The site is the stronghold of Cambridge milk parsley (Selinum carvifolia).	The site is almost entirely in favourable condition. The site is isolated from the trunk road network being over 2km from the nearest (A14). It is considered that this site is not sensitive to any effects that might be caused by implementation of the policies within the LTP and so NO LIKELY SIGNIFICANT EFFECT is reasonably foreseeable.	NO LIKELY SIGNIFICANT EFFECT
Wicken Fen Ramsar	Mosaic of habitats from open water to sedge and litter fields. Fen violet.	This site is generally in unfavourable condition with pressures from grazing management and water level causing unfavourable conditions. It is considered that this site is not sensitive to any effects that might be caused by implementation of the policies within the LTP and so NO LIKELY SIGNIFICANT EFFECT is reasonably foreseeable.	NO LIKELY SIGNIFICANT EFFECT
Breckland SPA	Dry heath and grassland	The site is in favourable condition and is managed farmland. As long as the land continues to be used sensitively with crop rotation	NO LIKELY SIGNIFICANT EFFECT

Site	Qualifying Feature	Assessment of significance	Likely significance of impacts of the plan
		patterns that favour ground nesting birds the condition of the site is not expected to deteriorate. It is considered that this site is not sensitive to any effects that might be caused by implementation of the policies within the LTP and so NO LIKELY SIGNIFICANT EFFECT is reasonably foreseeable.	

Source: Mott MacDonald Limited

#### 7.4 Projects

Various projects will be taken forward in order to implement the LTP. Each proposed project is assessed by the local planning authority in terms of its potential for environmental impacts and effects on European sites. Appendix B lists various projects that have gone through the planning system, many of which have undergone screening in accordance with the Town and Country Planning (Environmental Impact Assessment) (England) Regulations. The established planning mechanisms take account of in-combination effects a proposed development would have, and these are assessed before the proposal achieves consent.

It is considered reasonable to assume that there will be no likely significant effects arising from adoption of the LTP in combination with projects that have already been consented.

The LTP refers to projects that are currently being planned or developed. These are discussed below.

# Sustainable Travel Improvements Peterborough City Council

Promoting sustainable travel and infrastructure improvements in Peterborough will address the current poor-quality walking and cycling infrastructure within Peterborough and increase levels of active travel. This project would tend to reduce car journeys and would consequently have beneficial effects on two European sites close to the city, Orton Pit and Nene Washes.

## **Peterborough University Access**

A package of improvements to create and enhance walking and cycling links to the University, improve highway access to the Parkway network, and consider how best to replace the surface-level parking provision that currently occupies the University site. Improving active travel links to the campus will reduce car journeys. The campus is located within the city centre and is remote from any European site, buffered by other developments. It is considered reasonable to assume no likely significant effect on any European site from this project.

## Eastern Industries Fengate Capacity, Peterborough City Council

Improvements to existing roads and junctions with pedestrian and cycling improvements. The Fengate business district is to the north of Nene Washes. Improving cycling and pedestrian infrastructure may reduce car journeys to the area and so it is considered reasonable to assume no likely significant effect on any European site from this project.

#### **Cambridgeshire Strategic Bus Review**

Implementing recommendations from the Strategic Bus Review within Greater Cambridge, with the aim of ensuring a more reliable, better quality and more attractive bus network to passengers. When this system is operational it is envisaged that there will be fewer car journeys leading to improvements in air quality and reductions in noise. It is considered reasonable to assume no likely significant effect on any European site from this project.

#### Central tunnelled infrastructure within Cambridge

Delivery of a segregated, high-quality mass transit network connecting market towns and new settlements in Greater Cambridge to key destinations in Cambridge. This section of route provides high quality, segregated connectivity – unaffected by traffic congestion – for CAM services across and within Cambridge, transforming accessibility to key destinations and employment sites from across Cambridgeshire and Peterborough. When this system is operational it is envisaged that there will be fewer car journeys leading to improvements in air quality and reductions in noise. It is considered reasonable to assume no likely significant effect on any European site from this project.

#### Cambridge towards St Ives, Huntingdon, Alconbury Weald and Peterborough and/or Fenland

Delivery of a segregated, high-quality mass transit network connecting market towns and new settlements in Greater Cambridge to key destinations in Cambridge. This section will connect St Ives, at the end of the Cambridgeshire Guided Busway, to Huntingdon and Alconbury Weald, with the potential for further extensions to Peterborough and/or Fenland. The route will also include high-quality provision for pedestrians, cyclists, horse riders and other non-motorised users, encouraging active travel by providing safe and attractive facilities. When this system is operational it is envisaged that there will be fewer car journeys leading to improvements in air quality and reductions in noise. It is considered reasonable to assume no likely significant effect on any European site from this project.

## **Cambridge East towards Mildenhall**

Delivery of a segregated, high-quality mass transit network connecting market towns and new settlements in Greater Cambridge to key destinations in Cambridge. This section of the route will provide important connectivity to the east of Cambridge, opening up development for 2,500 homes, and includes a connection to the Newmarket Road P&R site and/or the relocation of the P&R site to Airport Way closer to the A14. The route will also include high-quality provision for pedestrians, cyclists, horse riders and other non-motorised users, encouraging active travel by providing safe and attractive facilities. When this system is operational it is envisaged that there will be fewer car journeys leading to improvements in air quality and reductions in noise. It is considered reasonable to assume no likely significant effect on any European site from this project.

# Royston to Granta Park Strategic Growth and Transport Study

A strategic economic growth and transport study to include outline business case development for a scheme(s) in the area to facilitate growth at the internationally important biotech cluster to the south of Cambridge. There are no specific developments proposed as yet with this project. The route between Royston and Granta Park following the A505 and mainline railway is not close to any European site and so no likely significant effect is reasonably assumed.

#### Cambridge Biomedical Campus towards Haverhill (Cambridge South East Transport Study)

Delivery of a segregated, high-quality mass transit network connecting market towns and new settlements in Greater Cambridge to key destinations in Cambridge. This section will connect the future Cambridge South station, Cambridge Biomedical Campus and Babraham Research Campus to new developments in Granta Park, and a new Park & Ride site at the A11, with the potential for a future extension to Haverhill. The route will also include high-quality provision for pedestrians, cyclists, horse riders and other non-motorised users, encouraging active travel by providing safe and attractive facilities. When this system is operational it is envisaged that there will be fewer car journeys leading to improvements in air quality and reductions in noise. It is considered reasonable to assume no likely significant effect on any European site from this project.

#### Cambridge Science Park to Waterbeach (Cambridge North East Transport Study)

Delivery of a segregated, high-quality mass transit network connecting market towns and new settlements in Greater Cambridge to key destinations in Cambridge. This component of the route will help to connect Waterbeach New Town to the Science park and City Centre, encouraging the development of over 9,000 new homes in Waterbeach and 5,000 jobs at the Science Park as well as supporting development at Cambridge Northern Fringe East. It will also provide new Park & Ride capacity on the A10 corridor, at an expanded Milton Park & Ride and/or a new site near Waterbeach. When this system is operational it is envisaged that there will be fewer car journeys leading to improvements in air quality and reductions in noise. It is considered reasonable to assume no likely significant effect on any European site from this project.

#### **Cambridge to Cambourne and St Neots**

Delivery of a segregated, high-quality mass transit network connecting existing market towns and new settlements in Greater Cambridge to key destinations in Cambridge. This section will connect Central Cambridge to Cambourne, serving major developments at West Cambridge, Bourn Airfield and Cambourne, with potential for a future extension to St Neots. When this system is operational it is envisaged that there will be fewer car journeys leading to improvements in air quality and reductions in noise. It is considered reasonable to assume no likely significant effect on any European site from this project.

## Coldhams Lane Improvements, Cambridge

Design phase of improvements to the junction of Coldhams Lane, Brooks Road and Barnwell Road, Cambridge. Aim to improve safety for cyclists. This project is within Cambridge city centre and remote from any European sites. No likely significant effect is reasonably assumed.

## St Neots River Great Ouse cycle bridge

Delivery of a new foot and cycle bridge in St Neots, located to the north of the town, offering a safer, traffic-free crossing of the River Great Ouse. This project is within St Neots town centre and remote from any European sites. No likely significant effect is reasonably assumed.

#### Capacity enhancements around Huntingdon

Study to determine capacity enhancements surrounding Huntingdon, which could include junction upgrades on the A141, re-routing of the A141 north of Huntingdon, and/or a new route between the A141 / A1123 and the A1307 (old A14). The nearest European site is Portholme SAC, over 2.0km away. No significant effect is reasonably predicted.

#### **March Access Package**

Package of measures to increase capacity and improve accessibility to March including the March Northern Link Road and junction improvements. These schemes are all located within March town and are remote from any European sites. No significant effect is reasonably predicted. Wisbech Access Study package

Study investigating the feasibility of a package of individual transport schemes that aim to improve the transport network in Wisbech. These schemes are all located within Wisbech town and are remote from any European sites. No significant effect is reasonably predicted.

#### **Rail Services**

Cambridge South Station – delivery of a new station at Cambridge South, neighbouring the Cambridge Biomedical Campus, including four-tracking and associated junction improvements. Improvements to the existing rail system will encourage fewer car journeys, improving air quality. It is considered reasonable to assume no likely significant effect on any European site from this project.

Ely Area Capacity Enhancement – junction upgrade at Ely North to enable additional freight and passenger trains, while retaining road access for Prickwillow, Queen Adelaide and North Ely residents. Improvements to the existing rail system will encourage fewer car journeys, improving air quality. It is considered reasonable to assume no likely significant effect on any European site from this project.

Soham station – construction of a new railway station at Soham, served by Ipswich to Peterborough rail services. Improvements to the existing rail system will encourage fewer car journeys, improving air quality. It is considered reasonable to assume no likely significant effect on any European site from this project.

Ely to Soham Track Doubling – doubling the track between Ely and Soham, facilitating additional passenger and freight services. Improvements to the existing rail system will encourage fewer car journeys, improving air quality. It is considered reasonable to assume no likely significant effect on any European site from this project.

Regeneration of Fenland railway stations – March, Manea and Whittlesea – a package of improvements, including platform lengthening, with the aim of encouraging rail travel and allowing longer trains with greater capacity to call at these stations. Improvements to the existing rail system will encourage fewer car journeys, improving air quality. It is considered reasonable to assume no likely significant effect on any European site from this project.

Wisbech Rail – reopening of the disused railway line between March and Wisbech, with direct services from Wisbech to Ely and Cambridge. Improvements to the existing rail system will encourage fewer car journeys, improving air quality. It is considered reasonable to assume no likely significant effect on any European site from this project.

Huntingdon to Peterborough Four Tracking - The East Coast Mainline between Huntingdon and Peterborough is remote from any European site. No significant effects are envisaged.

Hampton East Coast Main Line Crossing – a new bridge and link road between the A605 Stanground Bypass and the London Road/The Serpentine roundabout. This project is in the centre of Peterborough. No significant effects are envisaged.

Newmarket to Cambridge Track Doubling – additional passing loops or double tracking to enable half-hourly services between Cambridge, Newmarket and Ipswich. Improvements to the existing rail system will encourage fewer car journeys, improving air quality. It is considered reasonable to assume no likely significant effect on any European site from this project.

East West Rail (Central Section) – delivering a new railway corridor between Bedford and Cambridge, which will enable direct rail services between Cambridge, Milton Keynes and Oxford. Improvements to the existing rail system will encourage fewer car journeys, improving air quality. It is considered reasonable to assume no likely significant effect on any European site from this project.

Electrification of rural rail routes would require minor temporary works to erect stanchions and trim lineside vegetation where required. Electrifying railways would be anticipated to lead to reductions in noise and improvements in air quality.

Waterbeach Station Relocation – relocation of Waterbeach station to better serve future development at Waterbeach New Town, and provide capacity for longer 8 – 12 car trains.

A10 Foxton Travel Hub and Whittlesford Travel Hub – encouraging onward travel into Cambridge by train. No significant effect is reasonably predicted. Road Schemes

A number of road schemes are being developed.

A10 Ely to Cambridge Capacity Improvements – dualling of the A10 (either completely, or at particular sections) between the Milton Interchange and the A10/A142 'BP' roundabout in Ely, improvements to the A14/A10 Milton interchange in Cambridge, and a parallel segregated walking and cycling route. Designed to increase capacity and support proposed housing development at Waterbeach. Implementation of this project should reduce car journeys and lead to improvements in air quality along the road corridor. There are no European Sites close to the A10, the nearest being Wicken Fen 4.5km away. It is considered reasonable to assume no likely significant effect on any European site from this project.

A16 Norwood Dualling – dualling a small section near the Norwood development with a longer-term aspiration of dualling into South Lincolnshire. This project is to the north of Peterborough and remote from any European site. It is considered reasonable to assume no likely significant effect on any European site from this project.

A47 corridor improvement programme – completion of the dualling between Wisbech and the A1(M) west of Peterborough along with improvements at the A141 junction. This road lies adjacent to the Nene Washes SAC/Ramsar site at its eastern end. As noted previously this site is in unfavourable

condition due to increased spring flooding and winter flood depths causing a decline in features supporting breeding birds. The site is suffering from diffuse pollution from sewage treatment works and agricultural run-off. The dualling of the A47 and junction improvements will reduce congestion along the single-track sections of road and it is considered no likely significant effect is reasonably predicted.

A47 Wansford to Sutton - dualling of the A47 between Wansford and Sutton, and associated junction improvements at the Wansford / A1 roundabouts. This section of road is remote from any European site and it is considered no likely significant effect is reasonably predicted.

A47 Junction 18 improvements – the junction is located within the city centre and is remote from any European site, buffered by other developments. It is considered reasonable to assume no likely significant effect on any European site from this project.

A505 – there is a long term aim to dual this road from its junction with the A11 and Royston to the south. The A505 is not located within the ZoI of any European Site and so no significant effect is reasonably predicted.

M11 'Smart Motorway' – there is a long term aim to upgrade this road to a 3-lane smart motorway between Stansted airport and the Girton interchange north of Cambridge. The M11 is not located within the ZoI of any European site and so no significant effect is reasonably predicted.

A1 Wittering Improvement – new grade separated junction to improve road safety and access to Wittering village. This junction is not located within the ZoI of any European Site and so no significant effect is reasonably predicted.

A1 Baldock – Brampton capacity improvements –upgraded alignment and/or junction improvements. The road is not located within the ZoI of any European site and so no significant effect is reasonably predicted.

A605 Oundle Road Widening - Alwalton to Lynch Wood Business Park – this project is located to the west of Peterborough some 2km from Orton Pit. It is considered reasonable to assume no likely significant effect on any European site from this project.

A605 King's Dyke level crossing replacement—highway improvement and level crossing replacement. A new bridge over the railway will prevent this congestion. The site is 1.1km from the Nene Washes Ramsar/SAC. Reducing stationary traffic on the road should improve air quality and so no significant effect is reasonably predicted.

A1260 Nene Parkway Junction 15 – capacity enhancements at junction (lane widening). This junction connects the A1260 with the A47 to the north of Peterborough and is remote from any European sites. It is considered reasonable to assume no likely significant effect on any European site from this project.

A1260 Nene Parkway Junction 32/33 Carriageway widening to three lanes in each direction over River Nene, and/or alternative options to relieve traffic flow – these junctions are in the centre of Peterborough, 1.5km north of Orton Pit and buffered by residential districts. It is considered reasonable to assume no likely significant effect on any European site from this project.

A1139 Fletton Parkway Junction 3/3A and Frank Perkins Parkway Junction 4/5 Improvements – the existing junctions are being widened to improve traffic flow onto and off this road. The road runs adjacent to the Orton Pit SAC which supports great crested newts. The construction work will be undertaken in accordance with legislative requirements to prevent harm to newts and so not significant effect is reasonably predicted. The Nene Washes SAC, SPA and Ramsar site is over 500m from the junctions on this road and buffered by residential and commercial development. No significant effect is reasonably predicted.

Oxford to Cambridge Expressway and A428 Dualling - delivering a grade-separated Expressway between Oxford, Milton Keynes and Cambridge, including a new highway corridor between the M1 and M40 ('missing strategic link'). Includes dualling of the A428 between Caxton Gibbet and Black Cat and capacity improvements at the A428/A1198 Caxton Gibbet roundabout. The A428 is not located within the ZoI of any European site and so no significant effect is reasonably predicted.

A15 Paston Parkway Junction 22 to Glinton Roundabout – dualling of the A15 between Junction 22 and the Glinton Roundabout and associated junction improvements. Longer term goal of dualling into southern Lincolnshire. The road is not located within the ZoI of any European site and so no significant effect is reasonably predicted.

Wider Cambridgeshire Cycling Interventions – local cycling improvements across urban centres in Cambridgeshire. No significant effect is reasonably predicted.

Additional M11 Park & Ride capacity – expanding Trumpington or providing a new facility on Junction 11. The road is not located within the ZoI of any European site and so no significant effect is reasonably predicted.

Histon Road/Milton Road/Madingley Road: Bus. Cycling and Walking Improvements, Cambridge – this project tis within Cambridge city centre, no significant effect is reasonably predicted.

Chisholm Trail, Cambridge – new walking and cycling route within Cambridge, no significant effect is reasonably predicted.

Greenways – network of active routes connecting Cambridge with South Cambridgeshire villages. No significant effect is reasonably predicted.

Longstanton Park & Ride Expansion – expansion to 1000 spaces. Encouraging fewer car journeys between Huntingdon and Cambridge. No significant effect is reasonably predicted.

A141 / Alconbury Weald Enterprise Zone Southern Access - highway schemes to mitigate development impact, which will also support high-quality bus provision from St Ives (Busway) to Huntingdon/Alconbury. The road is not located within the Zol of any European site and so no significant effect is reasonably predicted.

A14 junction 37 and 38 improvements – junction upgrades, including an all-movements junction to increase capacity at J38. The road is not located within the ZoI of any European site and so no significant effect is reasonably predicted.

# 8 In Combination Effects

Where the LTP interacts with other plans or projects there is a potential for in-combination effects.

#### 8.1 Plans

The Local Plan for each local authority forms the main policy document for delivering development within each area. The Habitat Regulations Assessments of these Local Plans conclude that there are no likely significant effects on any European sites reasonably anticipated through adoption of the Local Plans; except for Huntingdon District Council where an Appropriate Assessment (Task 2 of the assessment process) has determined potential effects relating to recreational use and flooding of Portholme SAC and the Ouse Washes SAC/SPA/Ramsar site. It is considered reasonable to conclude that the Local Transport Plan will not have any in-combination effects on these impact pathways at these two European sites.

Local transport plans for the surrounding local authorities have been reviewed; all propose similar policies to CPCA. Three of the adjoining local authorities, Suffolk County Council, Rutland County Council and Central Bedfordshire Council have published HRA of their Local Transport Plans. Each of these three HRAs also conclude no likely significant effects on European sites following adoption of the LTPs.

It is considered reasonable to assume that there will be no likely significant effects arising from adoption of the LTP in combination with other plans.

## 8.2 Projects

The planning portals for each planning authority have been searched for projects being progressed in the region. Any potential effects on European sites in combination with the policy and projects have been assessed in Table 12.

Table 12: Screening Table

Project	Site	Assessment of significance	Likely significance of impacts of the plan
Former Ridgeons site, Cromwell Road, Cambridge	Eversden and Wimpole Wood SAC	This project is within 30.0km of the Eversden and Wimpole Wood SAC designated for Barbastelle bats. There is limited vegetation clearance and the project is in an urban setting. It is considered that there are NO LIKELY IN-COMBINATION EFFECTS from the plan in combination with this project.	NO LIKELY IN-COMBINATION EFFECTS from the plan in combination with this project
Old Press/Mill Lane (University of Cambridge)	Eversden and Wimpole Wood SAC	This project is within 30.0km of the Eversden and Wimpole Wood SAC designated for Barbastelle bats. There is limited vegetation clearance and the project is in an urban setting. It is considered that there are NO LIKELY IN-COMBINATION EFFECTS from the plan in combination with this project.	NO LIKELY IN-COMBINATION EFFECTS from the plan in combination with this project
Plots 1 To 21 Cambridge Science Park Cambridge Cambridgeshire	Eversden and Wimpole Wood SAC	This project is within 30.0km of the Eversden and Wimpole Wood SAC designated for Barbastelle bats. There is limited vegetation clearance and the project is in an urban setting. It is considered that there are NO LIKELY IN-COMBINATION EFFECTS from the plan in combination with this project.	NO LIKELY IN-COMBINATION EFFECTS from the plan in combination with this project
Cambridge City Council Mill Road Depot Mill Road Cambridge Cambridgeshire CB1 2AZ	Eversden and Wimpole Wood SAC	This project is within 30.0km of the Eversden and Wimpole Wood SAC designated for Barbastelle bats. There is limited vegetation clearance and the project is in an urban setting. It is considered that there are NO LIKELY IN-COMBINATION EFFECTS from the plan in combination with this project.	NO LIKELY IN-COMBINATION EFFECTS from the plan in combination with this project
Lot S3 North West Development Site Madingley Road Cambridge Cambridgeshire	Eversden and Wimpole Wood SAC	This project is within 30.0km of the Eversden and Wimpole Wood SAC designated for Barbastelle bats. There is limited vegetation clearance and the project is in an urban setting. It is considered that there are NO LIKELY IN-COMBINATION EFFECTS from the plan in combination with this project.	NO LIKELY IN-COMBINATION EFFECTS from the plan in combination with this project
ARM 100 Peterhouse Technology Park Fulbourn Road Cambridge Cambridgeshire CB1 9PT	Eversden and Wimpole Wood SAC	This project is within 30.0km of the Eversden and Wimpole Wood SAC designated for Barbastelle bats. There is limited vegetation clearance and the project is in an urban setting. It is considered that there are NO LIKELY IN-COMBINATION EFFECTS from the plan in combination with this project.	NO LIKELY IN-COMBINATION EFFECTS from the plan in combination with this project
West Cambridge Site Madingley Road Cambridge Cambridgeshire	Eversden and Wimpole Wood SAC	This project is within 30.0km of the Eversden and Wimpole Wood SAC designated for Barbastelle bats. There is limited vegetation clearance and the project is in an urban setting. It is considered that there are NO LIKELY IN-COMBINATION EFFECTS from the plan in combination with this project.	NO LIKELY IN-COMBINATION EFFECTS from the plan in combination with this project
Scotsdales Garden Centre 41 Market Street Fordham Ely Cambridgeshire CB7 5LH	Chippenh am Fen (Ramsar) and	This project is within 2.0km of the Chippenham Fen (Ramsar) and Fenland SAC designated for calcareous basin mire and great crested newts. The site is a disused garden centre which has been intensively managed. It is considered that there are NO LIKELY IN-	NO LIKELY IN-COMBINATION EFFECTS from the plan in combination with this project

Project	Site	Assessment of significance	Likely significance of impacts of the plan
	Fenland SAC	COMBINATION EFFECTS from the plan in combination with this project.	
Site of Former Eastfield Nursery Eastrea Road Whittlesey Cambridgeshire	Nene Washes Ramsar and SPA	This project is within 2.0km of the Nene Washes Ramsar and SPA designated for rare bird assemblages and the three spined loach. The site is a disused garden centre which is being redeveloped into housing. It is considered that there are NO LIKELY IN-COMBINATION EFFECTS from the plan in combination with this project.	NO LIKELY IN-COMBINATION EFFECTS from the plan in combination with this project.
Land East of 18 To 52 And Including 28 And 30 Peterborough Road Farcet	Eversden, SAC, Wimpole Wood SAC, Orton Pit SAC and Nene Washes SAC	This project is within 30.0km of the Eversden and Wimpole Wood SAC designated for Barbastelle bats. There is limited vegetation clearance and the project is in an urban setting.  There are no impact pathways to Orton Pit or Nene Washes SACs which are 2.0km from the site.  It is considered that there are NO LIKELY IN-COMBINATION EFFECTS from the plan in combination with this project.	NO LIKELY IN-COMBINATION EFFECTS from the plan in combination with this project.
Land North of Mill Road Buckden	Eversden and Wimpole Wood SAC	This project is within 30.0km of the Eversden and Wimpole Wood SAC designated for Barbastelle bats. There is limited vegetation clearance and the project is in an urban setting.  It is considered that there are NO LIKELY IN-COMBINATION EFFECTS from the plan in combination with this project.	NO LIKELY IN-COMBINATION EFFECTS from the plan in combination with this project.
Land East of Houghton Hill Farm Houghton Road St Ives	Eversden and Wimpole Wood SAC	This project is within 30.0km of the Eversden and Wimpole Wood SAC designated for Barbastelle bats. There is limited vegetation clearance and the project is in an urban setting.  It is considered that there are NO LIKELY IN-COMBINATION EFFECTS from the plan in combination with this project.	NO LIKELY IN-COMBINATION EFFECTS from the plan in combination with this project.
Land North of The Memorial Hall School Lane Alconbury	Eversden and Wimpole Wood SAC	This project is within 30.0km of the Eversden and Wimpole Wood SAC designated for Barbastelle bats. There is limited vegetation clearance and the project is in an urban setting.  It is considered that there are NO LIKELY IN-COMBINATION EFFECTS from the plan in combination with this project.	NO LIKELY IN-COMBINATION EFFECTS from the plan in combination with this project.
Land West of Park Road and The Malting On Biggin Lane Ramsey	Eversden and Wimpole Wood SAC	This project is within 30.0km of the Eversden and Wimpole Wood SAC designated for Barbastelle bats. There is limited vegetation clearance and the project is in an urban setting.  It is considered that there are NO LIKELY IN-COMBINATION EFFECTS from the plan in combination with this project.	NO LIKELY IN-COMBINATION EFFECTS from the plan in combination with this project.
Land North of Wyton Piggery Cottage Sawtry Way Wyton	Eversden and Wimpole Wood SAC	This project is within 30.0km of the Eversden and Wimpole Wood SAC designated for Barbastelle bats. There is limited vegetation clearance and the project is in an urban setting.  It is considered that there are NO LIKELY IN-COMBINATION EFFECTS from the plan in combination with this project.	NO LIKELY IN-COMBINATION EFFECTS from the plan in combination with this project.

Project	Site	Assessment of significance	Likely significance of impacts of the plan
Cambridge Research Park, Beach Drive, Off Ely Road (A10), Landbeach, Cambridge, CB25 9TL	Eversden and Wimpole Wood SAC	This project is within 30.0km of the Eversden and Wimpole Wood SAC designated for Barbastelle bats. There is limited vegetation clearance and the project is in an urban setting.  It is considered that there are NO LIKELY IN-COMBINATION EFFECTS from the plan in combination with this project.	NO LIKELY IN-COMBINATION EFFECTS from the plan in combination with this project.
Land at Site H 1/B, Babraham Road, Sawston, Cambridgeshire	Eversden and Wimpole Wood SAC	This project is within 30.0km of the Eversden and Wimpole Wood SAC designated for Barbastelle bats. There is limited vegetation clearance and the project is in an urban setting.  It is considered that there are NO LIKELY IN-COMBINATION EFFECTS from the plan in combination with this project.	NO LIKELY IN-COMBINATION EFFECTS from the plan in combination with this project.
Land north of Melbourn Science Park, East of the Moor, Melbourn, Royston, Herts	Eversden and Wimpole Wood SAC	This project is within 30.0km of the Eversden and Wimpole Wood SAC designated for Barbastelle bats. There is limited vegetation clearance and the project is in an urban setting.  It is considered that there are NO LIKELY IN-COMBINATION EFFECTS from the plan in combination with this project.	NO LIKELY IN-COMBINATION EFFECTS from the plan in combination with this project.
Land To The East Of Ridgeway, Papworth Everard, Cambridgeshire	Eversden and Wimpole Wood SAC	This project is within 30.0km of the Eversden and Wimpole Wood SAC designated for Barbastelle bats. There is limited vegetation clearance and the project is in an urban setting.  It is considered that there are NO LIKELY IN-COMBINATION EFFECTS from the plan in combination with this project.	NO LIKELY IN-COMBINATION EFFECTS from the plan in combination with this project.
Barrington Cement Plant, Haslingfield Road, Barrington, Cambridge, Cambridgeshire, CB22 7RQ	Eversden and Wimpole Wood SAC	This project is within 30.0km of the Eversden and Wimpole Wood SAC designated for Barbastelle bats. There is limited vegetation clearance and the project is in an urban setting.  It is considered that there are NO LIKELY IN-COMBINATION EFFECTS from the plan in combination with this project	NO LIKELY IN-COMBINATION EFFECTS from the plan in combination with this project.
Relocated Railway Station, Bannold Road, Waterbeach, Cambs	Eversden and Wimpole Wood SAC	This project is within 30.0km of the Eversden and Wimpole Wood SAC designated for Barbastelle bats. There is limited vegetation clearance and the project is in an urban setting.  It is considered that there are NO LIKELY IN-COMBINATION EFFECTS from the plan in combination with this project.	NO LIKELY IN-COMBINATION EFFECTS from the plan in combination with this project.
Plots 1 to 21, Cambridge Science Park	Eversden and Wimpole Wood SAC	This project is within 30.0km of the Eversden and Wimpole Wood SAC designated for Barbastelle bats. There is limited vegetation clearance and the project is in an urban setting.  It is considered that there are NO LIKELY IN-COMBINATION EFFECTS from the plan in combination with this project.	NO LIKELY IN-COMBINATION EFFECTS from the plan in combination with this project.
Land at Chesterton Sidings, Cowley Road, Milton	Eversden and Wimpole Wood SAC	This project is within 30.0km of the Eversden and Wimpole Wood SAC designated for Barbastelle bats. There is limited vegetation clearance and the project is in an urban setting.  It is considered that there are NO LIKELY IN-COMBINATION EFFECTS from the plan in combination with this project.	NO LIKELY IN-COMBINATION EFFECTS from the plan in combination with this project.

Project	Site	Assessment of significance	Likely significance of impacts of the plan
Screening opinion for land off Teversham Road, Fulbourn	Eversden and Wimpole Wood SAC	This project is within 30.0km of the Eversden and Wimpole Wood SAC designated for Barbastelle bats. There is limited vegetation clearance and the project is in an urban setting.  It is considered that there are NO LIKELY IN-COMBINATION EFFECTS from the plan in combination with this project.	NO LIKELY IN-COMBINATION EFFECTS from the plan in combination with this project.
Land at Rampton Road, Cottenham	Eversden and Wimpole Wood SAC	This project is within 30.0km of the Eversden and Wimpole Wood SAC designated for Barbastelle bats. There is limited vegetation clearance and the project is in an urban setting.  It is considered that there are NO LIKELY IN-COMBINATION EFFECTS from the plan in combination with this project.	NO LIKELY IN-COMBINATION EFFECTS from the plan in combination with this project.
Eternit UK, Whaddon Road, Meldreth, Royston, Cambridgeshire, SG8 5RL Land to west of Hall Drive, Hardwick, Cambridge	Eversden and Wimpole Wood SAC	This project is within 30.0km of the Eversden and Wimpole Wood SAC designated for Barbastelle bats. There is limited vegetation clearance and the project is in an urban setting.  It is considered that there are NO LIKELY IN-COMBINATION EFFECTS from the plan in combination with this project.	NO LIKELY IN-COMBINATION EFFECTS from the plan in combination with this project.
Land at The Ridgeway, Papworth Everard	Eversden and Wimpole Wood SAC	This project is within 30.0km of the Eversden and Wimpole Wood SAC designated for Barbastelle bats. There is limited vegetation clearance and the project is in an urban setting.  It is considered that there are NO LIKELY IN-COMBINATION EFFECTS from the plan in combination with this project.	NO LIKELY IN-COMBINATION EFFECTS from the plan in combination with this project.
Land to the south west of Rampton Road, Cottenham, Cambridgeshire	Eversden and Wimpole Wood SAC	This project is within 30.0km of the Eversden and Wimpole Wood SAC designated for Barbastelle bats. There is limited vegetation clearance and the project is in an urban setting.  It is considered that there are NO LIKELY IN-COMBINATION EFFECTS from the plan in combination with this project.	NO LIKELY IN-COMBINATION EFFECTS from the plan in combination with this project.
land east of New Road, Melbourn	Eversden and Wimpole Wood SAC	This project is within 30.0km of the Eversden and Wimpole Wood SAC designated for Barbastelle bats. There is limited vegetation clearance and the project is in an urban setting.  It is considered that there are NO LIKELY IN-COMBINATION EFFECTS from the plan in combination with this project.	NO LIKELY IN-COMBINATION EFFECTS from the plan in combination with this project.
Land off Teversham Road, Fulbourn, Cambridge.	Eversden and Wimpole Wood SAC	This project is within 30.0km of the Eversden and Wimpole Wood SAC designated for Barbastelle bats. There is limited vegetation clearance and the project is in an urban setting.  It is considered that there are NO LIKELY IN-COMBINATION EFFECTS from the plan in combination with this project.	NO LIKELY IN-COMBINATION EFFECTS from the plan in combination with this project.
Northstowe Primary School	Eversden and Wimpole Wood SAC	This project is within 30.0km of the Eversden and Wimpole Wood SAC designated for Barbastelle bats. There is limited vegetation clearance and the project is in an urban setting.  It is considered that there are NO LIKELY IN-COMBINATION EFFECTS from the plan in combination with this project.	NO LIKELY IN-COMBINATION EFFECTS from the plan in combination with this project.

Source: Mott MacDonald

# 9 Consultations

Consultations have been undertaken with the following stakeholders:

- Historic England
- Peterborough City Council
- Huntingdonshire District Council
- Cambridgeshire County Council
- East Cambridgeshire District Council
- Fenland District Council
- Highways England
- Cambridge City Council
- South Cambridgeshire District Council
- Natural England
- Network Rail

Comments from local authorities have tended to be focussed on the policies to be adopted within the LTP. Network Rail have noted the LTP and have committed to consider it in their future strategic planning. Historic England have noted the potential for impacts to the historic environment. Full details of the consultees responses and Steers responses to their comments are detailed within Cambridgeshire and Peterborough Local Transport Plan Consultation Report, Steer, 2020.

# 10 Conclusion

An assessment of likely significant effects on European sites within 2.0km (20.0km for otter SAC's and 30.0km for bat SAC's) of the Local Transport Plan was undertaken. 13 European sites were identified as being within the Zone of Influence of the Plan.

The proposed Plan is not directly connected with or necessary to the management of any of the European Sites, and consequently a screening assessment has been completed.

This screening concludes that the Local Transport Plan as a standalone plan is unlikely to result in a likely significant effect on any European site or their associated features.

Further, the assessment of in-combination effects of the plan and other plans or projects identified no likely in-combination effects.

The potential impacts of projects brought through under the terms of the Local Transport Plan will be assessed as their design progresses. Any likely significant effects arising from individual projects will be assessed and where required mitigation identified during the appropriate assessment implemented.

This HRA Task 1 screening considers that the proposed Local Transport Plan, either alone or in-combination, is not likely to have a significant effect on any European site or their associated features.

# 11 References

Chapman, C. & Tyldesley, D. 2016. Functional linkage: How areas that are functionally linked to European sites have been considered when they may be affected by plans and projects - a review of authoritative decisions. Natural England Commissioned Reports, Number 207.

Department for Communities and Local Government, 2006. Planning for the Protection of European Sites: Appropriate Assessment Under The Conservation (Natural Habitats, &C) (Amendment) (England and Wales) Regulations 2006 Guidance For Regional Spatial Strategies. [pdf] Available at:

European Commission (2000) Managing Natura 2000 sites: the provisions of Article 6 of the Habitats Directive 92.43.EEC

European Commission (2002) Methodological guidance on the provisions of article 6.3 and 6.4 of the Habitats Directive 92.43.EEC

Highways Agency 2009, Design Manual for Roads and Bridges (DMRB) Volume 11 HD 44/09. Assessment of Implications on European Sites.

European Commission, 2001. Assessment of plans and projects significantly affecting Natura 2000 sites: Methodological guidance on the provisions of Article 6(3) and (4) of the Habitats Directive 92/43/EEC. [pdf] Office for Official Publications of the European Communities. Available at:

JNCC website - www.JNCC.gov.uk (All data was accessed during week commencing 25th May 2017)

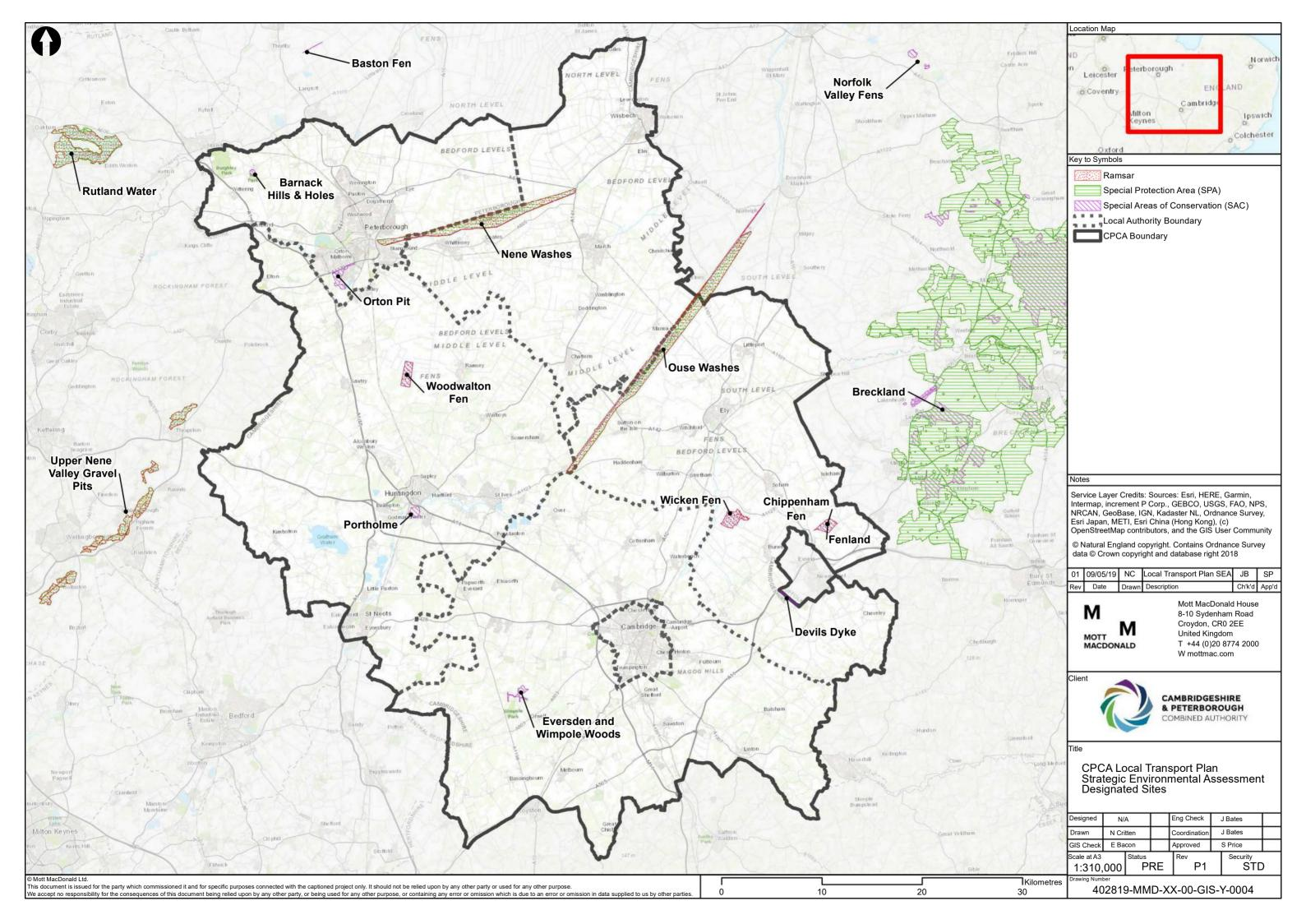
Natural England, 2017. Designated Sites View. [online] Available at: <a href="https://designatedsites.naturalengland.org.uk/">https://designatedsites.naturalengland.org.uk/</a>

Steer\_Cambridgeshire and Peterborough Local Transport Plan Consultation Report (2020)

# **Appendices**

Α.	Drawings	67
B.	Planning Portal Search	68

# A. Drawings



# **B. Planning Portal Search**

#### **Cambridge City Council**

Request for EIA Screening Opinion in respect of the proposed development of the former Ridgeons site, Cromwell Road, Cambridge for the development of up to 295 dwellings, a basement car park and approximately 272m² nursery and community facility.

Ridgeons 75 Cromwell Road Cambridge Cambridgeshire CB1 3EB

Ref. No: 18/5332/SCRE | Validated: Fri 19 Oct 2018 | Status: Awaiting decision

Request for EIA Screening Opinion in respect of Old Press/Mill Lane (University of Cambridge). Redevelopment of Old Press/Mill Lane site comprising re-purposing of existing buildings, demolition and erection of new buildings for a mix of uses comprising student residential, A1,A2,A3,A4 retail floorspace, B1 office space floorspace, D1 university and teaching space, D2 leisure floorspace, landscaping, public realm and highways improvements and associated works..

Old Press Site Mill Lane Cambridge Cambridgeshire CB2 1RX

Ref. No: 18/5154/SCRE | Validated: Wed 25 Apr 2018 | Status: Awaiting decision

Request for screening opinion: Plots 1 to 21, Cambridge Science Park Demolition of existing buildings and erection of two four story buildings for B1 use and multi-storey car park, including access and landscaping.

Plots 1 To 21 Cambridge Science Park Cambridge Cambridgeshire

Ref. No: 17/1553/SCRE | Validated: Fri 01 Sep 2017 | Status: Awaiting decision

Request for EIA Screening Opinion in respect of the proposed redevelopment of the site comprising the erection of 183 dwellings together with ancillary floorspace for Community / retail use (A1, A2, A3, D1 - 72sq m), a basement car park (100 spaces), surface water pumping station, and associated open space and landscaping following demolition of all buildings at Mill Road Depot.

Cambridge City Council Mill Road Depot Mill Road Cambridge Cambridgeshire CB1 2AZ

Ref. No: 17/2057/SCRE | Validated: Mon 27 Nov 2017 | Status: Awaiting decision

Environmental Impact Assessment Screening for Lot S3 of Phase 1 of the North West Cambridge Development Construction of 184 residential units, access road, cycle parking, landscaping, utilities and associated ancillary structures

Lot S3 North West Development Site Madingley Road Cambridge Cambridgeshire

Ref. No: 17/1111/SCRE | Validated: Fri 16 Jun 2017 | Decision EIA Screening not required

This is part of the wider North West Cambridge site which was granted planning permission in February 2013 (11/1114/OUT and SS/1886/11). Subsequently superseded by the Section 73 consent (S/2036/13/VC and 13/1402/s73). The wider approved development comprises up to 3,000 dwellings, up to 2,000 student bed spaces; 100,000m² employment floorspace, of which up to 40,000m² commercial floorspace and at least 60,000m². academic floor space, up to 5,300m² gross retail floorspace; senior living, up to 6,500m²; community centre; indoor sports

provision; police; primary health care, primary school, nurseries, hotel, energy centre; and associated infrastructure including roads, pedestrian, cycle and vehicle routes, parking, drainage, open spaces and earthworks.

Request for EIA Screening Opinion in respect of the proposed development of 'ARM C', approx. 11,695m² (Class B1 Use) and associated parking, at Peterhouse Technology Park. Open for comment icon

ARM 100 Peterhouse Technology Park Fulbourn Road Cambridge Cambridgeshire CB1 9PT

Ref. No: 17/0868/SCRE | Validated: Fri 12 May 2017 | Decision: EIA Screening required

Request for EIA Screening Opinion in respect of proposed shared facilities hub for University of Cambridge, West Cambridge Site, Madingley Road.

West Cambridge Site Madingley Road Cambridge Cambridgeshire

Ref. No: 17/0735/SCRE | Validated: Mon 24 Apr 2017 | Status: Awaiting decision

#### **East Cambridgeshire District Council**

SCREENING OPINION - for the erection of 200 dwellings

Site Between Cherrytree Lane And Orchard Row Fordham Road Soham Cambridgeshire

Ref. No: 19/00067/SCREEN | Received: Thu 10 Jan 2019 | Validated: Thu 10 Jan 2019 | Status: Pending Consideration

SCREENING OPINION - Erection of 168 dwellings (8 self build plots) and associated access, Parking and Open space.

Land South Of Blackberry Lane Soham Cambridgeshire

Ref. No: 17/00926/SCREEN | Received: Tue 23 May 2017 | Validated: Tue 23 May 2017 | Status: Unknown

SCREENING OPINION - outline planning application for 150 new homes, a 75-bed care home and a retail unit along with public open space and associated infrastructure on approximately 9 hectares of the site.

Scotsdales Garden Centre 41 Market Street Fordham Ely Cambridgeshire CB7 5LH

Ref. No: 17/00572/SCREEN | Received: Thu 30 Mar 2017 | Validated: Thu 30 Mar 2017 | Status: Unknown

SCREENING OPINION Erection of 300 Dwellings and Associated Works

Site Northwest of Kingfisher Drive Soham Cambridgeshire

Ref. No: 16/00164/SCREEN | Received: Wed 03 Feb 2016 | Validated: Wed 03 Feb 2016 | Status: Unknown

SCREENING OPINION 126 Residential Dwellings, Open Space and Cemetery

Land West of The Cherry Tree Public House Cherrytree Lane Soham Cambridgeshire

Ref. No: 15/01569/SCREEN | Received: Thu 03 Dec 2015 | Validated: Thu 03 Dec 2015 | Status: Unknown

SCREENING OPINION 300 Dwellings

Site Northwest of Kingfisher Drive Soham Cambridgeshire

Ref. No: 15/01565/SCREEN | Received: Wed 25 Nov 2015 | Validated: Mon 21 Dec 2015 |

Status: Unknown

SCREENING OPINION Food Superstore and Petrol Filling Station. Six Retail Warehouse Units. A Pub Restaurant and Associated Landscaping and Highway Enhancements.

Downham Road Playing Fields Downham Road Ely Cambridgeshire

Ref. No: 14/00434/SCREEN | Received: Tue 15 Apr 2014 | Validated: Tue 15 Apr 2014 | Status:

Unknown

SCREENING OPINION Proposed Leisure Development

Land Adjacent to Ely Rugby Club Downham Road Ely Cambridgeshire

Ref. No: 14/00215/SCREEN | Received: Tue 25 Feb 2014 | Validated: Tue 25 Feb 2014 |

Status: Unknown

SCREENING OPINION Development of 100 Houses and Associated Landscaping

Land South 0f 18 Wilburton Road Haddenham Cambridgeshire

Ref. No: 14/00092/SCREEN | Received: Tue 28 Jan 2014 | Validated: Tue 28 Jan 2014 |

Status: Unknown

#### **Fenland District Council**

Screening Opinion: Construction Plant and Logistics site (workshop, office/welfare building, car park, trailer park and storage and drainage areas)

Lattersey Field Benwick Road Whittlesey Cambridgeshire

Ref. No: F/YR18/0201/SC | Received: Mon 26 Feb 2018 | Validated: Mon 26 Feb 2018 | Status:

Further information not required

Screening Opinion: Residential Development (up to 600 dwellings)

Land to the South Of Barkers Lane March Cambridgeshire

Ref. No: F/YR16/0345/SC | Received: Thu 12 May 2016 | Validated: Thu 12 May 2016 | Status: Further information not required

Screening Opinion: Residential development (139 dwellings max) with associated landscaping

The College of West Anglia Elm High Road Wisbech Cambridgeshire PE13 2SJ

Ref. No: F/YR16/0319/SC | Received: Mon 09 May 2016 | Validated: Mon 09 May 2016 | Status: Further information not required

Screening Opinion: Residential development (350 dwellings max) with associated landscaping, open space and infrastructure

Land East of Wenny Road Chatteris Cambridgeshire

Ref. No: F/YR16/0093/SC | Received: Wed 10 Feb 2016 | Validated: Wed 10 Feb 2016 | Status: Further information not required

Screening Opinion and Scoping Opinion: Residential and associated development (14.37 hectares)

Land East of Halfpenny Lane Wisbech Cambridgeshire

Ref. No: F/YR15/1125/SC | Received: Wed 23 Dec 2015 | Validated: Wed 23 Dec 2015 | Status: Further information required

Screening/Scoping Opinion: Erection of 169 dwellings with associated infrastructure and landscaping

Site of Former Eastfield Nursery Eastrea Road Whittlesey Cambridgeshire

Ref. No: F/YR15/0505/SC | Received: Wed 17 Jun 2015 | Validated: Wed 17 Jun 2015 | Status: Further information not required

#### **Huntingdonshire District Council**

SCREENING OPINION - Outline planning application for the demolition of two existing dwellings and erection of up to 185 dwellings with public open space, landscaping and sustainable drainage system (SuDS) and vehicular access point and separate pedestrian access from Peterborough Road and St Mary's Street. All matters reserved except for means of access

Land East Of 18 To 52 And Including 28 And 30 Peterborough Road Farcet

Ref. No: 18/70188/SCRE | Received: Wed 15 Aug 2018 | Validated: Wed 15 Aug 2018 | Status: Unknown

Screening Opinion: Up to 250 residential dwellings including 40% Affordable Housing

Land North of Mill Road Buckden

Ref. No: 18/70136/SCRE | Received: Tue 29 May 2018 | Validated: Tue 29 May 2018 | Status: Unknown

Screening Opinion: Outline planning (with all matters reserved except for means of site access) for the erection of up to 350 dwellings, provision of new internal access roads and footpaths, public open space and landscaping, surface water attenuation and associated infrastructure

Land East of Houghton Hill Farm Houghton Road St Ives

Ref. No: 18/70137/SCRE | Received: Tue 22 May 2018 | Validated: Wed 30 May 2018 | Status: Unknown

Screening Opinion: development of up to 140 residential units, open space, access and associated infrastructure.

Land North of The Memorial Hall School Lane Alconbury

Ref. No: 18/70074/SCRE | Received: Mon 26 Mar 2018 | Validated: Mon 26 Mar 2018 | Status: Unknown

Screening Opinion: Railway Track Between Woodwalton And Huntingdon Station Approach Huntingdon

Ref. No: 17/70105/SCRE | Received: Fri 19 May 2017 | Validated: Fri 19 May 2017 | Status: Unknown

Proposed Residential Development involving the Erection of 141 Dwellings, proposed access arrangements, and associated works at land to the north and south of Biggin Lane.

Land West of Park Road nd The Malting On Biggin Lane Ramsey a

Ref. No: 16/70147/SCRE | Received: Fri 09 Sep 2016 | Validated: Fri 09 Sep 2016 | Status: Unknown

Crematorium - SCREENING

Land North of Wyton Piggery Cottage Sawtry Way Wyton

Ref. No: 16/70145/SCRE | Received: Wed 31 Aug 2016 | Validated: Wed 31 Aug 2016 | Status: Unknown

#### **South Cambridgeshire District Council**

S/3825/18/E1 EIA screening opinion Plots 4,000 (formerly Zone X), 500 (formerly Zone W) and, 6200/6300 (formerly Part Zone Y), Cambridge Research Park, Beach Drive, Off Ely Road (A10), Landbeach, Cambridge, CB25 9TL

S/3078/18/E1 EIA Screening Opinion: Land at Site H 1/B, Babraham Road, Sawston, Cambridgeshire (160 residential units)

S/2652/18/E1 EIA Screening Opinion: Land north of Melbourn Science Park, East of The moor, Melbourn, Royston, Herts (11477 sqm GEA of office and research accommodation)

S/1026/18/E1 EIA Screening Opinion: Land To The East Of Ridgeway, Papworth Everard, Cambridgeshire (175 residential dwellings)

S/1097/18/E1 EIA Screening Opinion: for reserved matters application for 220 residential units Barrington Cement Plant, Haslingfield Road, Barrington, Cambridge, Cambridgeshire, CB22 7RQ

S/4177/17/E1 EIA Screening Opinion: Relocated Railway Station, Bannold Road, Waterbeach, Cambs

S/3156/17/E1 EIA Screening Opinion: Relocated Railway Station, Bannold Road, Waterbeach, Cambs

S/3051/17/E1 Screening Opinion: request Plots 1 to 21, Cambridge Science Park

S/1245/17/E1 Screening Opinion: Land at Chesterton Sidings, Cowley Road, Milton (Up to 1,000 residential units, up to 3,000m² of ancillary communal space, up to 1,500 m² of retail space, associated landscaping, public space, car and cycle parking, sustainable drainage and other infrastructure).

S/0626/17/E1 Screening Opinion: for land off Teversham Road, Fulbourn (110 new residential dwellings)

S/2828/16/E1 Screening Opinion: for land at Rampton Road, Cottenham (154 dwellings)

S/2228/16/E1 EIA Screening Opinion: for mixed use development (up to 150 dwellings) Eternit UK, Whaddon Road, Meldreth, Royston, Cambridgeshire, SG8 5RL

S/0113/16/E1 EIA Screening Opinion: for up to 200 dwellings, associated Land to west of Hall Drive, Hardwick, Cambridge.

S/2636/15/E1 EIA Screening Opinion: Land at The Ridgeway, Papworth Everard (215 dwellings)

S/1816/15/E1 Proposed residential development screening opinion Land to the south west of Rampton Road, Cottenham, Cambridgeshire (225 residential dwellings and 70 apartments with care)

S/2749/14/E1 Request for EIA Screening Opinion: in respect of proposed development on land east of New Road, Melbourn (199 dwellings with care home of up to 75 beds)

S/1642/14/E1 Request for Screening Opinion for Residential Development Land off Teversham Road, Fulbourn, Cambridge. 100 - 125 new residential dwellings)

S/0847/14/E1 Screening Opinion carried out by Cambridgeshire County Council for Northstowe Pr' off B1050 in the parish of Longstanton' (Primary school and pre-school)

#### **Peterborough City Council**

Planning application lists are online, but associated documents are not, so there is insufficient details to screen projects in or out. Various residential applications listed but number of units are not detailed, all applications currently screened out based on lack of available information.

# **Control Information**

Prepared by	Prepared for
Steer 28-32 Upper Ground London SE1 9PD +44 20 7910 5000 www.steergroup.com	Cambridgeshire and Peterborough Combined Authority Mayor's Office 72 Market Street Ely Cambridgeshire CB7 4LS
Steer project/proposal number	Client contract/project number
24150901	
Author/originator	Reviewer/approver
JD	SB
Other contributors	Distribution
US	Client: TB & EW
Version control/issue number	Date
1.0	06/06/2022



